Food Access for Communities with Potentially Affected Grocery Locations

The United States Department of Agriculture (USDA) defines communities with limited food access¹ as <u>low-income</u> census tracts in which a substantial number or proportion of the population has <u>low access</u> to supermarkets or large grocery stores.²

The USDA characterizes <u>low access</u> tracts as those in which at least 500 people and/or 33 percent of the tract population reside more than one mile from a supermarket or large grocery in urban areas, and more than 10 miles in rural areas.

As a way provide some level of analysis of this issue, the following pages:

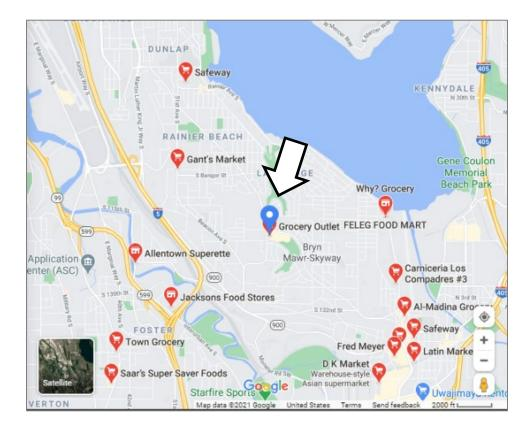
- Map grocery stores near those that would potentially be affected by the proposed ordinance (using Google Maps "search nearby" function for the term "grocery store");
- List the distance from the affected store to comparable grocery stores (those of a size/employment that they could potentially be affected by the proposed ordinance if located in unincorporated King County); and
- Show the USDA's Food Access Research Atlas³ food access indicators for that census tract 2010 and 2015.

¹ Communities with limited food access are colloquially referred to as "food deserts"

² USDA Economic Research Service, "Characteristics and Influential Factors of Food Deserts," Paula Dutko, Michele Ver Ploeg, Tracey Farrigan, August 2012

⁽https://www.ers.usda.gov/webdocs/publications/45014/30940 err140.pdf)

³ USDA, Economic Research Service, Food Access Research Atlas, https://www.ers.usda.gov/data-products/food-access-research-atlas/go-to-the-atlas/



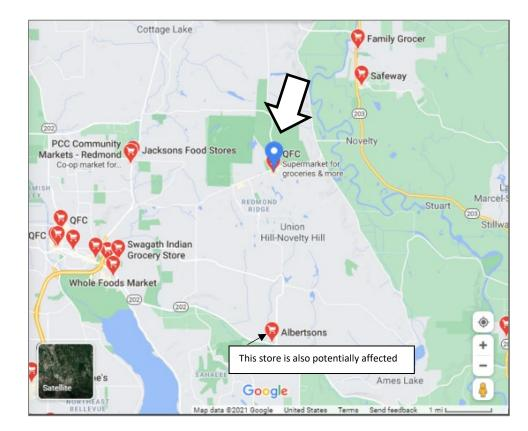
Grocery Outlet Skyway | 11656 68th Avenue S, Seattle (District 2)

Distance to comparable stores:

- Safeway (9262 Rainier Avenue South) located in incorporated Seattle (2.2 miles away)
- Safeway (200 South Third Street) located in incorporated Renton (2.3 miles away)
- Fred Meyer (365 Renton Center Way) located in incorporated Renton (2.4 miles away)
- Saar's Super Saver (3725 South 144th Street) located in incorporated Tukwila (4 miles away)

From USDA Food Access Research Atlas, is census tract defined as having low access to food?

2010: Yes 2015: No



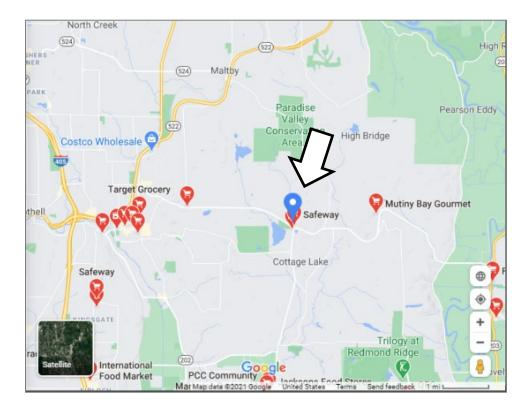
QFC Redmond Ridge | 23475 Novelty Hill Road, Redmond (District 3)

Distance to comparable stores:

- Safeway (14020 Main) located in incorporated Duvall (3.9 miles)
- PCC (11435 Avondale) located in incorporated Redmond (4.7 miles)
- Albertsons (3925 236th Ave NE) located in <u>unincorporated King County</u> (5.1 miles)
- Whole Foods Market (17991 Redmond Way) located in incorporated Redmond (5.6 miles)

From USDA Food Access Research Atlas, is census tract defined as having low access to food?

2010: Yes 2015: Yes



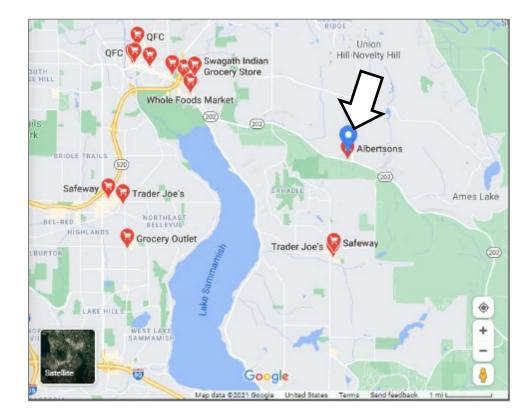
Safeway NE Woodinville | 19150 NE Woodinville-Duvall Road, Woodinville (District 3)

Distance to comparable stores:

- PCC (11435 Avondale) located in incorporated Redmond (4.0 miles)
- Target (13950 NE 178th) located in incorporated Woodinville (4.1 miles)
- Whole Foods Market (17991 Redmond Way) located in incorporated Redmond (5.6 miles)
- Safeway (1444 124th) located in incorporated Kirkland (6.6 miles)
- Safeway (14020 Main) located in incorporated Duvall (7.0 miles)

From USDA Food Access Research Atlas, is census tract defined as having low access to food?

2010: Yes 2015: Yes



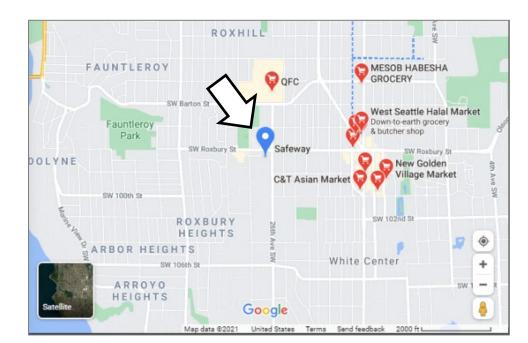
Albertsons Steilacoom | 3925 236th Avenue NE, Redmond (District 3)

Distance to comparable stores:

- Safeway (630 228th Avenue NE) located in incorporated Sammamish (3.7 miles)
- Trader Joe's (490 228th Ave NE) located in incorporated Sammamish (3.7 miles)
- Whole Foods Market (17991 Redmond Way) located in incorporated Redmond (4.4 miles)
- QFC (8867 161st) located in incorporated Redmond (6.0 miles)

From USDA Food Access Research Atlas, is census tract defined as having low access to food?

2010: Yes 2015: Yes



Safeway 28th Ave SW | 9620 28th Avenue SW, Seattle (District 8)

Distance to comparable stores:

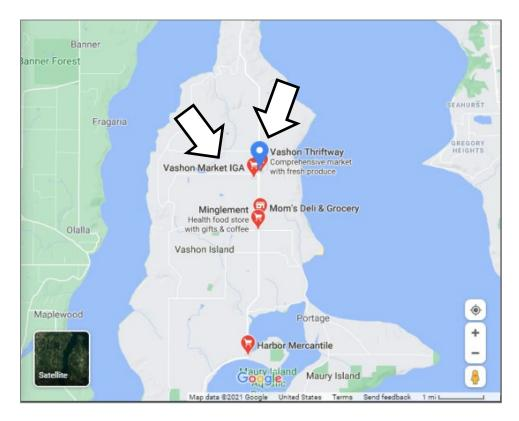
• QFC (2500 SW Barton) located in incorporated Seattle (0.4 miles)

From USDA Food Access Research Atlas, is census tract defined as having low access to food?

Thriftway Vashon | 9740 SW Bank Road, Vashon (District 8)

(May not meet employee threshold)

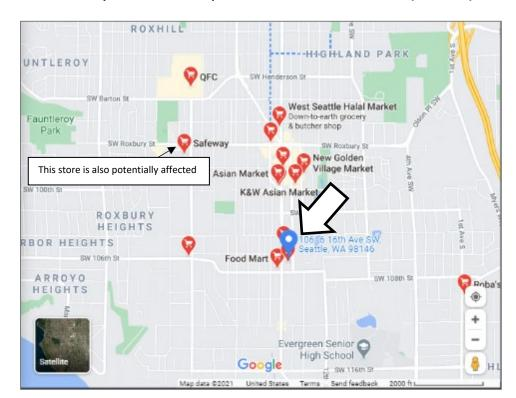
Vashon Market IGA | 17639 100th Avenue SW, Vashon (District 8)



Distance to comparable stores:

• The two stores are located 0.2 miles from each other.

From USDA Food Access Research Atlas, is census tract defined as having low access to food?

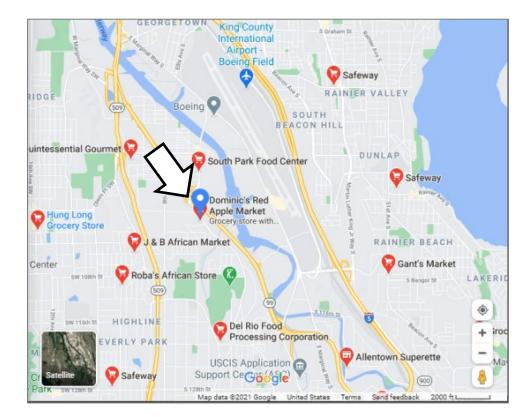


Saar's Super Saver Seattle | 10616 16th Avenue SW, Seattle (District 8)

Distance to comparable stores:

- Safeway (9620 28th Avenue SW) located in <u>unincorporated King County</u> (1.3 miles)
- QFC (2500 SW Barton) located in incorporated Seattle (1.5 miles)

From USDA Food Access Research Atlas, is census tract defined as having low access to food?

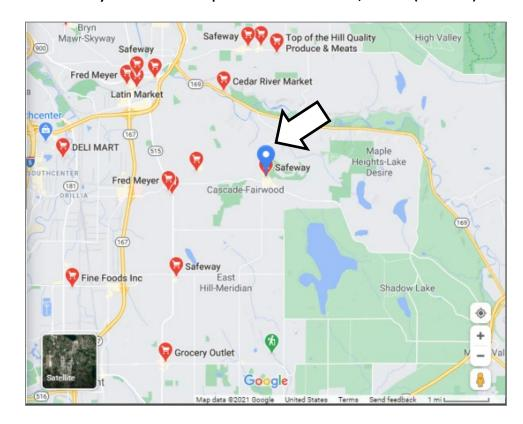


Red Apple Dominics | 9627 Des Moines Memorial Drive, Des Moines (District 8)

Distance to comparable stores:

- Safeway (12725 First Avenue S) located in incorporated Burien (2.9 miles away)
- Safeway (9620 28th Ave SW) located in unincorporated King County (3.8 miles away)
- QFC (2500 SW Barton) located in incorporated Seattle (4.0 miles away)
- Safeway (9262 Rainier Avenue South) located in incorporated Seattle (4.3 miles away)
- Safeway (138 SW 148th Street) located in incorporated Burien (4.3 miles away)
- Safeway (3900 South Othello) located in incorporated Seattle (4.4 miles away)

From USDA Food Access Research Atlas, is census tract defined as having low access to food?



Safeway 140th Avenue SE | 17230 140th Avenue SE, Renton (District 9)

Distance to comparable stores:

- Fred Meyer (17801 108th Avenue SE) located in incorporated Renton (2.5 miles)
- Safeway (200 South Third Street) located in incorporated Renton (2.5 miles)
- Safeway (20830 108th Avenue SE) located in incorporated Kent (4.3 miles)

From USDA Food Access Research Atlas, is census tract defined as having low access to food?