## KING COUNTY DEPARTMENT OF NATURAL RESOURCES AND PARKS WATER AND LAND RESOURCES DIVISION

**Report to the King County Hearing Examiner for Property Enrollment in the Public Benefit Rating System (PBRS)** 

April 23, 2020 – Public Hearing

#### APPLICANT: Carol Robin Lee-Smith

File No. E19CT021

#### A. GENERAL INFORMATION:

- 1. Owner: Carol Robin Lee-Smith 5724 290th Avenue SE Issaquah, WA 98027
- 2. Property location: same as above
- 3. Zoning: RA5
- 4. STR: SE-19-24-07
- 5. PBRS categories requested by applicant and suggested by staff:
  - NOTE: The property is currently enrolled in the Timberland program (File No. E97CT087). The landowner has applied to PBRS as she is not interested in harvesting timber for commercial purposes, which is a requirement for continued enrollment in Timberland. The new open space taxation agreement should supersede any existing agreement for this property's PBRS participation.

#### **Open space resources**

\*Buffer to public or current use classified land \*\*Forest stewardship land \*Significant wildlife or salmonid habitat Special animal site \*Surface water quality buffer \*Watershed protection area

#### **Bonus category**

\*Additional surface water quality buffer

NOTE: \*Staff recommends credit be awarded for these PBRS categories. \*\*Award of this category is also possible but will be dependent upon specific category requirements being met (see resource category discussion under Section E beginning on page 6).

6. Parcel:	192407-9089
Total acreage	8.74
Requested PBRS:	6.50
Home site/excluded area:	2.25
<b>Recommended PBRS:</b>	6.49

NOTE: The portion recommended for enrollment in PBRS is the entire property less the excluded areas as measured. The attached 2019 aerial photo outlines the parcel in yellow and the areas proposed to be excluded from PBRS in blue. In the event the Assessor's official parcel size is revised, PBRS acreage should be administratively adjusted to reflect that change.

## **B. FACTS:**

- 1. Zoning in the vicinity: Properties in the vicinity are zoned RA 2.5, RA5 and RA10.
- 2. Development of the subject property and resource characteristics of open space area: The property contains a residence, cottage, storage building, access driveway, septic system, wellhouse, landscaping, manmade pond, additional personal use areas and a portion of County maintained road easement. The open space portion of the property consists of a mix of coniferous and deciduous trees and mostly native shrubs and plants. Additionally, there is a portion of stream running west to east along the north property line.
- 3. Site use: The property is used as single-family residence.
- 4. Access: The property is accessed from 290th Avenue SE.
- 5. Appraised value for 2019 (based on Assessor's information dated 3/6/2020):

Parcel #192407-9089	<b>Land</b>	Improvements	<u>Total</u>
Appraised value	\$266,000.00*	\$623,000.00	\$889,000.00
Tax applied	\$3,154.43	\$7,384.65	\$10,539.08

NOTE: \*This value is presently impacted by the land's participation in the Timberland program (RCW 84.34), which is reflected in the land's current and lower taxable value of \$164,878 (tax applied \$1,954.63). Similar to the Timberland program, participation in PBRS reduces the **appraised land value** for the **portion** of the property enrolled resulting in a lower taxable value.

## C. REQUIREMENTS SPECIFIED BY KING COUNTY CODE (KCC):

#### KCC 20.36.010 Purpose and intent.

It is in the best interest of the county to maintain, preserve, conserve and otherwise continue in existence adequate open space lands for the production of food, fiber and forest crops, and to assure the use and enjoyment of natural resources and scenic beauty for the economic and social well-being of the county and its citizens.

It is the intent of this chapter to implement RCW Chapter 84.34, as amended, by establishing procedures, rules and fees for the consideration of applications for public benefit rating system assessed valuation on "open space land" and for current use assessment on "farm and agricultural land" and "timber land" as those lands are defined in RCW 84.34.020. The provisions of RCW chapter 84.34, and the regulations adopted thereunder shall govern the matters not expressly covered in this chapter.

#### KCC 20.36.100 Public benefit rating system for open space land – definitions and eligibility.

- A. To be eligible for open space classification under the public benefit rating system, property must contain one or more qualifying open space resources and have at least five points as determined under this section. The department will review each application and recommend award of credit for current use of property that is the subject of the application. In making such recommendation, the department will utilize the point system described in section B. and C. below.
- B. The following open space resources are each eligible for the points indicated:
  - 1. Public recreation area five points
  - 2. Aquifer protection area five points
  - 3. Buffer to public or current use classified land three points
  - 4. Equestrian-pedestrian-bicycle trail linkage thirty-five points
  - 5. Active trail linkage fifteen or twenty-five points
  - 6. Farm and agricultural conservation land five points
  - 7. Forest stewardship land five points
  - 8. Historic landmark or archaeological site: buffer to a designated site three points
  - 9. Historic landmark or archaeological site: designated site five points
  - 10. Historic landmark or archaeological site: eligible site three points
  - 11. Rural open space five points
  - 12. Rural stewardship land five points
  - 13. Scenic resource, viewpoint, or view corridor five points
  - 14. Significant plant or ecological site -five points
  - 15. Significant wildlife or salmonid habitat five points
  - 16. Special animal site three points
  - 17. Surface water quality buffer five points
  - 18. Urban open space five points
  - 19. Watershed protection area five points

- C. Property qualifying for an open space category in subsection B. of this section may receive credit for additional points as follows:
  - 1. Resource restoration five points
  - 2. Additional surface water quality buffer three or five points
  - 3. Contiguous parcels under separate ownership two points
  - 4. Conservation easement of historic easement fifteen points
  - 5. Public access points dependent on level of access
    - a. Unlimited public access five points
    - b. Limited public access sensitive areas five points
    - c. Environmental education access three points
    - d. Seasonal limited public access three points
    - e. None or members only zero points
  - 6. Easement and access thirty-five points

## D. 2016 COMPREHENSIVE PLAN POLICIES AND TEXT:

- **E-101** In addition to its regulatory authority, King County should use incentives to protect and restore the natural environment whenever practicable. Incentives shall be monitored and periodically reviewed to determine their effectiveness in terms of protecting natural resources.
- NOTE: Monitoring of participating lands is the responsibility of both department PBRS staff and the landowner. This issue is addressed in the Resource Information document (page 4) and detailed below in Recommendation #B11.
- **E-112a** The protection of lands where development would pose hazards to health, property, important ecological functions or environmental quality shall be achieved through acquisition, enhancement, incentive programs and appropriate regulations. The following critical areas are particularly susceptible and shall be protected in King County:
  - a. Floodways of 100-year floodplains;
  - b. Slopes with a grade of 40% or more or landslide hazards that cannot be mitigated;
  - c. Wetlands and their protective buffers;
  - d. Aquatic areas, including streams, lakes, marine shorelines and their protective buffers;
  - e. Channel migration hazard areas;
  - f. Critical Aquifer Recharge Areas;
  - g. Fish and Wildlife Habitat Conservation Areas; and
  - h. Volcanic hazard areas.
- **E-421** Terrestrial and aquatic habitats should be conserved and enhanced to protect and improve conditions for fish and wildlife.

- NOTE: PBRS is an incentive program provided to encourage voluntary protection of open space resources and maintain high quality resource lands.
- **E-429** King County should provide incentives for private landowners who are seeking to remove invasive plants and noxious weeds and replace them with native plants, such as providing technical assistance or access to appropriate native plants.
- NOTE: Participation in PBRS requires landowners address invasive plant and noxious weed control and removal within enrolled portions of a property. Replacement with native vegetation is also encouraged via the implementation of approved forest stewardship, rural stewardship or resource restoration plans.
- **E-443** King County should promote voluntary wildlife habitat enhancement projects by private individuals and businesses through educational, active stewardship, and incentive programs.
- **E-476** King County should identify upland areas of native vegetation that connect wetlands to upland habitats and that connect upland habitats to each other. The county should seek protection of these areas through acquisition, stewardship plans, and incentive programs such as the Public Benefit Rating System and the Transfer of Development Rights Program.
- **E-504** King County should protect native plant communities by encouraging management and control of nonnative invasive plants, including aquatic plants. Environmentally sound methods of vegetation control should be used to control noxious weeds.
- NOTE: Lands participating in PBRS provide valuable resource protection and promote the preservation or enhancement of native vegetation. Addressing nonnative vegetation (invasive plant species), through control and eradication is a PBRS requirement.
- **E-449** King County shall promote retention of forest cover and significant trees using a mix of regulations, incentives, and technical assistance.
- **R-605** Forestry and agriculture best management practices are encouraged because of their multiple benefits, including natural resource preservation and protection.
- NOTE: The implementation of an approved forest stewardship, farm management or rural stewardship plan benefits natural resources, such as wildlife habitat, stream buffers and groundwater protection, as well as fosters the preservation of sustainable resources.

## E. PBRS CATEGORIES REQUESTED and DEPARTMENT RECOMMENDATIONS:

## **Open space resources**

• Buffer to public or current use classified land

The property is abutting King County Parks land (Mitchell Hill Connector Forest) to the east and north. The enrolling open space area is providing a buffer of native vegetation of more than 50 feet to this adjacent land, which exceeds the category's requirement. Credit for this category is recommended.

• Forest stewardship land

The property contains more than six acres of contiguous forest and the owner plans to continue to improve upon the health and diversity of the forest as she's done since enrolled in the Timberland program. The owner does have a forest stewardship plan but it will need to updated. At this time, credit for this category cannot be recommended because the existing plan has not yet been updated. However, if an update to this plan is **approved by department forestry staff on or before December 31, 2020**, then credit for this category should be awarded administratively. Award of this category may allow forestry activities to occur in the participating open space area. It is the landowner's responsibility to apply for and receive the necessary approvals from the applicable state and local governmental agencies for forestry activities that require a permit or approval, such as clearing and grading.

• Significant wildlife or salmonid habitat

The property contains habitat for numerous wildlife species, including foraging and nesting habitat for the pileated woodpecker, which is listed as a candidate species of concern by the Washington Department of Fish and Wildlife. Upon conducting a site visit, program staff observed evidence of pileated woodpecker activity and determined areas of the forest on the property is of sufficient age and diversity to support the species regular use of the property. Award of this category is consistent with habitat as defined by KCC 20.36.100, section B.15.a (1). Credit for this category is recommended.

• Special animal site

Award of credit for this category requires the property to include or be adjacent to a portion of the county's designated wildlife habitat network, or be identified as a biodiversity area and corridor (formerly known as an urban natural areas) by the State's priority habitat and species project. Neither County or State habitat coverages are identified to be on or near the property. Credit for this category cannot be recommended.

• <u>Surface water quality buffer</u>

There is a portion of seasonal stream flowing out of a seep/slope within the northwest corner of the property which then runs west to east along the north property line before likely connecting to a Type F stream just east of the property. As required by county code (KCC 21A24.358.C), the buffer width required for Type F waters is 165 feet. In order to be eligible for this category, the participating land must provide a buffer greater than 1.5 times that required, or 247.50 feet in this case. The owner is providing a buffer of native vegetation to the south of this stream that averages 375 feet in width, which is more than two times the buffer required. Credit for this category is recommended.

## • <u>Watershed protection area</u>

The enrolling open space contains 6.49 acres of native forest cover which is more than 65% of the total property acreage and is more forest cover than required by county regulation for this property. Credit for this category is recommended.

## **Bonus category**

• Additional surface water quality buffer

Although credit for this category was not requested, there is a portion of seasonal stream flowing out of a seep/slope within the northwest corner of the property which then runs west to east along the north property line before likely connecting top a Type F stream just east of the property. As required by county code (KCC 21A24.358.C), the buffer width required for Type F waters is 165 feet. In order to be eligible for this category, the participating land must provide a buffer greater than two times that required (or 330 feet) for three points to be awarded or provide a buffer greater than three times that required (or 495 feet) for five points to be awarded. The owner is providing a buffer of native vegetation to the south of this stream that averages 375 feet in width, which is more than two times the buffer required. Credit for this category is therefore recommended at the three point award level.

NOTE: It is important to note that enrollment in the PBRS program requires the control and removal of invasive plant species. This issue is addressed in the Resource Information document (page 3) and below in Recommendation #B7.

## CONCLUSIONS AND RECOMMENDATIONS

## A. CONCLUSIONS:

- 1. Approval of the subject request would be consistent with the specific purpose and intent of KCC 20.36.010.
- 2. Approval of the subject request would be consistent with policy E-101 of the King County Comprehensive Plan.
- 3. Of the points recommended, the subject request meets the mandatory criteria of KCC 20.36.100 as indicated:

Open space resources	
Buffer to public or current use classified land	3
Forest stewardship land	*
Significant wildlife or salmonid habitat	5
Special animal site	0
Surface water quality buffer	5
Watershed protection area	5

## **Bonus category**

Additional surface water quality buffer

3

## TOTAL 21 points

NOTE: \*If credit is awarded for this category, the point total would increase to 26 and the reduction in land assessed value for the portion enrolled would remain at 80%. An approved forest stewardship plan provides flexibility to allow forestry activities to occur in the participating open space area.

## PUBLIC BENEFIT RATING

For the purpose of taxation, 21 points result in 20% of appraised value and an 80% reduction in taxable value for the portion of land enrolled.

## **B. RECOMMENDATION:**

APPROVE the request for current use taxation "Open space" classification with a Public Benefit Rating of 21 points, subject to the following requirements:

## **Requirements for Property Enrolled in the Public Benefit Rating System Current Use Taxation Program**

- 1. Compliance with these requirements is necessary to continue to receive the tax benefits from the King County Public Benefit Rating System (PBRS) current use taxation program for the property enrolled in the program (Property). Failure to abide by these requirements can result in removal of current use designation and subject the property owner (Owner) to the penalty, tax, and interest provisions of RCW 84.34 and assessment at true and fair value. The King County Department of Assessments (DoA) and the Water and Land Resources Division, Director's Office, Agriculture, Forestry and Incentives Unit (AFI) or its successor may re-evaluate the Property to determine whether removal of the open space designation is appropriate. Removal shall follow the process in RCW 84.34.108.
- 2. Revisions to these requirements may only occur upon mutual written approval of the Owner and granting authority. These conditions shall apply so long as the Property retains its open space designation. If a conservation easement acceptable to and approved by King County is granted by the Owner or the Owner's successors in interest to the Department of Natural Resources and Parks, King County or a grantee approved by King County, these requirements may be superseded by the terms of such easement, upon written approval by King County.
- 3. The open space classification for this Property will continue so long as it meets the open space purposes for which it was initially approved. Classification as open space will be removed upon a determination by King County that the Property no longer meets the open space purposes for which it was initially approved. A change in circumstances

which diminishes the extent of public benefit from that approved by the King County Council in the open space taxation agreement will be cause for removal of the current use assessment classification. It is the Owner's responsibility to notify the DoA and the AFI Unit or its successor of a change in circumstance with regard to the Property.

- 4. When a portion of the open space Property is withdrawn or removed from the program, the AFI Unit or its successor and the DoA shall re-evaluate the remaining Property to determine whether it may continue to qualify under the program. If the remaining portion meets the criteria for priority resources, it may continue under current use taxation.
- 5. Except as provided for in sections 6, 7 and 10 and below, no alteration of the open space land or resources shall occur without prior approval by the AFI Unit or its successor. Any unapproved alteration may constitute a departure from an approved open space use and be deemed a change of use, and subject the Property to the additional tax, interest, and penalty provisions of RCW 84.34.080. "Alteration" means any human-induced action that adversely impacts the existing condition of the open space Property or resources including but not limited to the following: (Walking, horseback riding, passive recreation or actions taken in conjunction with a resource restoration plan, or other similar approved activities are permitted.)
  - a. erecting structures;
  - b. grading;
  - c. filling;
  - d. dredging;
  - e. channelizing;
  - f. modifying land or hydrology for surface water management purposes;
  - g. cutting, pruning, limbing or topping, clearing, planting, introducing, relocating or removing vegetation, however, selective cutting may be permitted for firewood;
  - h. applying herbicides or pesticides or any hazardous or toxic substance;
  - i. discharging pollutants excepting stormwater;
  - j. paving, construction, application of gravel;
  - k. storing of equipment, household supplies, play equipment, or compost;
  - 1. engaging in any other activity that adversely impacts the existing vegetation, hydrology, wildlife, wildlife habitat, or other open space resources.
- 6. Notwithstanding the provisions of Section 5 trees posing a hazard to structures or major roads may be removed. Any trees removed must be replaced.
- 7. If an area of the Property becomes or has become infested with noxious weeds, the Owner may be required to submit a control and enhancement plan to the AFI Unit or its successor in order to remove such weeds. If an area of the Property becomes or has become invaded by non-native species, the Owner may be required to submit, or may voluntarily submit, an enhancement plan to the AFI Unit or its successor, in order to replace such species with native species or other appropriate vegetation.

- 8. There shall be no motorized vehicle driving or parking allowed on the open space. Property, except for the purpose of forestry and in areas of the Property being used as forest stewardship land.
- 9. Grazing of livestock is prohibited on the open space Property.
- 10. For land designated as forest stewardship land, activities that are consistent with forestry uses and that are consistent with an approved Forest Stewardship Plan for the Property shall be permitted as long as those activities do not cause a significant adverse impact to the resource values of other awarded categories.
- 11. An owner of property receiving credit for farm and agricultural conservation land, forest stewardship land, or rural stewardship land, all of which require a stewardship or management plan, must annually provide a monitoring report that describes progress of implementing the plan. The owner must submit this report, which must include a brief description of activities taken to implement the plan and photographs from established points on the property, to the department by email or by other mutually agreed upon method. An environmental consultant need not prepare this report.
- 12. Enrollment in PBRS does not exempt the Owner from obtaining any required permit or approval for activity or use on the Property.

**TRANSMITTED** to the parties listed hereafter:

Office of the King County Hearing Examiner Carol Robin Lee-Smith, applicant Debra Clark, King County Department of Assessments Wendy Sammarco, King County Forester



# 2019 Aerial Photo



#### Water and Land Resources Division

Department of Natural Resources and Parks King Street Center 201 South Jackson Street, Suite 600 Seattle, WA 98104-3855 **206-477-4800** Fax 206-296-0192 TTY Relay: 711

February 13, 2020

King County Councilmembers Room 120 C O U R T H O U S E

ATTN .: Melani Pedroza, Clerk of the Council

## RE: Hearing Examiner Legal Notice for Public Hearing Scheduled March 26, 2020

Dear Councilmembers:

Attached are the legal notice and proposed ordinances for the above noted public hearing. Please provide ten (10) days notice as required by King County Code (K.C.C. 20.36.060).

- (4G)

- (5)

- (5)

- (4L)

Sincerely,

DAND

Bill Bernstein, Project Program Manager PBRS and Timber Land Programs

## **PUBLICATIONS TO BE NOTIFIED:**

E19CT021 - (4G)	E19CT030
E19CT023 - (5)	E19CT031
E19CT027 - (4M)	E19CT033
E19CT028 - (4G)	E19CT038

## **DATES OF PUBLICATIONS:**

(4G) Issaquah/Sammamish Reporter - 03/13/20
(4L) Renton Reporter - 03/13/20
(4M) Snoqualmie Valley Record - 03/13/20
(5) Vashon Maury Island Beachcomber - 03/12/20

Attachments

**NOTICE IS HEREBY GIVEN** that the Hearing Examiner for the King County Council will meet in the Fred Room on the 12th floor of the King County Courthouse, 516 Third Avenue, Seattle, Washington, on Thursday, March 26, 2020, at the time listed, or as soon thereafter as possible, to consider applications for classification and real property assessment under Current Use Assessment Statute RCW 84.34, all listed hereafter;

## **1:30 p.m.** or as soon thereafter as possible.

**E19CT021** – Carol Robin Lee-Smith for property located at 5724 290th Avenue SE, Issaquah, WA 98027; STR: SE-19-24-07; SIZE: 8.74 acres; REQUEST: Public Benefit Rating System; Tax #192407-9089.

**E19CT023** – Len Barson and Margaret Wetherald for property north and abutting 8808 SW 148th Place, Vashon, WA 98070; STR: NE-02-23-03; SIZE: 0.87 acres; REQUEST: Public Benefit Rating System; Tax #278160-0060.

**E19CT027** – Jonathan and Jennifer Wiseman for property located at 7329 410th Avenue SE, Snoqualmie, WA 98065; STR: SW-28-24-08; SIZE: 5.00 acres; REQUEST: Public Benefit Rating System; Tax #282408-9060.

**E19CT028** – Peter Peterson for property located at 27022 SE 150th Street, Issaquah, WA 98027; STR: NE-24-23-06; SIZE: 11.19 acres; REQUEST: Public Benefit Rating System; Tax #864600-0030 and #864600-0130.

**E19CT030** – Henry and Susan Greenwald for property located at 299xx SE 64th Street, Preston, WA 98050; STR: SE-20-24-07; SIZE: 20.00 acres; REQUEST: Public Benefit Rating System; Tax #202407-9065.

**E19CT031** – Siobhan McComb and Jason Dodson for property located at 6109 SW Point Robinson Road, Vashon, WA 98070; STR: SW-15-22-03; SIZE: 10.56 acres; REQUEST: Public Benefit Rating System; Tax #152203-9027.

**E19CT033** – Cortney Foster for property located at 13221 SW 196th Street, Vashon, WA 98070; STR: NE-02-22-02; SIZE: 9.15 acres; REQUEST: Public Benefit Rating System; Tax #022202-9028, #022202-9046, #022202-9037, #022202-9080, and #022202-9060.

**E19CT038** – Thanhquyen Nguyen for property located at 20315 SE 192nd Street, Renton, WA 98058; STR: NW-05-22-06; SIZE: 9.76 acres; REQUEST: Public Benefit Rating System; Tax #052206-9005.

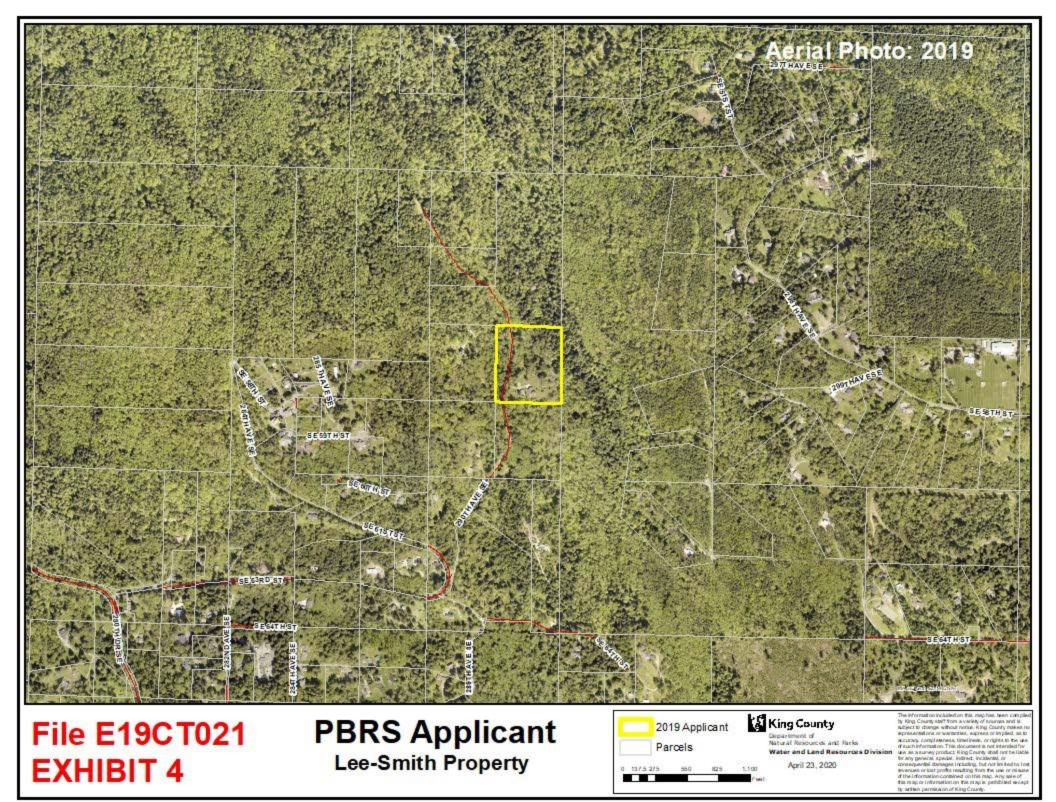
Details are available from the King County Department of Natural Resources and Parks, Rural and Regional Services Section, 201 South Jackson Street, Suite 600, Seattle, WA 98104; Phone (206) 477-4643.


Dated at Seattle, Washington, This 12th Day of March 2020.

Melani Pedroza Clerk of the Council Metropolitan King County Council King County, Washington ..title

AN ORDINANCE approving an application for current use assessment for either public benefit rating system or timber land, or both, submitted by Carol Robin Lee-Smith for property located at 5724 290th Avenue SE, Issaquah, WA 98027, designated department of natural resources and parks, water and land resources division file no. E19CT021.

..body





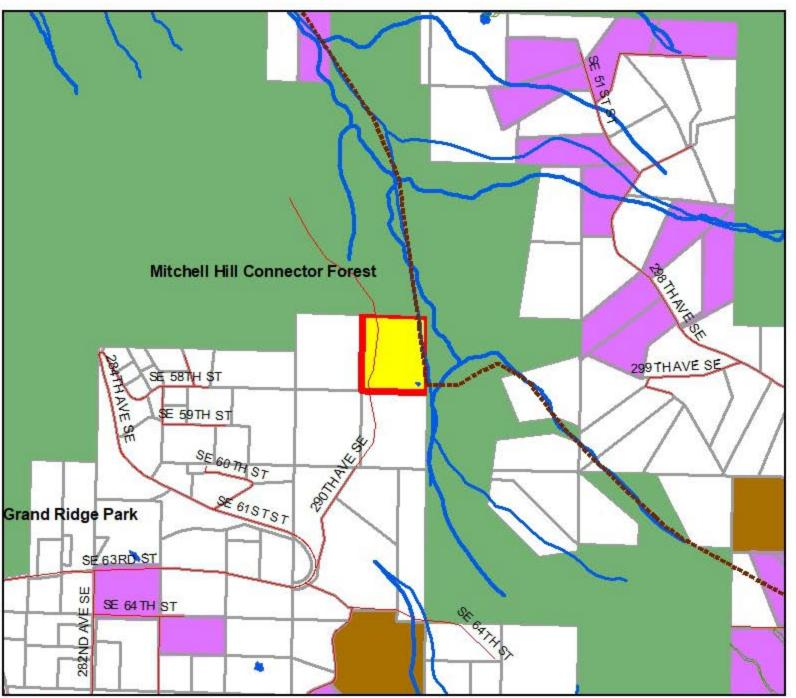
The information included on this map has been compiled by King County staff from a variety of sources and is subject to change without notice. King County makes no representations or warrantiles, express or implied, as to accuracy, completeness, finiteliness, or rights to the use of such information. This document is not inherheded for use as a survey product. King County shall not be liable for any general, special, indirect, incidental, or consequential damages including, but not limited to, lost revenues or lost profils resulting from the use or misuse of the information contained on this map is prohibited except by written permission of King County.

Example 2 County Department of Natural Resources and Parks Water and Land Resources Division

File E19CT021

April 23, 2020

EXHIBIT 4



PBRS Applicant Lee-Smith Property