

## Metropolitan King County Council Committee of the Whole

## STAFF REPORT

Agenda I tem No.: 4 Date: 13 May 2009

Proposed Ordinance No.: 2009-0245 Prepared by: Rebecha Cusack

Nick Wagner

## INTRODUCTION

Proposed Ordinance 2009-0245 (Attachment 1, pp. 7-10 of these materials) would place on the November 2009 general election ballot a charter amendment (the "Open Space Amendment" or "OSA") recommended by the 2007-2008 King County Charter Review Commission ("CRC"). Attachment 2 (p. 11 of these materials) is a diagram of the provisions of the OSA. If placed on the ballot and approved by the voters, the OSA would provide an additional tier of protection for about 150,000 acres of "high conservation value" properties either owned by the county or in which the county holds a conservation easement.

Councilmembers were given a high-level briefing on the OSA at the April 8 meeting of this committee. In subsequent meetings, Executive staff have been briefing councilmembers on the 94 individual properties that the Executive is proposing for protection under the OSA.

## **BRIEFING ON SPECIFIC PROPERTIES**

This week and next, Executive staff will continue to brief the committee on the remaining individual properties. These briefings are intended to:

- Familiarize the committee with the physical characteristics and current use of each property and the extent to which it is currently protected against development;
- Allow councilmembers to ask questions of Executive staff about each property.

The 30 properties that will be described and discussed at the May 13 COW briefing are:

- 1. Marjorie R. Stanley Natural Area (District 8)
- 2. Maury Island Marine Park (District 8)
- 3. May Valley 164th Natural Area (District 9)
- 4. Middle Bear Creek Natural Area (District 3)
- 5. Middle Evans Creek Natural Area (District 3)
- 6. Middle Fork Snoqualmie Natural Area (District 3)
- 7. Middle Issaguah Creek Natural Area (District 9)

- 8. Mitchell Hill Connector Forest (District 3)
- 9. Moss Lake Natural Area (District 3)
- 10. Mouth Of Taylor Reach Natural Area (District 9)
- 11. Neely Bridge Natural Area (District 7)
- 12. Neill Point Natural Area (District 8)
- 13. Nowak Natural Area (Districts 3 & 9)
- 14. Paradise Lake Natural Area (District 3)
- 15. Paradise Valley Natural Area (District 8)
- 16. Patterson Creek Natural Area (District 3)
- 17. Peterson Lake Natural Area (District 9)
- 18. Piner Point Natural Area (District 8)
- 19. Pinnacle Peak Park (District 9)
- 20. Point Heyer Natural Area (District 8)
- 21. Porter Levee Natural Area (District 7)
- 22. Raab's Lagoon Natural Area (District 8)
- 23. Raging River Natural Area (District 3)
- 24. Ravenhill Open Space (District 3)
- 25. Ravensdale Retreat Natural Area (District 9)
- 26. Ricardi Reach Natural Area (District 9)
- 27. Ring Hill Forest (District 3)
- 28. Rock Creek Natural Area (District 9)
- 29. Shadow Lake Natural Area (District 9)
- 30. Shinglemill Creek Natural Area (District 8)

A complete list of the 94 properties in alphabetical order is included in Attachment 3 to this staff report (pp. 13-14).

Also included in Attachment 3 are (a) an alphabetical list of properties that have been excluded from the list of properties that are proposed for protection under the OSA, together with the reason for each property's exclusion (pp. 15-18) and (b) alphabetical lists of the included and excluded properties, grouped by Council district (pp. 19-24).

## **COUNCIL OPTIONS**

The original list of options available to the Council<sup>1</sup> has been expanded to include the four options listed below. Possible arguments for and against each option are also listed, in no particular order. The arguments listed do not necessarily represent the views of actual supporters or opponents of each option. A table comparing the options is Attachment 4 to this staff report (p. 25 of these materials).

\_

<sup>&</sup>lt;sup>1</sup> See Council staff report dated 8 April 2009.

## Option 1: CRC-proposed charter amendment

Place on the November 2009 ballot the CRC-proposed charter amendment (Proposed Ordinance 2009-0245), which would create both a special protected status for high conservation value properties and an initial list of those properties. The list would be added as a new Appendix A to the Charter (*see* Attachment 5, pp. 27-57 of these materials). Properties could be added to the list or removed from it only by charter amendment.

## Pro:

- The OSA would promote conservation by creating both a
  protected status for certain high conservation value properties and
  a substantial procedural obstacle to removing properties from
  protected status.
- Conservation of natural resources is a basic value that is appropriate for inclusion in the county Charter and for a popular vote on whether particular properties should be protected.
- Any measure short of a charter amendment would be insufficient to resist temporary changes in the political climate.
- A benefit of requiring action by charter amendment is that the support of a majority of both the Council and the voters is required, which has the effect of focusing attention on the importance of the issue to be decided, while preserving the principle of majority rule.
- The OSA includes exceptions that retain necessary flexibility for meeting compelling countervailing needs.
- In deciding whether to approve the list of properties to be protected, voters would rely in part, as they often do, on the views expressed by political leaders and advocacy groups with whom the voters agree or disagree; voters would not need to become familiar with the details of every property.

## Con:

- In a minority report, three CRC members opposed what they characterized as the OSA's "use [of] the King County Charter as the vehicle for regulating the use of specific parcels of real estate." They called this "a dangerous step that undermines the proper role of the charter" and suggested that it "opens the door for charter amendments based on agendas or the politics of the day, rather than defining the structure of county government."
- There are effective alternative means of protecting high conservation value properties—e.g., a charter amendment requiring a supermajority of councilmembers to create or modify a list of protected properties, as described in Option 2 below.
- Our government—at the national, state, and local levels—is based on the principle of representation. The people govern indirectly by electing legislators and executives to represent them. The people

give their elected representatives the time and resources necessary to research and decide specific factual issues, such as whether to limit the development of particular properties. The people hold their representatives accountable for those decisions at the next election.

- The CRC-proposed OSA would require voters to make an all-ornothing choice between protecting all of the properties listed in
  proposed Appendix A or none of them. The outcome of such a
  vote might turn on the merits of including or excluding a particular
  property on which attention had become focused.
- Voters will not have the time or inclination to inform themselves about each of the 94 properties in order to decide whether they should be protected. Consequently, the outcome of such a vote might be unduly influenced by whether a particular point of view was well-funded.
- The addition of a 31-page appendix would almost double the length of the Charter, though the CRC-proposed charter amendment would provide for the appendix to be excluded from the version of the charter that is published with the King County Code (*see* p. 8, lines 23-24 of these materials).

## Option 2: Charter amendment with companion ordinance adopting initial list of protected properties

- a. Place on the ballot a charter amendment that, as in Option 1, would create a special protected status for high conservation value properties, but that would require an ordinance adopted by a Council supermajority (e.g., 7 members)—not a charter amendment—to place a property in protected status or to remove it from that status; and
- b. Concurrently adopt, by Council supermajority, an ordinance creating an initial list of protected properties, contingent on voter approval of the charter amendment. The list of protected properties would *not* become part of the charter.

Pro:

- This option would keep the scope of the Charter limited to defining the structure and basic principles of county government.
- The Council has the time and resources to examine and assess the suitability of each property that is being proposed for extra protection, rather than having to provide that protection to a large group of properties—or to none of them.
- This option would enable a Council supermajority to allow the exchange of a protected high conservation value property for an unprotected property of even higher conservation value, which would not be permitted by Option 1.
- Voters having views about whether particular properties should be protected could communicate those views to councilmembers,

rather than being limited to a single vote for or against the entire group of properties.

Con:

- Preservation of high conservation value properties is a basic value held by many King County residents and therefore should be protected in the Charter.
- Complex issues appear on the ballot with some regularity, since
  even a choice between two candidates can involve complex issues.
  The decision that the OSA would call upon voters to make is not
  qualitatively different in that regard.
- Supermajority requirements seem undemocratic in allowing a minority to block action supported by the majority.

## Option 3: Ordinance without charter amendment

Adopt an ordinance (not a charter amendment) creating a special protected status for high conservation value properties and adopting an initial list of protected properties, which could be modified by subsequent ordinance, with no supermajority requirement.

Pro:

- Protection of specific properties is not a proper use of the Charter, which should be limited to defining the structure and basic values underlying county government.
- This option would not require an all-or-nothing choice between protecting all of the properties listed in proposed Appendix A or none of them, nor would it permit a Council minority to block changes in the list of protected properties.

Con:

• The value of this approach would be largely symbolic, in that, practically speaking, it would not provide additional protection for high conservation value properties, since the conveyance of an interest in real property would require an ordinance in any event.

## Option 4: No action

Take no action at this time.

Pro:

- All the properties that would be protected by the OSA are already protected to some extent by existing restrictions.
- The county's existing tools for protection of high conservation value properties have produced good results so far.
- The desire of OSA proponents to guard against the possibility of "different political climates" in the future could be viewed as a desire to enforce views that may no longer be held by a majority, which seems undemocratic.

## Con:

- Protection of the environment is like protection of free speech, in that a majority of citizens is sometimes opposed to its application in a particular situation, which is why it is essential for environmental protection to be enshrined, like free speech, in the county's Charter, where it cannot be overruled by ordinance alone.
- *See also* the arguments in support of Options 1-3 above.

## **NEXT STEPS IN COW**

- May 20: Executive staff's final briefing on individual properties;
- May 27: Proposed Ordinance 2009-0245: discussion only;
- June 24: Proposed Ordinance 2009-0245: discussion and possible action.

## **INVITEES**

- 1. Charter Review Commission members
- 2. Rod Brandon, Director of Environmental Sustainability, Executive Office
- 3. Bob Burns, Deputy Director, Department of Natural Resources and Parks (DNRP)
- 4. Ingrid Lundin, Project Program Manager, DNRP

ATTA	CHMENTS	Page
1.	Proposed Ordinance 2009-0245 (without attachment)	7
2.	Diagram of OSA	11
	List of included and excluded properties	
	Table comparing OSA options	
	Proposed Charter Appendix A	
	(Attachment A to Proposed Ordinance 2009-0245)	27



## KING COUNTY

1200 King County Courthouse 516 Third Avenue Seattle, WA 98104

## **Signature Report**

**April 27, 2009** 

## **Ordinance**

**Proposed No.** 2009-0245.1 **Sponsors** Ferguson

1	AN ORDINANCE proposing an amendment to Section 880
2	of the King County Charter, addition of a new Section 897 to
3	the King County Charter and addition of a new Charter
4	Appendix A to the King County Charter, to restrict the
5	county from conveying or converting uses of specified
6	county-owned, high conservation value properties except
7	by an amendment of the charter; and submitting the same to
8	the voters of the county for their ratification or rejection at
9	the November 2009 general election.
10	
11	BE IT ORDAINED BY THE COUNCIL OF KING COUNTY:
12	SECTION 1. There shall be submitted to the voters of King County for their
13	approval and ratification or rejection, at the next general election to be held in this county
14	occurring more than forty-five days after the enactment of this ordinance, an amendment
15	to Section 880 of the King County Charter, addition of a new Section 897 to the King
16	County Charter and addition of a new Charter Appendix A to the King County Charter:
17	Section 880 Compilation and Codification of Ordinances.

Within two years after the effective date of this charter and as often thereafter as it deems necessary, the county council shall provide for a compilation and codification of all county ordinances and regulations which have the force of law and are permanent or general in nature. Each codification shall be presented to the county council and, when adopted by ordinance, shall be known as the "King County Code." It shall be published together with this charter, excluding the list of inventoried high conservation value properties maintained under Section 897 of this charter, a detailed index and appropriate notes, citations and annotations. The county council shall also provide for an annual supplement.

## Section 897. High Conservation Value Properties.

The county shall preserve the high conservation value county real properties listed on the inventory set forth as Appendix A to this charter. The inventory includes only properties in which the county has a real property interest. Appendix A shall be retained by the clerk of the council and available for public inspection and copying. Appendix A may be revised only by an amendment to this charter. No inventoried county property interest shall ever be conveyed, relinquished or converted to a different use than was authorized at the time of acquisition, as evidenced by deed, easement, covenant, contract or funding source requirements, except that this section shall not prevent: the conveyance of an inventoried property interest to another government, the conveyance of an inventoried property interest under the lawful threat or exercise of eminent domain; the grant of an easement, license, franchise or use agreement for utilities or other activities compatible with use restrictions in place at the time of acquisition; or the use of an inventoried property interest for habitat restoration, flood control, low-impact public amenities or regionally

## Ordinance

significant public facilities developed for purposes related to the conservation values of the
property, road or utility projects or emergency projects necessary to protect public health,
welfare or safety. This section shall not affect any contractual obligations entered into as
part of the county's acquisition of an inventoried property interest.
Charter Appendix A. Charter Appendix A, as set forth in Attachment A to this
Ordinance, is hereby adopted.
SECTION 2. The clerk of the council shall certify the proposition to the manager
of the elections division, in substantially the following form, with such additions,
deletions or modifications as may be required by the prosecuting attorney:
Shall the King County Charter be amended to amend Section 880 and to
add new Section 897 and new Charter Appendix A, which restrict the
county from conveying or converting uses of specified county-owned,

## Ordinance

high conservation value pr	roperties except upon enactment of a charter
amendment?	
	KING COUNTY COUNCIL
	KING COUNTY, WASHINGTON
ATTEST:	
	<del>_</del>
APPROVED this day of	,
<b>Attachments</b> A. Charter Append:	lix A: Inventory of High Conservation Value Properties

## **Diagram of the CRC-proposed Open Space Amendment**

- A. "The county shall preserve the high conservation value county real properties listed on the inventory set forth as Appendix A to this charter."
- B. "The inventory includes only properties in which the county has a real property interest."
- C. "Appendix A shall be retained by the clerk of the council and available for public inspection and copying."
- D. "Appendix A may be revised only by an amendment to this charter."
- E. "No inventoried county property interest shall ever be"
  - 1. "conveyed,"
  - 2. "relinquished or"
  - 3. "converted to a different use than was authorized at the time of acquisition, as evidenced by deed, easement, covenant, contract or funding source requirements,"
- F. "except that this section shall not prevent:"
  - 1. "the conveyance of an inventoried property interest to another government,"
  - 2. "the conveyance of an inventoried property interest under the lawful threat or exercise of eminent domain;"
  - 3. "the grant of an easement, license, franchise or use agreement for utilities or other activities compatible with use restrictions in place at the time of acquisition; or"
  - 4. "the use of an inventoried property interest for"
    - a. "habitat restoration,"
    - b. "flood control,"
    - c. "low-impact public amenities or regionally significant public facilities developed for purposes related to the conservation values of the property,"
    - d. "road or utility projects or"
    - e. "emergency projects necessary to protect public health, welfare or safety."
- G. "This section shall not affect any contractual obligations entered into as part of the county's acquisition of an inventoried property interest."
- H. "Charter Appendix A, as set forth in Attachment A to this Ordinance, is hereby adopted."

Summary List of High Conservation Value Properties - <u>sorted alphabetically</u> Charter Open Space Amendment

(The inventory was created from King County DNRP Parks & TDR property inventory as of 12/31/2008)

Site Name	Land Category	Council District	Acres (Fee)	Acres (Easement)
Ames Lake Forest	Resource	ю	0	425
Auburn Narrows Natural Area - portion	Ecological		9 9	Ç
Bass Lake Complex Natural Area	Ecological	. 6	<u>7</u>	0
Belmondo Reach Natural Area	Ecological	6	13	0
Big Spring/Newaukum Creek Natural Area - por		6	0	17
Black Diamond Natural Area - portion		7 & 9	427	0
BN Peninsula Natural Area	Ecological	6	27	0
Boxley Creek Site	Multi-Use	3	147	0
Carey Creek Natural Area	Ecological	6	0	10
Carnation Marsh Natural Area	Ecological	ю	89	12
Cavanaugh Pond Natural Area	Ecological	6	27	0
Cedar Downs Site	Multi-Use	6	78	0
Cedar Grove Natural Area	Ecological	6	75	0
Cedar Grove Road Natural Area	Ecological	6	cc	0
Cemetery Reach Natural Area	Ecological	6	46	0
Chinook Bend Natural Area	Ecological	8	71	0
Christiansen Pond Natural Area	Ecological	∞	0	19
Cold Creek Natural Area	Ecological	8	130	0
Cougar Mountain Regional Park - portion	Multi-Use	3 & 9	2688	0
Cougar/Squak Corridor	Multi-Use	3 & 9	431	0
Covington Natural Area	Ecological	7	26	0
Crow Marsh Natural Area - portion	Ecological	6	0	100
Dockton Forest	Resource	∞	19	0
Dockton Natural Area	Ecological	∞	44	0
Dorre Don Reach Natural Area - portion	Ecological	6	29	0
Ellis Creek Natural Area	Ecological	∞	3	0
Evans Creek Natural Area	Ecological	ю	38	0
Evans Crest Natural Area	Ecological	3	30	0
Fall City Natural Area	Ecological	3	49	29
Fall City Park West	Multi-Use	3	33	0
Girl Scouts Totem Council	TDR	ж	0	367
Green River Natural Area - portion	Ecological	7	757	0
Griffin Creek Natural Area	Ecological	3	62	0
Hatchery Natural Area	Ecological	7	24	0
Hazel Wolf Wetland Natural Area	Ecological	3	0	116
Inspiration Point Natural Area	Ecological	∞	∞	7
Island Center Forest	Resource	∞	288	0
Island Center Forest Natural Area	Ecological	∞	81	0
Issaquah Creek Natural Area - portion	Ecological	3 & 9	38	0
Jones Reach Natural Area	Ecological	6	e	0
Kanaskat Natural Area	Ecological	6	170	0
Kathyrn C. Lewis Natural Area	Ecological	ю	10	0
Landsburg Reach Natural Area	Ecological	6	20	0
Little Soos Creek Wetlands Natural Area	Ecological	6	7	0
Log Cabin Reach Natural Area	Ecological	6	118	0
Lower Bear Creek Natural Area	Ecological	3	Ξ	0
Lower Lions Reach Natural Area	Ecological	6	2	0
	,			

Lower Peterson Creek Corridor Natural Area	Ecological	6	29	0
Manzanita Natural Area	Ecological	∞	2	0
Marjorie R. Stanley Natural Area	Ecological	∞	18	0
Maury Island Marine Park - portion	Multi-Use	∞	270	0
May Valley 164th Natural Area	Ecological	6	4	0
Middle Bear Creek Natural Area	Ecological	3	99	25
Middle Evans Creek Natural Area	Ecological	3	0	38
Middle Fork Snoqualmie Natural Area	Ecological	3	644	0
Middle Issaquah Creek Natural Area	Ecological	6	32	0
Mitchell Hill Connector Forest	Resource	3	426	0
Moss Lake Natural Area - portion	Ecological	ю	318	0
Mouth Of Taylor Reach Natural Area	Ecological	6	12	0
Neely Bridge Natural Area	Ecological	7	28	0
Neill Point Natural Area	Ecological	∞	53	0
Nowak Natural Area	Ecological	3 & 9	∞	0
Paradise Lake Natural Area	Ecological	3	123	31
Paradise Valley Natural Area	Ecological	∞	5	0
Patterson Creek Natural Area	Ecological	3	205	0
Peterson Lake Natural Area	Ecological	6	145	0
Piner Point Natural Area	Ecological	∞	∞	0
Pinnacle Peak Park - portion	Multi-Use	6	228	0
Point Heyer Natural Area	Ecological	∞	7	0
Porter Levee Natural Area	Ecological	7	26	0
Raab's Lagoon Natural Area	Ecological	∞	11	0
Raging River Natural Area	Ecological	3	51	0
Ravenhill Open Space	Multi-Use	3	26	0
Ravensdale Retreat Natural Area	Ecological	6	138	0
Ricardi Reach Natural Area	Ecological	6	10	0
Ring Hill Forest	Resource	3	321	0
Rock Creek Natural Area - portion	Ecological	6	98	0
Shadow Lake Natural Area	Ecological	6	0	59
Shinglemill Creek Natural Area	Ecological	∞	0	46
Snoqualmie Forest	Resource	3	0	90476
Soos Creek 140th Open Space	Multi-Use	6	16	0
Spring Lake/Lake Desire Park	Multi-Use	6	386	0
Squak Mt/Tiger Mt Corridor	Multi-Use	3 & 9	566	0
Stillwater Natural Area	Ecological	3	45	101
Sugarloaf Mountain Forest	Resource	6	284	0
Taylor Mountain Forest	Resource	6	1845	0
Three Forks Natural Area	Multi-Use	3	267	0
Tollgate Farm - portion	Multi-Use	3	161	0
Tolt River Natural Area	Ecological	ю	264	0
Upper Bear Creek Conservation Area	Ecological	ю	22	16
Upper Green River Watershed Forest	Resource	6	0	45040
Wetland 14 Natural Area	Ecological	6	41	0
Wetland 79 Natural Area	Ecological	6	7	0
	Total Acre	Total Acreage Included	Fee	Easement
				, , , ,

# 2 EXCLUDED FROM CURRENT CHARTER AMENDMENT INVENTORY

Siles may be excluded from the list for one or more of the following reasons. The fact that a site would not be on the initial inventory list does not mean that it will not receive this level protection in the future after further study. Limited ownership/management rights: Sites owned by other agencies and/or King County manages by agreement only.

Langua or ne samp managanen rigina. Suca or nea o or nea againeas and o or ne samples of agreement ours.

Transfer/surplus: Identified as potential transfers to other agencies or potential surplus. Many of such sites are located within the UGA

Recreation funding or component: Acquired and/or funded all or in part with active recreation funding and/or intent. Have existing or proposed significant active recreation-oriented or other types of development, including regional trail corridors.

All Farmland Preservation Program sites: The development rights and the properties and the properties a public vote to remove from RPP bond (Ordinance 4341) funds are already permanently protected under the terms of Ordinance 4341 which requires a public vote to remove from RPP. Further review required: Many sites require further review before being included on an inventory, usually due to one or more of the above reasons.

		Council	Acres	Acres	
Site Name	Land Category	District	(Fee)	(Easement)	Reason for Exclusion
132nd Square Park	Recreation	9	10	0	All active recreation sites are excluded
4A Development (Charles Jackson)	TDR	6	0	30	Already owned in fee as Soos Creek Park/Trail
Arbor Lake Park	Recreation	∞	6	0	All active recreation sites are excluded
Auburn Narrows Natural Area - portion	Ecological	7	68	0	These parcels are IAC active recreation, or in City of Auburn, or may be site of regional trail.
Bassett Pond Natural Area	Ecological	3	32	0	These parcels are IAC active recreation
Big Bend Natural Area	Ecological	6	101	0	May be added upon further confirmation of funding sources
Big Finn Hill Park	Multi-Use	9	219	0	UGA - site development includes athletic fields
Big Spring/Newaukum Creek Natural Area - por	Ecological	6	77	0	Fee parcels may be added after transaction with Enumclaw concludes
Bingaman Pond Natural Area		7	17	-	In UGA, pending annexation
Black Diamond Natural Area - portion	Ecological	7 & 9	186	546	78 fee acres (2 parcels) excluded as planned for regional trail route; 107 fee acres excluded because under negotiation for transfer to WA State Parks. If portions of 546 acres of term conservation easements convert to fee, they may be added in future.
Boulevard Lane Park	Multi-Use	5 & 9	30	0	UGA - site development includes athletic fields
Bridle Crest Trail Site	Recreation	3 & 6	2	_	All active recreation sites are excluded
Bryn Mawr Park	Recreation	5	5	0	All active recreation sites are excluded
Burke Gilman Trail Site	Recreation	-	34	0	All active recreation sites are excluded
Camelot Park	Multi-Use	7	18	0	UGA
Canyon Creek Natural Area	Multi-Use	3	0	27	Easement only
Cascade Park	Recreation	5	11	0	All active recreation sites are excluded
Cecil Moses Memorial Park	Recreation	∞	3	0	All active recreation sites are excluded
Cedar River to Lake Sammamish Trail Site	Recreation	3 & 9	22	2	All active recreation sites are excluded
Cedar River Trail Site	Recreation	6	145	29	All active recreation sites are excluded
Chinook Bend Natural Area	Ecological	3	0	3	Easement excluded for now because it may be amended
Coalfield Park	Multi-Use	6	20	0	JGA/athletic fields
Costello	TDR	6	0	19	Private property, no public access; needs flexibility to comply with easement conditions
Cottage Lake Park	Recreation	3	21	0	All active recreation sites are excluded
Cougar Mountain Regional Wildland Park - port	Multi-Use	3&9	413	5	UGA, leased, developed, and mining portions of site
Cougar Mountain Wellsite 2	Recreation	6	1	0	All active recreation sites are excluded
Crow Marsh Natural Area - portion	Ecological	6	21	0	Fee parcels may be added pending UGA shift in 2008 Comp Plan Amendment
Dahlgren	TDR	3	0	41	Already owned in fee as Tanner Landing Park
Dockton Forest Lease Site	Resource	∞	0	0	King County DNRP only holds a lease on site
Dockton Park	Recreation	∞	21	0	All active recreation sites are excluded
Dorre Don Reach Natural Area - portion	Ecological	6	56	0	Fee parcels may be added pending UGA shift in 2008 Comp Plan Amendment
Duthie Hill Park	Multi-Use	3	120	0	Predominantly mountain bike facility
Duvall Park	Multi-Use	3	25	0	Potential transfer to City of Duvall under discussion
East Lake Sammamish Trail Site	Recreation	3	124	2	All active recreation sites are excluded
East Norway Hill Park	Recreation	1	26	0	All active recreation sites are excluded
East Plateau Trail Site	Recreation	3	27	2	All active recreation sites are excluded
Edith Moulton Park	Recreation	9	27	0	All active recreation sites are excluded
Estebo Park	Recreation	3	1	0	All active recreation sites are excluded
Evergreen Athletic Field	Recreation	~	0	0	All active recreation sites are excluded

O All active recreation sites are excluded	0 Transfer to Snoq. Tribe			Owned in fee, managed by others; designated for transfer to State Parks		0 All active recreation sites are excluded	0 All active recreation sites are excluded										0 In UGA, pending annexation	0 All active recreation sites are excluded	0 All active recreation sites are excluded	0 UGA	0 IAC active recreation	Farmland Preservation Program covenants apply						V DO	0 All active recreation sites are excluded				8 All active recreation sites are excluded	Private property, no public access; needs flexibility to comply with easement conditions		0 In UGA, pending annexation	0 All active recreation sites are excluded												0 All active recreation sites are excluded		I VIII confirmation and a confir			
0	28	25	73	104	0	65	4	35	О	1288	2621	207	407	/8	22	_	4	3	7	0	35	37	25	15	10	3	0	36	26	0	7	64	0	0	0	-	10	19	1	0	S	0	0	29	21	38	17	59	588	<u></u> 60	43	19	45	! <
∞ ·	ю	7	6	6	3	6	6	33	7	۰, ۲۲	יו ני	- 1	, c	638/	5,7 & 8	5	∞	∞	∞	6	7	7	6	_	3 & 9	9	9	9	8	7	-	8	3	ю	8	6	6	7	3	6	6	6	6	∞	6	6	6	8	6	. 6	, 6	6	. 6	, ,
Recreation	Multi-Use	Recreation	Ecological	Multi-Use	TDR	Recreation	Recreation	Recreation	TDR	Multi-Use	Deceniios	Resource	Ecological	Kecreation	Recreation	Recreation	Ecological	Recreation	Recreation	Multi-Use	Ecological	Resource	Multi-Use	Ecological	Ecological	Recreation	Multi-Use	Multi-Use	Recreation	Recreation	Recreation	Multi-Use	Recreation	TDR	TDR	Ecological	Recreation	Recreation	Recreation	Recreation	Recreation	Multi-Use	Recreation	Recreation	Recreation	Multi-Use	Recreation	Ecological	Multi-Use	Recreation	Recreation	Recreation	Recreation	Domotion
Evergreen Pool Site	Fall City Park	Five Mile Lake Park	Flaming Geyser Natural Area	Flaming Geyser Park	Flick/Clark	Foothills/Enumclaw Plateau Trail Site	Fred V. Habenicht Rotary Park	Gold Creek Park	Goldstar Properties	Grand Ridge Park	Divor Down	Green Kivel Fallii	Green River Ivatural Area - portion	Green River to Cedar River Trail Site	Green River Trail Site	Green Tree Park	Hamm Creek Natural Area	Hazel Valley Park	Hilltop Park	Honeydew Park	Horsehead Bend Natural Area	Horseneck Farm	Hyde Lake Park	r Inglewood Wetlands	ssaguah Creek Natural Area - portion	Juanita Heights Park	Juanita Triangle Park	Juanita Woodlands Park	Kathryn Taylor/Trilogy Equestrian Park	Kentlake Athletic Fields	Kingsgate Park	Klahanie Park	Klahanie Trail Site	Kokta 1	Kokta 3	Lake Desire 2 Natural Area	Lake Francis Park	Lake Geneva Park	Lake Joy Park	Lake Youngs Connector Trail Site	Lake Youngs Park	Lake Youngs Trail Site	Lake Youngs Trailhead	Lakewood Park	andsburg Kanaskat Trail Site	Landsburg Trailhead	Levdansky Park	Little Si Natural Area	Maple Ridge Highlands Open Space	Maple Valley Heights Park	Maple Valley Lake Wilderness Trail Site	Maplewood Heights Park	Maplewood Park	Mouring on Dellama Dellfold Common

Marymoor Park	Recreation	33	613	0	All active recreation sites are excluded
Maury Island Marine Park - portion	Multi-Use	~	51	0	Mining-zoned parcels excluded
May Creek Park - County	Ecological	6	47	0	In UGA/city, pending annexation
May Valley Park	Recreation	6	54	0	All active recreation sites are excluded
McGarvey Park Open Space	Multi-Use	6	401	2	Need to review 4:1 covenants/conditions (5% active rec)
Mirrormont Park	Multi-Use	6	11	0	Neighborhood park -CPG grant
Moellendorf	TDR	6	0	∞	In UGA; and Private property, no public access; needs flexibility to comply with easement conditions
Moss Lake Natural Area - portion	Ecological	3	54	0	Parcels are IAC active recreation
Mount Peak Farm	Resource	6	116	0	Farmland Preservation Program covenants apply
Mull 1 (Herbert Mull)	TDR	6	0	6	Already owned in fee as Soos Creek Park/Trail
Mullen Slough Natural Area	Ecological	7	14	0	These parcels are under negotiation for transfer to City of Kent
New Concept Homes - AKA Mull2	TDR	5	0	39	Already owned in fee as Soos Creek Park/Trail
North Green River Park	Multi-Use	5 & 7	107	0	IAC \$\$ and portion in UGA
North Meridian Park	Multi-Use	5	35	0	UGA
North Shorewood Park	Recreation	8	9	0	All active recreation sites are excluded
Northilla Beach Natural Area	Ecological	8	4	0	Recent acquisition; current proposal to surplus one parcel under review.
Northshore Athletic Fields	Recreation	3	19	0	All active recreation sites are excluded
Novelty Hill Little League Fields	Recreation	3	7	0	All active recreation sites are excluded
Park Orchard Park	Recreation	5	9	0	All active recreation sites are excluded
Patterson Creek Preserve Forest	Resource	3	0	243	Recent & future plats are changing easement boundaries, need to redraw easements to include in future.
Petrovitsky Park	Multi-Use	6	93	0	UGA
Pinnacle Peak Park - portion	Multi-Use	6	29	0	REET-funded parcel may have more intensive recreational use
Pipeline Number 5 Trail Site	Recreation	7	0	1	All active recreation sites are excluded
Preston Athletic Fields	Recreation	3	12	0	All active recreation sites are excluded
Preston Mill	Recreation	3	23	0	All active recreation sites are excluded
Preston Park	Recreation	3	1	0	All active recreation sites are excluded
Preston Ridge Park	Multi-Use	3	190	0	Future plans & community expectations not clear - arboretum, etc.
Preston Snoqualmie Trail Site	Recreation	3	96	0	All active recreation sites are excluded
Puget Sound Park	Recreation	∞	S	0	All active recreation sites are excluded
Quigley Park	Recreation	3	1	0	All active recreation sites are excluded
Rattlesnake Mountain Scenic Area	Multi-Use	3	1857	0	KC only owns small portion - majority is owned by WSDNR and jointly managed
Ravensdale Park	Recreation	6	42	0	All active recreation sites are excluded
Redmond Ridge Park	Recreation	3	10	0	All active recreation sites are excluded
Redmond Ridge Trail Site	Recreation	3	0	-	All active recreation sites are excluded
Redmond to Redmond Watershed Trail Site	Recreation	3	0	0	All active recreation sites are excluded
Redmond Watershed Addition Park	Recreation	3	2	0	All active recreation sites are excluded
Redmond Watershed Trail Site	Recreation	3	-	0	All active recreation sites are excluded
Renton Park	Multi-Use	6	19	0	UGA
Renton Pool Site	Recreation	6	0	0	All active recreation sites are excluded
Renton Shop Site	Recreation	6	0	0	All active recreation sites are excluded
Rock Creek Natural Area - portion	Ecological	6	57	0	Fee parcels may be added pending UGA shift in 2008 Comp Plan Amendment
Salmon Creek Park	Recreation	8	5	0	All active recreation sites are excluded
Sammamish River Farm	Resource	3	18	0	Farmland Preservation Program covenants apply
Sammamish River Trail Site	Multi-Use	1 & 3	128	0	Portion of site is owned by others, KC manages by agreement
Sierra Heights Park	Recreation	6	∞	0	All active recreation sites are excluded
Site 1 Duwamish	Ecological	8	3	0	In UGA/city, pending annexation
Sixty Acres Park	Recreation	3	06	0	All active recreation sites are excluded
Skyway Park	Recreation	2	23	0	All active recreation sites are excluded
Snoqualmie Valley Trail Site	Recreation	3	437	0	All active recreation sites are excluded
Soaring Eagle Regional Park	Multi-Use	3	627	0	Subject to BLA for transfer of portion - later date
Soos Creek Park and Trail	Multi-Use	5 & 9	729	33	Relationship to trail development/transfer to renton
Soos Creek Shop Complex	Recreation	6	9	0	All active recreation sites are excluded
South County Ballfields	Recreation	7	21	0	All active recreation sites are excluded

Southern Heights Park	Recreation	~	0	0	All active recreation sites are excluded
Sunset Playfield	Recreation	~	14	0	All active recreation sites are excluded
Sunset Shop Site	Recreation	8	ю	0	All active recreation sites are excluded
Swamp Creek Park	Ecological	1	40	0	In UGA/city, pending annexation
Tanner Landing Park	Multi-Use	3	41	0	Future use development planned
Tollgate Farm - portion	Multi-Use	3	195	0	Portion of site transfering to North Bend
Tolt Pipeline Trail Site	Recreation	1 & 3	0	142	All active recreation sites are excluded
Tolt River - John MacDonald Park	Multi-Use	3	528	0	Includes significant active recreation
Trust for Public Land (Tollgate)	TDR	3	0	161	Already included in Tollgate Farm
Uplands Forest	Resource	3	0	353	Recent & future plats are changing easement boundaries, need to redraw easements to include in future.
Upper Raging River Forest	Resource	3 & 9	0	2724	KC Biosolids owns fee, and is transferring in fee to WADNR with restrictions prohibiting development.
Vashon Pool Site	Recreation	~	0	0	All active recreation sites are excluded
Vashon Shop Site	Recreation	~	0	0	All active recreation sites are excluded
Ventis Capital, LLC	TDR	5	0	1	Already owned by Kent
West Hill Park	Recreation	1	∞	0	All active recreation sites are excluded
West Sammamish Trail Site	Recreation	1 & 3	56	7	All active recreation sites are excluded
Weyerhaeuser King County Aquatic Center Site	Recreation	7	11	0	All active recreation sites are excluded
White Center Heights Park	Recreation	8	9	0	All active recreation sites are excluded
White Center Park	Recreation	∞	10	0	All active recreation sites are excluded
White Center Pond Natural Area	Ecological	∞	6	0	Parcel owned by DNRP - Stormwater Services
Whitney Bridge Park	Multi-Use	7 & 9	30	0	Boat launch and parking
Windsor Vista Park	Recreation	1	5	0	All active recreation sites are excluded
	Total Acrea	Total Acreage Excluded	Fee	Easement	
			12,046	4,525	

## Summary List of High Conservation Value Properties - <u>sorted by King County Council District</u> Charter Open Space Amendment

(The inventory was created from King County DNRP Parks & TDR property inventory as of 11/14/2008; changes between 1/2/2008 and 11/14/2008 inventory are highlighted. Some sites fall in two council districts therefore acreages cannot be summed accurately by district.)

Side Name         Councel         Councel         Arcs         (Fee)         Acres (Easement)           Boody Caced Sie         Boody Caced Sie         10         4.25         Boody Caced Sie           Cumican March Matural Area         Ecotogical         3.6         1.71         4.25           Cumican March Matural Area         Ecotogical         3.6         1.71         4.25           Colin Creek Namural Area         Ecotogical         3.6         1.73         1.7           Colin Creek Namural Area         Ecotogical         3.6         1.7         1.7           Colin Creek Namural Area         Ecotogical         3.6         4.9         1.7           Evan Ceres Namural Area         Ecotogical         3.6         4.9         2.9           Foll Cry Park West         Cological         3.6         4.9         2.9           Foll Cry Park West         Cological         3.6         4.9         2.9           Foll Cry Park West         Ecotogical         3.6         4.9         2.9           Foll Cry Park West         Ecotogical         3.6         4.9         2.9           Foll Cry Park West         Ecotogical         3.6         4.9         2.9           Griffin Creek Namural Area				1	
Resource         3         0           Multi-Use         3         147           Ecological         3         130           Multi-Use         3 & 9         431           Ecological         3         2688           Multi-Use         3 & 9         431           Ecological         3         30           Ecological         3         33           TDR         3         0           Ecological         3         49           Multi-Use         3         66           Ecological         3         44           Ecological         3         11           Ecological         3         8           Ecological         3         426           Ecological         3         264           Ecological         3         26           Ecological         3         26           Multi-Use         3         26           Resource         3         26           Resource         3         26           Ecological         3         26           Ecological         7         24           Ecological         7         24<	Site Name	Land Category	Council District		
Multi-Use         3         147           Ecological         3         68           Ecological         3         68           Multi-Use         3 & 9         2688           Multi-Use         3 & 9         2688           Multi-Use         3         43           Ecological         3         49           Multi-Use         3         49           Multi-Use         3         60           Ecological         3         64           Ecological         3         11           Ecological         3         20           Ecological         3         26           Ecological         3         26           Ecological         3         26           Ecological         3         26           Resource         3         26           Resource         3         26           Resource         3         26           Ecological         3         26           Ecological         7         24           Ecological         7         24           Ecological         7         24           Ecological         7         <	Ames Lake Forest	Resource	3	0	425
Ecological         3         68           Ecological         3         71           Ecological         3         43           Multi-Use         3&9         2688           Multi-Use         3         431           Ecological         3         38           Ecological         3         33           Multi-Use         3         49           Multi-Use         3         49           Ecological         3         33           Ecological         3         49           Ecological         3         49           Ecological         3         40           Ecological         3         44           Resource         3         20           Ecological         3         20           Resource         3         20           Resource         3         20           Multi-Use         3         20           Ecological         7         24 </td <td>Boxley Creek Site</td> <td>Multi-Use</td> <td>8</td> <td>147</td> <td>0</td>	Boxley Creek Site	Multi-Use	8	147	0
Ecological         3         71           Buthit-Use         3&9         2688           Multi-Use         3&9         2688           Multi-Use         3         431           Ecological         3         33           Ecological         3         49           Multi-Use         3         0           Ecological         3         0           Ecological         3         44           Ecological         3         66           Ecological         3         11           Ecological         3         426           Ecological         3         267           Resource         3         264           Resource         3         264           Resource         3         264           Resource         3         264           Multi-Use         3         264           Ecological         7	Carnation Marsh Natural Area	Ecological	3	89	12
Ecological         3         130           Multi-Use         3 & 9         431           Ecological         3         38           Ecological         3         33           Multi-Use         3         33           Multi-Use         3         33           Ecological         3         49           Ecological         3         3           Ecological         3         11           Ecological         3         66           Ecological         3         123           Ecological         3         205           Ecological         3         205           Ecological         3         205           Resource         3         205	Chinook Bend Natural Area	Ecological	33	71	0
Multi-Use         3 & 9         2688           Multi-Use         3 & 9         2688           Ecological         3         49           Multi-Use         3         49           Multi-Use         3         62           Ecological         3         62           Ecological         3         64           Ecological         3         26           Resource         3         321           Resource         3         26           Multi-Use         3         26           Resource         3         26           Resource         3         26           Multi-Use         3         26           Multi-Use         3         26           Ecological         7         24           Ecological         7         24           Ecological         7         24           Ecological         7	Cold Creek Natural Area	Ecological		130	0
Multi-Use   3 & 9   431	Cougar Mountain Regional Park - portion	Multi-Use	8	2688	0
Ecological 3 38   38   38   38   39   39   39   39	Cougar/Squak Corridor	Multi-Use	ઝ	431	0
Ecological	Evans Creek Natural Area	Ecological	es (	38	0
Ecological	Evans Crest Natural Area	Ecological	3	30	0
TDR   3   33   1     Ecological   3   60     Ecological   3   60     Ecological   3   60     Ecological   3   10     Ecological   3   10     Ecological   3   644     Ecological   3   644     Ecological   3   644     Ecological   3   644     Ecological   3   123     Ecological   3   205     Ecological   3   206     Multi-Use   3   267     Multi-Use   3   267     Multi-Use   3   264     Ecological   3   264     Ecological   3   264     Ecological   3   264     Ecological   7   24     Ecological   7   55     Ecological   7   55     Ecological   7   55     Ecological   7   56     Ecological   8   8     Ecological   9     Ecological   9	Fall City Natural Area	Ecological	m d	49	29
Ecological	Fall City Park west	Multi-Use	ς (	33	0 5
Ecological 3 62	Girl Scouts Totem Council	TDR	e	0	367
Ecological 3, 8, 9	Griffin Creek Natural Area	Ecological	ε .	62	0
Ecological 3 & 9 38   38   38   38   38   38   38   38	Hazel Wolf Wetland Natural Area	Ecological	т ;	0 %	116
rea Ecological 3 10  Ecological 3 644  Ecological 3 644  Resource 3 123  Ecological 3 644  Resource 3 205  Ecological 3 205  Ecological 3 205  Resource 3 321  Multi-Use 3 20  Multi-Use 3 20  Ecological 3 264  Resource 3 22  Multi-Use 3 20  Ecological 3 264  Ecological 7 24  Ecological 7 24  Ecological 7 28  Ecological 8 8 8	Issaquah Creek Natural Area - portion	Ecological	383	88 5	0 0
rea Ecological 3 66 Ecological 3 66 Ecological 3 664 Ecological 3 644 Ecological 3 644 Ecological 3 1123 Ecological 3 205 Ecological 3 205 Ecological 3 205 Multi-Use 3 207  Multi-Use 3 207  Multi-Use 3 207  Multi-Use 3 207  Multi-Use 3 207  Ecological 7 24 Ecological 7 28 Ecological 8 8 8	Namym C. Lewis Inatural Area	Ecological Frederical	0 (	2 :	0 0
rea Ecological 3 644  Resource 3 123  Ecological 3 644  Resource 3 318  Ecological 3 644  Ecological 3 644  Resource 3 123  Ecological 3 205  Resource 3 321  Multi-Use 3 221  Multi-Use 3 264  Ecological 3 264  Multi-Use 3 264  Ecological 3 264  Ecological 3 264  Ecological 7 24  Ecological 7 28  Ecological 8 9 8  Ecological 8 8	Lower bear Creek Natural Area Middle Rear Creek Natural Area	Ecological	0 "	1 9	0 50
rea Ecological 3 644  Resource 3 126  Ecological 3 8 9 8  Ecological 3 205  Ecological 3 205  Ecological 3 205  Resource 3 205  Multi-Use 3 227  Multi-Use 3 267  Ecological 7 28  Ecological 7 28  Ecological 8 8 8  Ecological 8 8 8  Ecological 8 8 8  Ecological 8 8  Ecological 8 8 81  Ecological 8 8 81	Middle Evans Creek Natural Area	Ecological	. "	3 0	3 %
Resource	Middle Fork Snognalmie Natural Area	Ecological	ε.	4	0
Ecological         3 318           Ecological         3 51           Ecological         3 123           Ecological         3 205           Resource         3 20           Multi-Use         3 20           Resource         3 20           Multi-Use         3 20           Ecological         3 267           Multi-Use         3 264           Ecological         7 24           Ecological         7 757           Ecological         8 44           Ecological         8 28           Ecological         8 8           Ecological         8 8           Ecological         8 8           Ecological <t< td=""><td>Mitchell Hill Connector Forest</td><td>Resource</td><td>3</td><td>426</td><td>0</td></t<>	Mitchell Hill Connector Forest	Resource	3	426	0
Ecological 3 & 9   8     Ecological 3   123     Ecological 3   205     Ecological 3   205     Resource 3   321     Resource 3   321     Resource 3   321     Resource 3   321     Multi-Use 3 & 9   266     Ecological 3   267     Multi-Use 3   267     Multi-Use 3   267     Multi-Use 3   267     Ecological 3   264     Ecological 3   264     Ecological 7   28     Ecological 7   28     Ecological 8   91     Ecological 8   3     Ecological 8   8     Ecological 8     Ecological 8   8     Ecolo	Moss Lake Natural Area - portion	Ecological	3	318	0
Ecological 3 123     Ecological 3 205     Ecological 3 205     Resource 3 321     Multi-Use 3 4 5     Multi-Use 3 267     Ecological 3 264     Ecological 7 28     Ecological 7 28     Ecological 8 8 8     Ecological 8 8     Ecologica	Nowak Natural Area	Ecological	3 & 9	∞	0
Ecological 3 205	Paradise Lake Natural Area	Ecological	3	123	31
Ecological 3 51	Patterson Creek Natural Area	Ecological	3	205	0
Multi-Use   3   26	Raging River Natural Area	Ecological	3	51	0
Resource 3 321	Ravenhill Open Space	Multi-Use	c	26	0
Multi-Use   3 & 9   266	Ring Hill Forest	Resource	m	$\frac{321}{\hat{z}}$	0
Multi-Use   3 & 9   266     Ecological   3   45     Multi-Use   3   264     Ecological   3   264     Ecological   7   16     Ecological   7   56     Ecological   7   57     Ecological   7   757     Ecological   7   24     Ecological   7   56     Ecological   7   56     Ecological   7   56     Ecological   7   56     Ecological   8   9   44     Ecological   8   8     Ecological   8     Ecolog	Snoqualmie Forest	Resource	m (	0	90476
Multi-Use 3 45	Squak Mt/Tiger Mt Corridor	Multi-Use	3 & 9	266	0
Multi-Use 3 26/   Multi-Use 3 26/4     Ecological 3 26/4     Ecological 3 26/4     Ecological 7 16 16     Ecological 7 26     Ecological 7 26     Ecological 7 26     Ecological 7 28     Ecological 7 28     Ecological 8 19     Ecological 8 3     Ecological 8 8     Ecological 8	Stillwater Natural Area	Ecological	m (	\$ 45	101
Ecological 3 161	Three Forks Natural Area	Multi-Use	n (	797	0
Ecological 3 264	Tollgate Farm - portion	Multi-Use	8	161	0
tion Ecological 3 22 tion Ecological 7 8 9 427 Ecological 7 56 Ecological 8 0 Resource 8 19 Ecological 8 44 Ecological 8 8 44 Ecological 8 8 8 Ecological 8 8 18 Ecological 8 8 18	Tolt River Natural Area	Ecological	c	264	0
Cological	Upper Bear Creek Conservation Area	Ecological	m I	22	16 î
Ecological	Auburn Narrows Natural Area - portion	Ecological	7	16	0
Ecological	Black Diamond Natural Area - portion	Ecological	7.89	42/	0
Ecological 7 24	Covington Natural Area	Ecological	- 1	20	0 0
Ecological 7 28	Green River natural Area - portion Hotobory Notural Area	Ecological	- 1	/6/	0 0
Ecological 7 56	naciety inatural Area Nooly Bridge Moturel Area	Ecological	- 1	† °C	0 0
Ecological 8 0   19   19   19   19   19   19   19	recety Binge traumat Area Porter Levee Natural Area	Fcological	- 1-	95	0 0
Resource         8         19           Ecological         8         44           Ecological         8         3           Ecological         8         8           Ecological         8         28           Ecological         8         2           Ecological         8         18	Christiansen Pond Natural Area	Ecological	- ∞	0	61
Ecological         8         44           Ecological         8         3           Ecological         8         8           Ecological         8         2           Ecological         8         2           Ecological         8         18	Dockton Forest	Resource	∞	19	0
Ecological         8         3           Ecological         8         8           Resource         8         288           Ecological         8         31           Ecological         8         2           Ecological         8         18	Dockton Natural Area	Ecological	∞	4	0
Ecological         8         8           Resource         8         288           Ecological         8         81           Ecological         8         2           Ecological         8         18	Ellis Creek Natural Area	Ecological	∞	3	0
Resource         8         288           Ecological         8         81           Ecological         8         2           Ecological         8         18	Inspiration Point Natural Area	Ecological	∞	∞	7
Ecological         8         81           Ecological         8         2           Ecological         8         18	Island Center Forest	Resource	∞	288	0
Ecological         8         2           Ecological         8         18	Island Center Forest Natural Area	Ecological	∞	81	0
Ecological 8 18	Manzanita Natural Area	Ecological	∞	2	0
	Marjorie R. Stanley Natural Area	Ecological	8	18	0

## Summary List of High Conservation Value Properties - <u>sorted by King County Council District</u> Charter Open Space Amendment

Area  I Area  Area  Area  Area - Portion  ea a  a Area  Area	Neill Point Natural Area	Ecological	∞	53	0
Ecological 8 8 8 8 8 8 8 8 8 8 8 8 8 8 8 9 9 9 9	Paradise Valley Natural Area	Ecological	∞	5	0
Ecological 8	Piner Point Natural Area	Ecological	∞	∞	0
Ecological 8   11     Ecological 8   0     Ecological 9   164     Ecological 9   164     Ecological 9   164     Ecological 9   13     Ecological 9   27     Ecological 9   27     Ecological 9   78     Ecological 9   75     Ecological 9   20     Ecological 9   33     Ecological 9   30     Ecological 9   20     Ecological 9   30     Ecological 9   1118     Ecological 9   22     Ecological 9   4     Ecological 9   145     Ecological 9   145     Ecological 9   145     Ecological 9   10     Ecological 9   145     Ecological 9   145     Ecological 9   145     Ecological 9   145     Ecological 9   86     Ecological 9   16     Multi-Use 9   266     Multi-Use 9   284     Resource 9   1845     Ecological 8   86     Ecological 9   1845     Ecological 9     E	Point Heyer Natural Area	Ecological	∞	7	0
Ecological 8 0 0	Raab's Lagoon Natural Area	Ecological	∞	11	0
Recological	Shinglemill Creek Natural Area	Ecological	∞	0	46
Ecological	Bass Lake Complex Natural Area	Ecological	6	164	0
Area - portion         Ecological         9         0           Beological         7,8,9         427           Beological         9         427           Beological         9         75           Beological         9         75           Beological         9         75           Beological         9         75           Beological         9         7           Beological         9         29           Beological         9         7           Beological         9         118           Beological         9         14           Beological         9         228           Beological         9         14           Beological         9         14           Beological         9         228           Beological         9         14           Beological         9         14           Beological         9         228           Beological	Belmondo Reach Natural Area	Ecological	6	13	0
Ecological   7 & 9   427     Ecological   9   77     Ecological   9   77     Ecological   9   78     Ecological   9   78     Ecological   9   75     Ecological   9   75     Ecological   9   75     Ecological   9   75     Ecological   9   70     Ecological   9   118     Ecological   9   118     Ecological   9   118     Ecological   9   118     Ecological   9   10     Ecological   9   16     Multi-Use   9   16     Multi-Use   9   1845     Resource   9   1845     Ecological   9   7     Ecological   9   1845     Ecological   9   141     Ecological   9   1845     Ecological   9   141     Ecological   9   141     Ecological   9   1845     Ecological   9     Ecological   9     Ecological   9     Ecological   9     Ecologica	Big Spring/Newaukum Creek Natural Area - portion	Ecological	6	0	17
Ecological	Black Diamond Natural Area - portion	Ecological	7 & 9	427	0
Ecological	BN Peninsula Natural Area	Ecological	6	27	0
Ecological	Carey Creek Natural Area	Ecological	6	0	10
Multi-Use   9 78	Cavanaugh Pond Natural Area	Ecological	6	57	0
Ecological	Cedar Downs Site	Multi-Use	6	78	0
Ecological	Cedar Grove Natural Area	Ecological	6	75	0
Ecological	Cedar Grove Road Natural Area	Ecological	6	33	0
Multi-Use   3 & 9   2688	Cemetery Reach Natural Area	Ecological	6	46	0
Multi-Use   3&9   431     Ecological   9   0     Ecological   3&9   38     Ecological   9   29     Ecological   9   170     Ecological   9   170     Ecological   9   7     Ecological   9   7     Ecological   9   7     Ecological   9   67     Ecological   9   67     Ecological   9   118     Ecological   9   67     Ecological   9   145     Ecological   9   145     Ecological   9   145     Ecological   9   16     Multi-Use   9   16     Multi-Use   9   16     Multi-Use   9   16     Multi-Use   9   16     Ecological   9   1845     Ecological   9   1845     Ecological   9   1845     Ecological   9   1	Cougar Mountain Regional Park - portion	Multi-Use	3 & 9	2688	0
Ecological	Cougar/Squak Corridor	Multi-Use	3 & 9	431	0
Ecological 3 & 9 29     Ecological 3 & 9 3 8     Ecological 9 3 8     Ecological 9 3 8     Ecological 9 170     Ecological 9 7 7     Ecological 9 7 7     Ecological 9 2     Ecological 9 2     Ecological 9 67     Ecological 9 4     Ecological 9 4     Ecological 9 32     Ecological 9 112     Ecological 9 112     Ecological 9 113     Ecological 9 145     Multi-Use 9 16     Multi-Use 9 8     Ecological 9 138     Ecological 9 138     Ecological 9 138     Ecological 9 16     Multi-Use 9 386     Ecological 9 16     Multi-Use 9 24     Ecological 9 16     Multi-Use 9 284     Resource 9 1845     Ecological 9 7     Ecological 9 16     Ecological 9 16     Ecological 9 24     Ecological 9 24     Ecological 9 24     Ecological 9 24     Ecological 9 2     Ecological 9 3     Ecological 9 4     Ecological 9 4     Ecological 9 4     Ecological 9 4     Ecological 9 6     E	Crow Marsh Natural Area - portion	Ecological	6	0	100
Ecological 3 & 9 38     Ecological 9 3     Ecological 9 170     Ecological 9 170     Ecological 9 7     Ecological 9 7     Ecological 9 2     Ecological 9 2     Ecological 9 67     Ecological 9 67     Ecological 9 67     Ecological 9 67     Ecological 9 112     Ecological 9 145     Ecological 9 145     Ecological 9 145     Ecological 9 138     Ecological 9 138     Ecological 9 10     Ecological 9 138     Ecological 9 138     Ecological 9 138     Ecological 9 228     Ecological 9 16     Multi-Use 9 266     Multi-Use 9 284     Resource 9 1845     Resource 9 1845     Ecological 9 284     Ecological 9 7     Ecological 9 8     Ecological 9 8	Dorre Don Reach Natural Area - portion	Ecological	6	29	0
Ecological	Issaquah Creek Natural Area - portion	Ecological	3 & 9	38	0
ea Ecological 9 170  Ecological 9 50  Ecological 9 77  Ecological 9 118  Ecological 9 2  Ecological 9 2  Ecological 9 67  Ecological 9 67  Ecological 9 32  Ecological 9 112  Ecological 9 12  Ecological 9 228  Multi-Use 9 16  Multi-Use 9 16  Multi-Use 9 266  Resource 9 1845	Jones Reach Natural Area	Ecological	6	3	0
ea Ecological 9 50  Ecological 9 7  Ecological 9 7  Ecological 9 118  Ecological 9 2  Ecological 9 67  Ecological 9 44  Ecological 9 12  Ecological 9 138  Ecological 9 138  Ecological 9 138  Ecological 9 16  Multi-Use 9 16  Multi-Use 9 266  Resource 9 1845  Resource 9 1845  Resource 9 1845  Resource 9 1845	Kanaskat Natural Area	Ecological	6	170	0
Ecological	Landsburg Reach Natural Area	Ecological	6	50	0
Ecological   9   118     Ecological   9   2     Ecological   9   30     Ecological   9   67     Ecological   9   4     Ecological   9   12     Ecological   9   12     Ecological   9   145     Ecological   9   145     Ecological   9   138     Ecological   9   10     Ecological   9   10     Ecological   9   10     Ecological   9   16     Multi-Use   9   16     Multi-Use   9   16     Multi-Use   9   16     Resource   9   1845     Resource   9   1845     Ecological   9   0     Ecological   9   16     Ecological   9   1845     Ecological   9   7     Ecological   9     Ecological   9   7     Ecological   9	Little Soos Creek Wetlands Natural Area	Ecological	6	7	0
Ecological	Log Cabin Reach Natural Area	Ecological	6	118	0
Area   Ecological   9   30     Ecological   9   67     Ecological   9   32     Ecological   9   12     Ecological   9   12     Ecological   9   145     Multi-Use   9   138     Ecological   9   138     Ecological   9   138     Ecological   9   10     Ecological   9   10     Ecological   9   16     Multi-Use   9   16     Multi-Use   9   266     Resource   9   284     Resource   9   1845     Resource   9   1845     Ecological   9   266     Resource   9   1845     Ecological   9   7     Ecological   9     Ecological	Lower Lions Reach Natural Area	Ecological	6	2	0
Second	Lower Newaukum Creek Natural Area	Ecological	6	30	0
Area Ecological 9 4  Area Ecological 9 32  Ecological 9 12  Ecological 9 12  Ecological 9 14  Multi-Use 9 228  Ecological 9 138  Ecological 9 10  Ecological 9 10  Multi-Use 9 16  Multi-Use 9 266  Resource 9 284  Resource 9 1845  Resource 9 1845  Resource 9 1845  Frodorical 9 7	Lower Peterson Creek Corridor Natural Area	Ecological	6	29	0
Area   Ecological   9   32	May Valley 164th Natural Area	Ecological	6	4	0
al Area Ecological 3,8,9 8  Ecological 3,8,9 8  Ecological 9 145  Multi-Use 9 228  Ecological 9 138  Ecological 9 10  Ecological 9 10  Multi-Use 9 16  Multi-Use 9 286  Multi-Use 9 286  Resource 9 284  Resource 9 1845  Forest Resource 9 1845  Forest Forest Forest Foological 9 1845	Middle Issaquah Creek Natural Area	Ecological	6	32	0
Ecological 3 & 9 8   8     Ecological 9   145     Ecological 9   145     Multi-Use 9   128     Ecological 9   10     Ecological 9   16     Multi-Use 9   16     Multi-Use 9   284     Resource 9   1845     Forest Resource 9   1845     Ecological 9   284     Ecological 9   284     Ecological 9   1845     Ecological 9   1845     Ecological 9   7     Ecological 9     Ecological 9   7     Ecological 9   7     Ecological 9   7	Mouth Of Taylor Reach Natural Area	Ecological	6	12	0
ea Ecological 9 145  Multi-Use 9 228  ea Ecological 9 138  Ecological 9 10  Ecological 9 0  Multi-Use 9 16  Multi-Use 9 386  Multi-Use 9 284  Resource 9 1845  Forest Resource 9 1845  Forest Resource 9 1845  Forblogical 9 7	Nowak Natural Area	Ecological	3 & 9	∞	0
ea Ecological 9 228  tion Ecological 9 138  Ecological 9 138  Ecological 9 10  Ecological 9 86  Ecological 9 10  Multi-Use 9 16  Multi-Use 9 284  Resource 9 284  Resource 9 1845  Forest Resource 9 1845  Forest Ecological 9 7	Peterson Lake Natural Area	Ecological	6	145	0
ea Ecological 9 138  Ecological 9 10  tion Ecological 9 10  Multi-Use 9 16  Multi-Use 9 266  Mesource 9 284  Resource 9 1845  Forest Resource 9 1845  Forest Forest Forest Footbasical 9	Pinnacle Peak Park - portion	Multi-Use	6	228	0
tion Ecological 9 10  Ecological 9 86  Ecological 9 86  Multi-Use 9 16  Multi-Use 9 386  Multi-Use 9 284  Resource 9 1845  Forest Resource 9 1845  Forest Resource 9 7 1	Ravensdale Retreat Natural Area	Ecological	6	138	0
tion Ecological 9 86 Ecological 9 0 0 Multi-Use 9 16 Multi-Use 9 386 Multi-Use 9 266 Resource 9 1845 Forest Resource 9 1845 Forest Feological 9 7	Ricardi Reach Natural Area	Ecological	6	10	0
Ecological 9 0   Multi-Use 9 16   Multi-Use 9 386   Multi-Use 9 266   Multi-Use 9 284   Resource 9 1845   Resource 9 1845   Ecological 9 7   Ecological 9 7   Ecological 9 7   Ecological 9 1   Ecological 9 7   Ecological 9   Ecolo	Rock Creek Natural Area - portion	Ecological	6	98	0
Multi-Use 9 16  Multi-Use 9 386  Multi-Use 3 & 9 266  Resource 9 284  Resource 9 1845  Forest Resource 9 1845  Foological 9 7	Shadow Lake Natural Area	Ecological	6	0	59
Multi-Use   9 386   Multi-Use   9 266     Multi-Use   284     Resource   9 1845     Resource   9 0 6 6 6 6 6 6 6 6 6 6 6 6 6 6 6 6 6 6	Soos Creek 140th Open Space	Multi-Use	6	16	0
Multi-Use   3 & 9   266   Resource   9   284   Resource   9   1845   Resource   9   1845   Ecological   9   41   Ecological   9   7   Resource   9   41   Resource   9   41   Resource   9   7   Resource   9   41   Resource   9   7   Resource   9   Resou	Spring Lake/Lake Desire Park	Multi-Use	6	386	0
Resource   9 284   Resource   9 1845   Resource   9 1845	Squak Mt/Tiger Mt Corridor	Multi-Use	3 & 9	266	0
Resource   9   1845   1846   1845   1846   1847	Sugarloaf Mountain Forest	Resource	6	284	0
rshed Forest Resource 9 0 4  Evological 9 41  Frontonical 9 7	Taylor Mountain Forest	Resource	6	1845	0
Ecological 9 41 Francical 9 7	Upper Green River Watershed Forest	Resource	6	0	45040
Ecological 9 7	Wetland 14 Natural Area	Ecological	6	41	0
- Frongiscan	Wetland 79 Natural Area	Ecological	6	7	0

# Summary List of High Conservation Value Properties - sorted by King County Council District Charter Open Space Amendment

# 2 EXCLUDED FROM CURRENT CHARTER AMENDMENT INVENTORY

Sites may be excluded from the list for one or more of the following reasons. The fact that a site would not be on the initial inventory list does not mean that it will not receive this level protection in the future after further study. Limited ownershipmanagement rights: Sites owned by other agencies and/or King County manages by agreement only.

Transfer/surplus: Identified as potential transfers to other agencies or potential surplus. Many of such sites are located within the UGA

Further review required: Many sites require further review before being included on an inventory, usually due to one or more of the above reasons.

Recreation funding or component: Acquired and/or funded all or in part with active recreation funding and/or intent. Have existing or proposed significant active recreation-oriented or other types of development, including regional trail corridors.

All Farmland Preservation Program sites: The development rights and the properties that were acquired using FPP bond (Ordinance 4341) funds are already permanently protected under the terms of Ordinance 4341 which requires a public vote to remove from FPP.

Site Name	Land Inventory	KCCD	Acres (Fee)	Acres (Easement)	Acres (Easement) Reason for Exclusion
Burke Gilman Trail Site	Recreation	1	34	0	All active recreation sites are excluded
East Norway Hill Park	Recreation	1	26	0	All active recreation sites are excluded
Inglewood Wetlands	Ecological	1	15	0	In UGA/city, pending annexation
Kingsgate Park	Recreation	1	7	0	All active recreation sites are excluded
Sammamish River Trail Site	Multi-Use	1 & 3	128	0	portion of site is owned by others, KC manages by agreement
Swamp Creek Park	Ecological	1	40	0	In UGA/city, pending annexation
Tolt Pipeline Trail Site	Recreation	1 & 3	0	142	All active recreation sites are excluded
West Hill Park	Recreation	1	∞	0	All active recreation sites are excluded
West Sammamish Trail Site	Recreation	1 & 3	99	7	All active recreation sites are excluded
Windsor Vista Park	Recreation	1	5	0	All active recreation sites are excluded
Skyway Park	Recreation	2	23	0	All active recreation sites are excluded
Bassett Pond Natural Area	Ecological	3	32	0	These parcels are IAC active recreation
Bridle Crest Trail Site	Recreation	3 & 6	2	-	All active recreation sites are excluded
Canyon Creek Natural Area	Multi-Use	8	0	27	easement only
Cedar River to Lake Sammamish Trail Site	Recreation	3 & 9	22	2	All active recreation sites are excluded
Chinook Bend Natural Area	Ecological	3	0	3	Easement excluded for now because it may be amended
Cottage Lake Park	Recreation	3	21	0	All active recreation sites are excluded
Cougar Mountain Regional Wildland Park - portion	Multi-Use	3 & 9	413	5	UGA, leased, developed, and mining portions of site
Dahlgren	TDR	3	0	41	Already owned in fee as Tanner Landing Park
Duthie Hill Park	Multi-Use	ю	120	0	predominantly mountain bike facility
Duvall Park	Multi-Use	ю	25	0	potential transfer to City of Duvall under discussion
East Lake Sammamish Trail Site	Recreation	8	124	2	All active recreation sites are excluded
East Plateau Trail Site	Recreation	3	27	2	All active recreation sites are excluded
Estebo Park	Recreation	3	1	0	All active recreation sites are excluded
Fall City Park	Multi-Use	3	28	0	transfer to Snoq. Tribe
Flick/Clark	TDR	ю	0	21	Private property, no public access; needs flexibility to comply with easement conditions
Gold Creek Park	Recreation	8	35	2	All active recreation sites are excluded
Grand Ridge Park	Multi-Use	3	1288	0	predominantly mountain bike facility
Issaquah Creek Natural Area - portion	Ecological	3 & 9	10	0	In UGA/city, pending annexation
Kathryn Taylor/Trilogy Equestrian Park	Recreation	3	26	0	All active recreation sites are excluded
Klahanie Park	Multi-Use	3	4	0	UGA
Klahanie Trail Site	Recreation	ъ	0	∞	All active recreation sites are excluded
Kokta 1	TDR	3	0	20	Private property, no public access; needs flexibility to comply with easement conditions
Kokta 3	TDR	3	0	20	Private property, no public access; needs flexibility to comply with easement conditions
Lake Joy Park	Recreation	3	1	0	All active recreation sites are excluded
Little Si Natural Area	Ecological	ю	29	0	These parcels are under negotiation for transfer to WA State DNR
Marymoor Bellevue Ballfield Complex	Recreation	3	0	0	All active recreation sites are excluded
Marymoor Park	Recreation	ю	613	0	All active recreation sites are excluded
Moss Lake Natural Area - portion	Ecological	3	54	0	Parcels are IAC active recreation
Northshore Athletic Fields	Recreation	3	19	0	All active recreation sites are excluded
Novelty Hill Little League Fields	Recreation	3	7	0	All active recreation sites are excluded
Preston Athletic Fields	Recreation	3	12	0	All active recreation sites are excluded
Preston Mill	Recreation	3	23	0	All active recreation sites are excluded
Preston Park	Recreation	3	1	0	All active recreation sites are excluded
Preston Ridge Park	Multi-Use	ю	190	0	Future plans & community expectations not clear - arboretum, etc.
Preston Snoqualmie Trail Site	Recreation	ю	96	0	All active recreation sites are excluded
Quigley Park	Recreation	ю	1	0	All active recreation sites are excluded

## Summary List of High Conservation Value Properties - <u>sorted by King County Council District</u> Charter Open Space Amendment

Rattlesnake Mountain Scenic Area	Multi-Use	8	1857	0	IKC only owns small portion - majority is owned by WSDNR and jointly managed
Redmond Ridge Park	Recreation	3	10	0	All active recreation sites are excluded
Redmond Ridge Trail Site	Recreation	3	0	1	All active recreation sites are excluded
Redmond to Redmond Watershed Trail Site	Recreation	3	0	0	All active recreation sites are excluded
Redmond Watershed Addition Park	Recreation	m r	7 -	0 0	All active recreation sites are excluded
Semmonich Divor Form	Pecreanon	n "	- 2	0 0	All active feet entails in the state of the
Sammanish River Trail Site	Multi-IIse	. 4 . 4	128	0 0	annuar interest action in regular overlants apply nortion of eite is owned by others. KC manages by servement
Sixty Acres Park	Recreation	8	8	0	All active recreation sites are excluded
Snoqualmie Valley Trail Site	Recreation	3	437	0	All active recreation sites are excluded
Soaring Eagle Regional Park	Multi-Use	3	627	0	subject to BLA for transfer of portion - later date
Tanner Landing Park	Multi-Use	3	41	0	future use development planned
Tollgate Farm - portion	Multi-Use	3	195	0	portion of site transfering to North Bend
Tolt Pipeline Trail Site	Recreation	1 & 3	0	142	All active recreation sites are excluded
Tolt River - John MacDonald Park	Multi-Use	es ·	528	0	includes significant active recreation
Trust for Public Land (Tollgate)	TDR	m	0	191	Already included in Tollgate Farm
Upper Raging River Forest	Resource	3 & 9	0	2724	KC Biosolids owns fee, and is transferring in fee to WADNR with restrictions prohibiting development.
West Sammamish Trail Site	Recreation	1 & 3	26	7	All active recreation sites are excluded
Boulevard Lane Park	Multi-Use	5 & 9	30	0	UGA - site development includes athletic fields
Bryn Mawr Park	Recreation	S.	so :	0	All active recreation sites are excluded
Cascade Park	Recreation	2	11	0	All active recreation sites are excluded
Green River Trail Site	Recreation	5,7 & 8	22	9	All active recreation sites are excluded
Green Tree Park	Recreation	5	1	0	All active recreation sites are excluded
New Concept Homes - AKA Muli2	TDR	S	0	39	Already owned in fee as Soos Creek Park/Trail
North Green River Park	Multi-Use	5 & 7	107	0	IAC SS and portion in UGA
North Meridian Park	Multi-Use	S	35	0	, POR
Park Orchard Park	Recreation	S	9	0	All active recreation sites are excluded
Soos Creek Park and Trail	Multi-Use	0 & 5	729	· "	relationship to trail development/frams/er to renton
Ventis Capital, LLC	TDR	Šv	) o		Arready owned by Kent
132nd Square Park	Recreation	9	10	0	All active recreation sites are excluded
Big Finn Hill Park	Multi-Use	9	219	0	UGA - site development includes athletic fields
Bridle Crest Trail Site	Recreation	3 & 6	7	-	All active recreation sites are excluded
Edith Moulton Park	Recreation	9	27	0	All active recreation sites are excluded
Juanita Heights Park	Recreation	9	ю	0	All active recreation sites are excluded
Juanita Triangle Park	Multi-Use	9	0	0	UGA
Juanita Woodlands Park	Multi-Use	9	36	0	UGA
Auburn Narrows Natural Area - portion	Ecological	7	68	0	These parcels are IAC active recreation, or in City of Aubum, or may be site of regional trail.
Bingaman Pond Natural Area	Ecological	7	17	1	In UGA, pending annexation
		o t	Š	ì	78 fee acres (2 parcels) excluded as planned for regional trail route; 107 fee acres excluded because under negotiation for transfer to WA
Black Diamond Natural Area - portion	Ecological	6 38 /	186	546	State Parks. If portions of 546 acres of term conservation easements convert to fee, they may be added in future.
Camelot Park	Multi-Use	7	18	0	UGA
Five Mile Lake Park	Recreation	7	25	0	All active recreation sites are excluded
Goldstar Properties	TDR	7	0	20	Already owned in fee as Green River Trail Site
Green River Farm	Resource	7	26	0	Farmland Preservation Program covenants apply
Green River Natural Area - portion	Ecological	7	204	0	Portion of this one parcel is IAC active recreation
Green River to Cedar River Trail Site	Recreation	7 & 9	87	27	All active recreation sites are excluded
Green River Trail Site	Recreation	5,7 & 8	22	9	All active recreation sites are excluded
Horsehead Bend Natural Area	Ecological	7	35	0	IAC active recreation
Horseneck Farm	Resource	7	37	0	Farmland Preservation Program covenants apply
Kentlake Athletic Fields	Recreation	7	0	0	All active recreation sites are excluded
Lake Geneva Park	Recreation	7	19	0	All active recreation sites are excluded
Mullen Slough Natural Area	Ecological	7	14	0	These parcels are under negotiation for transfer to City of Kent
North Green River Park	Multi-Use	5 & 7	107	0	IAC \$\$ and portion in UGA
Pipeline Number 5 Trail Site	Recreation	7	0 ;		All active recreation sites are excluded
South County Ballfields	Recreation	7	21	0	All active recreation sites are excluded
Weyerhaeuser King County Aquatic Center Site	Recreation	/ (	= 8	0 0	All active recreation sites are excluded
Whitney Bridge Park	Multi-Use	7 & 9	30	0	boat launch and parking
Arbor Lake Park	Recreation	×	٧	o 	All active recreation sites are excluded

## Summary List of High Conservation Value Properties - <u>sorted by King County Council District</u> Charter Open Space Amendment

Cecil Moses Memorial Park	Recreation	∞	3	0	All active recreation sites are excluded
Dockton Forest Lease Site	Resource	∞	0	0	King County DNRP only holds a lease on site
Dockton Park	Recreation	∞	21	0	All active recreation sites are excluded
Evergreen Athletic Field	Recreation	∞ ∘	0	0	All active recreation sites are excluded
Evergreen Pool Site	Recreation	∞ r	0 %	0 4	All active recreation sites are excluded
Green Kivel Han Site Hamm Creek Natural Area	Fcological	ر ر م	77 4	0 0	An acute recreation sites are excluded. In 1/GA pending ameration
Hazel Vallev Park	Recreation	0 00	· 10	0	All active recreation sites are excluded
Hilltop Park	Recreation	∞	7	0	All active recreation sites are excluded
Lakewood Park	Recreation	∞	29	0	All active recreation sites are excluded
Maury Island Marine Park - portion	Multi-Use	∞	51	0	mining-zoned parcels excluded
Northilla Beach Natural Area	Ecological	∞	4	0	Recent acquisition; current proposal to surplus one parcel under review.
North Shorewood Park	Recreation	∞ (	9 1	0	All active recreation sites are excluded
Puget Sound Park	Recreation	∞ ∘	ı, ı	0 (	All active recreation sites are excluded
Salmon Creek Park	Recreation	× 0	'n (	0 (	All active recreation sites are excluded
Stre I Duwamish	Ecological	× o	mc	0 0	In UCA/City, pending annexation
Southern regitts rain	Decreation	0 0	> 2	0 0	A II acuve receptations lives are exclusived.
Sunget Show Site	Decreation	0 0	<u>†</u> "	0 0	All active textendials sites are excluded.
Vashon Pool Site	Recreation	o oc	n C		All active tecteation sites are excluded.
Vashon Shop Site	Recreation	) oc	0	o 0	All active recreation sites are excluded
White Center Heights Park	Recreation	· ∞	9	0	All active recreation sites are excluded
White Center Park	Recreation	» »	01	0	All active recreation sites are excluded
White Center Pond Natural Area	Ecological	∞	0	0	Parcel owned by DNRP - Stormwater Services
4A Development (Charles Jackson)	TDR	6	0	30	Parcel owned by DNRP - Stormwater Services
Big Bend Natural Area	Ecological	6	101	0	May be added upon further confirmation of funding sources
Big Spring/Newaukum Creek Natural Area - portion	Ecological	6	89	0	Fee parcels may be added after transaction with Enumclaw concludes
Black Diamond Natural Area - portion	Ecological	7 & 9	186	546	78 fee acres (2 parcels) excluded as planned for regional trail route; 107 fee acres excluded because under negotiation for transfer to WA
	;	ç i	ç	•	State Parks. If portions of 546 acres of term conservation easements convert to fee, they may be added in future.
Boulevard Lane Park	Multi-Use	5 % 5	33	0 (	UCA - site development includes athletic fields
Cedar River to Lake Sammamish Trail Site	Recreation	386	22	2 5	All active recreations sites are excluded
Cedar Kiver Tran Site	Multi-IIsa	, o	29	87 0	All active ferefation sites are excluded
Coamelou rain	Multi-Use	n 0	07 0	0 9	Delegated Helps Delegated Helps
Congar Mountain Regional Wildland Park - nortion	Multi-Use	3.8.9	413	. v	11 May populy, to prome access, necess, and the statement of conditions of the seed developed and minimo nortions of site.
Consar Mountain Wellsite 2	Recreation	30	ĵ -	n C	Contribution of the exercision sites are excluded.
Crow Marsh Natural Area - portion	Ecological	. 6	21	0	Fee parcels may be added pending UGA shift in 2008 Comp Plan Amendment
Dorre Don Reach Natural Area - portion	Ecological	6	56	0	Fee parcels may be added pending UGA shift in 2008 Comp Plan Amendment
Flaming Geyser Natural Area	Ecological	6	73	0	These parcels are under negotiation for transfer to WA State Parks
Flaming Geyser Park	Multi-Use	6	104	0	owned in fee, managed by others; designated for transfer to State Parks
Foothills/Enumclaw Plateau Trail Site	Recreation	6	92	0	All active recreation sites are excluded
Fred V. Habenicht Rotary Park	Recreation	6	4	0	All active recreation sites are excluded
Green River to Cedar River Trail Site	Recreation	7 & 9	87	27	All active recreation sites are excluded
Honeydew Park	Multi-Use	6 (	0 8	0 (	UGA
Hyde Lake Park	Multi-Use	9 9	S 5	0 0	Votential transfer to state parks
I skaquan Creek Natural Area - poruon	Ecological	280	IO -	0 0	In UGA/CIV), belong americation
Lake Desire Z Natural Area I ake Francis Park	Recreation	n 0	- 5	0 0	II UCAV, petual galuntatuo. All activo perenation cites are avoluded
Lake Youngs Connector Trail Site	Recreation	6	2 0	0	I merry receivable in sites are excluded  All active recreation sites are excluded
Lake Youngs Park	Recreation	6	. 2	0	All active recreation sites are excluded
Lake Youngs Trail Site	Multi-Use	6	0	0	site is owned by others, KC manages by agreement
Lake Youngs Trailhead	Recreation	6	0	0	All active recreation sites are excluded
Landsburg Trailhead	Multi-Use	6	38	0	major purpose is parking and trailhead
Landsburg Kanaskat Trail Site	Recreation	6	21	0	All active recreation sites are excluded
Levdansky Park	Recreation	6	17	0 (	All active recreation sites are excluded
Maple Ridge Highlands Open Space	Multi-Use	5 0	388	0 0	need to review 4:1 coverantis/conditions (5% active rec)
Maple Valley Helgnis Park	Recreation	, o	o £	0 0	All active Perelandon Sites are excluded All active perelandon Sites are excluded
Maple Valley Lake Wildeliess 11all 51te	кестеаноп	٨	£	Þ	All active recreamon sites are excluded

# Summary List of High Conservation Value Properties - sorted by King County Council District Charter Open Space Amendment

Maplewood Heights Park	Recreation	6	19	0	All active recreation sites are excluded
Maplewood Park	Recreation	6	45	0	All active recreation sites are excluded
May Creek Park - County	Ecological	6	47	0	In UGA/city, pending annexation
May Valley Park	Recreation	6	54	0	All active recreation sites are excluded
McGarvey Park Open Space	Multi-Use	6	401	2	need to review 4:1 covenants/conditions (5% active rec)
Mirrormont Park	Multi-Use	6	11	0	neighborhood park -CPG grant
Moellendorf	TDR	6	0	∞	In UGA; and Private property, no public access; needs flexibility to comply with easement conditions
Mount Peak Farm	Resource	6	116	0	Farmland Preservation Program covenants apply
Mull 1 (Herbert Mull)	TDR	6	0	6	Already owned in fee as Soos Creek Park/Trail
Petrovitsky Park	Multi-Use	6	93	0	UGA
Pinnacle Peak Park - portion	Multi-Use	6	29	0	REET-funded parcel may have more intensive recreational use
Ravensdale Park	Recreation	6	42	0	All active recreation sites are excluded
Renton Park	Multi-Use	6	19	0	UGA
Renton Pool Site	Recreation	6	0	0	All active recreation sites are excluded
Renton Shop Site	Recreation	6	0	0	All active recreation sites are excluded
Rock Creek Natural Area - portion	Ecological	6	57	0	Fee parcels may be added pending UGA shift in 2008 Comp Plan Amendment
Sierra Heights Park	Recreation	6	∞	0	All active recreation sites are excluded
Soos Creek Park and Trail	Multi-Use	5 & 9	729	3	relationship to trail development/transfer to renton
Soos Creek Shop Complex	Recreation	6	9	0	All active recreation sites are excluded
Upper Raging River Forest	Resource	3 & 9	0	2724	KC Biosolids owns fee, and is transferring in fee to WADNR with restrictions prohibiting development.
Whitney Bridge Park	Multi-Use	7 & 9	30	0	boat launch and parking

## based on whether action is taken by charter amendment or by ordinance<sup>1</sup> Open Space Amendment: Comparison of Options,

	OPTION	Creation of special protected status <sup>2</sup>	Adoption of criteria for protection	Adoption of initial list of properties	Changes to list	List becomes part of Charter?
1	CRC recommendation	Charter amendment	Charter amendment	Charter amendment	Charter amendment	Yes
2	Charter amendment, plus contingent companion ordinance <sup>3</sup>	Charter amendment	Charter amendment	Contingent, companion ordinance by 7-member <sup>4</sup> supermajority	Ordinance by 7-member supermajority	No <sup>5</sup>
3	Ordinance without charter amendment	Ordinance	Ordinance	Ordinance	Ordinance	No
4	No action at this time					

status," adoption of "criteria for protection," creation of "initial list of properties") would be taken by charter amendment or by <sup>1</sup> The table is intended to show, for each option, whether the actions listed in the heading (e.g., creation of "special protected ordinance.

<sup>2</sup> This includes the exceptions to the protected status.

<sup>3</sup> L.e., an ordinance that is adopted at about the same time as the charter amendment ordinance and that by its terms is contingent on voter approval of the charter amendment.

<sup>4</sup> The supermajority requirement could specify a different number of members.

<sup>5</sup> The ordinance could make the list a part of the county code or could provide for the list to be maintained by the Council clerk without including it in the code. The Inventory of High Conservation Value Properties consists of this table and the attached map delineations. For each inventoried property interest, the table identifies the official name of the site, the number of acres included in the inventory, and type of property interest owned by King County. While the table also provides the recording number of the dead(s) by which the inventoried property interest was acquired and the parcel(s) on which the inventoried property interest is located, such information is for reference purposes only and is not intended to delineate the actual boundaries of the inventoried property interest. Such boundaries are delineated on the maps. The inventory was created from King County DNRP property inventory as of 1/2/2008.

Site Name	Acres (Fee)	Acres (Easement)	Fee or Easement	Acquisition Deed Recording Numbers	Parcel Number
Ames Lake Forest	0.00	425.38	easement	20020731002593	17250790
			easement	20020731002593	17250790
	Ì		easement	20020731002593	17250790
	1		easement	20020731002593	17250790
	ĺ		easement	20020731002593	17250790
	ĺ		easement	20020731002593	17250790
	ĺ		easement easement	20020731002593 20020731002593	17250790 18250790
	ĺ		easement	20020731002593	18250790
	ĺ		easement	20020731002593	202507900
	ĺ		easement	20020731002593	202507900
	ĺ		easement	20020731002593	202507900
	ĺ		easement	20021230003439	202507900
	ĺ		easement	20020731002593	202507900
	ĺ		easement	20020731002593	20250790
	ĺ		easement	20020731002593	20250790
	ĺ		easement	20021230003439	20250790
			easement easement	20020731002593 20020731002593	20250790 20250790
			easement	20020731002393	20250790
			easement	20021230003439	20250790
a portion of Auburn Narrows	16.15	0.00	fee	8012220661	17210590-
Natural Area			fee	20001214000844	17210590
Bass Lake Complex Natural Area	92.79	0.00	fee	20021217002675	022006900
			fee	20060331003640	352106901
			fee	20070608002352	352106903
			fee fee	20050808002316 20050808002316	352106908 352106913
Belmondo Reach Natural Area	11.55	0.00	fee	20061213000706	292306900
			fee	20041210000165	29230690
			fee	20010627002091	292306903
			fee	20071231000291	322306900
a portion of Big Spring	0.00	16.79	fee	20041210000165	322306904
Newaukum Creek Natural Area	0.00	16.79	easement	20031112001681	14200690
Newaukum Creek Naturar Area			easement	20051028002893	15200690
•			easement	20060331002471	152006903
			easement	20051114002184	15200690
portion of Black Diamond	426.96	0.00	easement	20060331002471	152006909
Natural Area	120.70	0.00	fee	20060323001809	02210690
			fee	20060323001809	02210690
			fee	20060323001809	03210690
			fee	20060323001809	03210690
			fee fee	20060323001809 20060323001809	032106901 212106900
			fee	20060323001809	352206901
			fee	20060323001809	352206904
	ı		fee fee	20060323001809 20060323001809	352206904 362206901
BN Peninsula Natural Area	26.57	0.00			
	ı		fee fee	20000131001204 20000131001204	222206900 232206900
Bankar Carak Site	146.72	0.00	fee	20000302000941	232206910
Boxley Creek Site	146.72	0.00	fee	20010607000220	252308900
			fee	20010607000220	25230890
			fee	20010607000220	25230890
Carey Creek Natural Area	0.00	9.91	fee	20010607000220	25230890
			easement easement	20030612002851 20030612002851	362306900 362306904
Carnation Marsh Natural Area	67.82	11.85	fee	9303012221	29250790-
			fee	9303012221	29250790
			easement	9812070432	292507902
C	57.70	0.00	easement	9812070432	292507903
Cavanaugh Pond Natural Area	56.72	0.00	fee	7605190586	222205001
			fee	7605190586	232305901 232305918
			fee	7605190586	232305918
Cedar Downs Site	77.97	0.00	fee	9101100628	242305910
ONE		0.00	fee	20010503002074	202206901
Cedar Grove Natural Area	74.92	0.00	fee	20010503002074	202206901
Cedar Grove Road Natural Area	2.59	0.00	fee	7912270645	19230690
			fee	9706300936	712040006
			fee fee	9803021853	712040000
			fee fee	9705281428 9810092129	71204000° 71204000°
	45.87	0.00	fee .	20020308002405	362206912
Cemetery Reach Natural Area			fee	20020308002405	362206912
Cemetery Reach Natural Area			fee	20020419001697	362206912
Cemetery Reach Natural Area			fee	20020308002405	362206913
Cemetery Reach Natural Area			fee	20000912900014	362206913
Cemetery Reach Natural Area				2000001200001	
	70.98	3.09	fee	20000912900014	36220691
	70.98	3.09	fee easement	20071003001492	082507900
Chinook Bend Natural Area  Chinook Bend Natural Area	70.98	3.09	fee easement fee	20071003001492 20000509001356	082507900 092507900
Chinook Bend Natural Area			fee easement fee easement	20071003001492 20000509001356 20020423001642	36220691: 082507900 092507900 14220290*
Chinook Bend Natural Area Christiansen Pond Natural Area	0.00	19.33	fee easement fee easement	20071003001492 20000509001356 20020423001642 8712210733	082507900 092507900 142202901 072606901
Chinook Bend Natural Area Christiansen Pond Natural Area	0.00	19.33	fee easement fee easement fee fee fee	20071003001492 20000509001356 20020423001642 8712210733 8712210733	082507900 092507900 14220290* 072606902 072606904
Chinook Bend Natural Area Christiansen Pond Natural Area	0.00	19.33	fee easement fee easement	20071003001492 20000509001356 20020423001642 8712210733	082507900 092507900 142202900 072606900

					1
Site Name	Acres	Acres	For or Forement	Acquisition Deed	Danael Number
Site Name	(Fee)	(Easement)	Fee or Easement	Recording Numbers	Parcel Numbers
			fee fee	9708292331 9604051526	0726069074 0726069078
			fee	20060609001529	0726069078
			fee	20060609001529	0726069080
			fee	9708292331	0726069081
			fee	9708292331	0726069085
			fee	9708292331	0726069086
			fee	9602010462	0726069099
			fee	9602010462	1226059013
			fee	9602010462	1226059027
			fee	9704210822	1226059069
			fee	9708292331	1226059083
			fee	9708292331	1226059113
			fee	9708292331	1226059123
-			fee fee	9707300646 9602010462	1226059130 1226059184
,			fee	20030408002176	1226059195
portion of Cougar Mountain	2688.45	0.00	icc	20030100002170	1220037173
Regional Wildland Park			fee	9306010865	0523069020
			fee	9105130763	0523069021
			fee	9203190461	0523069023
			fee	9104110422	0523069025
			fee fee	9306010865 9007091442	0523069027 0523069028
			fee	8501150666	0623069005
			fee	9009100286	0623069022
			fee	9108021143	0623069023
			fee .	9304301864	0623069024
			fee	8408301087	0623069040
			fee	9210162229	0623069063
			fee	8610300784 8504261194	2524059001
		1	fee fee	8504261194 20050118001595	2524059003 2524059178
			fee	8404260741	2624059071
1			fee	9312082165	2924069088
			fee	9312082165	2924069108
			fee	9312082165	2924069150
			fee	9312082165	3024069003
			fee	7902210694 8504261194	3024069006
			fee fee	7902210694	3024069011 3024069025
			fee	9312082165	3024069042
·			fee	9001121053	3124069001
			fee	8504261194	3524059001
			fee	9001121053	3524059007
			fee	8504261194	3624059001
			fee	8511210687	3624059009
		1	fee	8511210687	3624059010
		1	fee fee	8511210687 8511210687	3624059011 3624059012
			fee	8511210687	3624059015
			fee	8511210687	3624059016
		l	fee	9501230588	4309700370
			fee	9501230588	4309700390
		l	fee	9501230588	4309700400
			fee	9706031373	4309710070
			fee fee	9706031373 9706031373	4309710080 4309710090
			fee	9501230628	4309710350
			fee	9706031373	4309720130
•			fee	9706031373	4309720140
			fee	9501230631	4309720190
			fee	9101020575	7167200010
			fee	9101020575	7167200030
*			fee	8411200858	7167200110
	420.51	0.00	fee	8411200858	7167200150
Cougar/Squak Corridor	430.74	0.00	c	9705231482	0523069001
			fee fee	9007091442	0523069001
Covington Natural Area	55.84	0.00	100	2001021112	0525007020
mpion catural rated	33.04	0.00	fee	9012280970	7215400810
a portion of Crow Marsh Natural	0.00	99.97			
Area			easement	20021217001016	0621079023
		-	easement	20021217001016	0721079049
Dockton Forest	19.42	0.00			
			fee	20050202001614	2922039002
Dockton Natural Area	26.40	0.00		300000100000	20220220
	20	0.00	fee	20070912000796	2922039003
a portion of Dorre Don Reach	28.51	0.00	6	20040420001073	1522070027
Natural Area			fee	20060629001953 199909160278	1522069026 1522069060
			fee fee	20060224001536	1522069060
			fee	9810081465	1522069081
			fee	6451738	2085200170
			fee	2378787	2085201036
	3.04	0.00	T	1	I
Ellis Creek Natural Area			fee	20061116000571	1535202815
Ellis Creek Natural Area	l		fee	20061115000418	
Ellis Creek Natural Area	1	i	fee	20061116000571	1535202875
Ellis Creek Natural Area			100	20001110000371	2316400265
Ellis Creek Natural Area			fee	20061116000571	
Ellis Creek Natural Area				20061116000571 20061116000571	2316400460
Ellis Creek Natural Area			fee fee fee	20061116000571 20061116000571 20061116000571	2316400460 2316400465
			fee fee	20061116000571 20061116000571	2316400460 2316400465
	38.22	0.00	fee fee fee fee	20061116000571 20061116000571 20061116000571 20061116000571	2316400460 2316400465 2316400470
Evans Creek Natural Area			fee fee fee	20061116000571 20061116000571 20061116000571	2316400460 2316400465 2316400470
Evans Creek Natural Area	38.22 29.84	0.00	fee fee fee fee fee	20061116000571 20061116000571 20061116000571 20061116000571 8612240758	2316400460 2316400465 2316400470 0825069016
Evans Creek Natural Area Evans Crest Natural Area	29.84	0.00	fee fee fee fee	20061116000571 20061116000571 20061116000571 20061116000571	2316400460 2316400465 2316400470 0825069016
Evans Creek Natural Area Evans Crest Natural Area			fee fee fee fee fee	20061116000571 20061116000571 20061116000571 20061116000571 8612240758 20060118000015	2316400460 2316400465 2316400470 0825069016 7430200170
Evans Creek Natural Area Evans Crest Natural Area	29.84	0.00	fee fee fee fee fee fee fee fee	20061116000571 20061116000571 20061116000571 20061116000571 8612240758 20060118000015	2316400460 2316400470 2316400470 0825069010 7430200170
Evans Creek Natural Area Evans Crest Natural Area	29.84	0.00	fee	20061116000571 20061116000571 20061116000571 20061116000571 8612240758 20060118000015 20060104000050 20050825001807	231640046( 231640046; 231640047( 0825069016; 743020017( 092407908; 102407900;
Evans Creek Natural Area  Evans Creek Natural Area  Evans Crest Natural Area  Fall City Natural Area	29.84	0.00	fee	20061116000571 2006111600571 20061116000571 20061116000571 8612240758 20060118000015 20000104000050 20050825001807 20000104000050	2316400460 2316400465 2316400470 0825069016 7430200170 0924079081 1024079008
Evans Creek Natural Area Evans Crest Natural Area	29.84	0.00	fee	20061116000571 20061116000571 20061116000571 20061116000571 8612240758 20060118000015 20050825001807 2000104000050 2000104000050 200010227001895	2316400460 2316400465 2316400470 0825069016 7430200170 0924079081 1024079008 1024079008
Evans Creek Natural Area Evans Crest Natural Area Fall City Natural Area	29.84	29.41	fee	20061116000571 2006111600571 20061116000571 20061116000571 8612240758 20060118000015 20000104000050 20050825001807 20000104000050	2316400460 2316400465 2316400470 0825069016 7430200170 0924079081 1024079008 1024079008
Evans Creek Natural Area Evans Crest Natural Area	29.84	0.00	fee	20061116000571 20061116000571 20061116000571 20061116000571 8612240758 20060118000015 20050825001807 2000104000050 2000104000050 200010227001895	2316400460 2316400470 0825069016 7430200170 0924079081 1024079002 102407903
Evans Creek Natural Area Evans Crest Natural Area Fall City Natural Area	29.84	29.41	fee	20061116000571 20061116000571 20061116000571 20061116000571 8612240758 20060118000015 20060104000050 20050825001807 200001227001805 2001227001805	231640046( 231640047( 0825069016 743020017( 092407908) 1024079009 1024079033 1024079036

Site Name	Acres (Fee)	Acres (Easement)	Fee or Easemen	Acquisition Deed Recording Numbers	Parcel Numbe
			easement	20050930003784	23250790
a portion of Green River Natural	756.67	0.00	easement	20050930003784	23250790
Area			fee	20060822001129	25210590
			fee fee	9509261302 9604020526	25210590 25210590
			fee	9604020526	25210590
	l		fee	9509261302	25210590
	l	ļ	fee fee	9509261302 20060822001129	25210590
		1	fee	9601090958	25210590 26210590
			fee	9509130734	26210590
	ŀ		fee fee	9512291919	26210590
			fee	9601090958 9512291919	26210590 26210590
			fee	9509130734	26210590
k .			fee	9509130734	26210590
			fee fee	9509130734 9710140846	26210590 29210690
			fee	9610091109	29210690
			fee	9508020582	29210690
			fee fee	9710140846 9710140846	29210690 29210690
		İ	fee	9710140846	29210690
			fee	7706171065	30210690
			fee fee	20030909002352	30210690
			fee	9509261302 9509261303	30210690 30210690
			fee	7706171065	30210690
			fee	9509261303	30210690
			fee fee	9507270373 9509261302	30210690 30210690
			fee	9509261303	30210690
			fee	9509261303	30210690
			fee fee	9509261302 9509261302	30210690 30210690
			fee	9507270373	30210690
			fee	9510180830	31210690
			fee fee	9810150733 9512291919	31210690: 35210590
			fee	20030418001018	73277101
Griffin Creek Natural Area	61.55	0.00			
			fee fee	9703200160 9511291280	27250790; 34250790;
			fee	9401121994	342507903
			fee	20011130003820	342507903
			fee fee	20011130003822 20020328002606	342507903 342507903
			fee	20020328002607	34250790
			fee	20031125001407	342507904
			fee fee	20020107001503	342507904
			fee	20011130003759 20070921001138	342507904 342507904
			fee	9511291280	342507904
			fee .	20011130003821	342507904
			fee fee	20030930001410 20031028002252	342507904 342507905
			fee	20020328002607	342507905
			fee	20020328002607	342507905
			fee fee	20011130003822 20060727000892	342507905 342507905
	1		fee	199809181520	342507905
			fee	20031020002418	342507905
	1		fee fee	20020107001502 20011130003819	342507905
	1	İ	fee	20011130003819	342507905 342507905
			fee	20020107001504	342507906
			fee	20020816001817	342507906
		l	fee fee	20020328002608 9511291280	342507906 342507906
			fee	20060727000892	342507906
			fee fee	20011130003815	342507906
	-		fee fee	20011130003815 20011130003836	342507906 342507906
			fee	20011130003822	342507906
			fee	20060322002403	342507908
			fee fee	20060322002403 20051222000632	342507908 342507909
			fee	20070602002280	342507909
atchery Natural Area	24.46	0.00	fee		
nzel Wolf Wetland Natural rea	0.00	115.93	easement	7911061003 9512290553	022406919
spiration Point Natural Area	5.88	0.00	fee		
			fee	20070925000338 20070924001560	252202910 252202910
			fee fee	20070924001560 20070924001560	2522029104 2522029109
and Center Forest	287.92	0.00			2022010
	1		fee	20050202001614	312303902;
		-	fee fee	20050202001614 20050202001614	3623029011 3623029011
			fee	20050202001614	362302901; 362302901;
		-	fee	20050202001614	3623029016
and Center Forest Natural	81.46	0.00	fee	20070814002289	3623029077
ea	01.70	0.00	fee	20070706001969	3123039019
			fee	20040311001458	3123039021
			fee	20040311001458	3123039038
	- 1		fee fee	20050406001386 20050406001386	3123039116
			fee	20050406001386	3123039119 3123039120
1			fee	20050406001386	3123039121
	1		c	20040211001450	
	- 1		fee fee	20040311001458 20050926003379	3123039122 3123039123

Site Name	Acres (Fee)	Acres (Easement)	Fee or Easemen	Acquisition Deed Recording Numbers	Parcel Numbers
a portion of Issaquah Creek	38.18	0.00		Recording Numbers	Farcei Numbers
Natural Area			fee fee	20010102000251 20010102000251	0323069020 0323069021
Jones Reach Natural Area	2.56	0.00	fee	20030227001428	3570200020
Kanaskat Natural Area	170.49	0.00	fee	20021115002436	1121079039
			fee	20050418001738	1121079039
			fee fee	20070615001353 20070112000557	1121079042 1121079043
			fee	20021115000292	1121079044
			fee fee	20031016000181 20021122001961	1121079045 1121079046
			fee	20021230003442	1221079015
			fee fee	20021230003442 20021230003442	1221079018 1221079053
		1	fee	20021230003442	1221079062
, in the second second			fee fee	20021230003442 20061227000973	1221079063 1221079064
			fee fee	20021230003442	1321079005
			fee	20021230003442 20050421001098	1321079031 1421079024
Kathryn C. Lewis Natural Area	10.05	0.00	fee	. 8510080909	1025069027
Landsburg Reach Natural Area	50.14	0.00	fee	20020930003999	2422069023
			fee	20010430001936	2422069023
			fee fee	20060325002453 20000223001400	2422069047 2422069076
•			fee	20020930003999	2422069076
			fee fee	199906090895 199906090895	2422069109 2422069113
			fee	20020930003999	2422069116
			fee fee	199906090895 199906090895	2422069120 2422069121
Little Soos Creek Wetlands Natural Area	7.25	0.00			
Log Cabin Reach Natural Area	118.20	0.00	fee	9712171715	3022069006
			fee fee	20031218001559 20031218001559	2223069053 2223069054
			fee	20031218001559	2223069055
			fee fee	20031218001560 20031218001559	2223069056 2223069057
Lower Bear Creek Natural Area	11.39	0.00	fee	20031218001559	2223069058
Lower Lions Reach Natural			fee fee	20030923002627 199812292095	3126069016 3126069038
Area	2.25	0.00	fee	20030915001592	3223069034
Lower Newaukum Creek	30.01	0.00	fee	20030915001592	3223069115
Natural Area			fee	20060919000298	3321069033
			fee fee	20060919000298 20060919000298	3321069034 3321069042
			fee fee	20060919000298 20060919000298	3321069043
Lower Peterson Creek Corridor	66.64	0.00	ice	20000919000298	3321069044
Natural Area			fee fee	20000315001600 20011011000415	0922069014 0922069151
Manzanita Natural Arca	2.03	0.00	fee	20000315001600	0922069152
	2.03	0.00	fee	20070912002057	8550000650
Marjorie R. Stanley Natural	17.61	0.00	fee	20070912002057	8550000655
Area portion of Maury Island Marine	269.63		fee	20050202001614	0722039122
Park			fee fee	9409140817 9409140817	2122039031
			fee	9409140817	2222039026 2222039032
			fee fee	9409140817 9409140817	2222039033 2822039030
May Valley 164th Natural Area	3.66	0.00	fee	20001228001137	
Aiddle Bear Creek Natural	66.05	25.06	fee	20020520002456	0638100003 5229300004
Area	66.05	25.00	fee	9510061397	0625100115
			fee fee	9610010933 9601050622	0625100116 0625100210
			fee	9512080737	0625100215
			fee easement	9505010721 9604261830	1726069012 2026069008
			fee -	9801120655	3026069103
	-		fee fee	20030806002881 9711070621	3026069103 3026069104
			fee "	20050311001567	7273100080
Aiddle Evans Creek Natural		38.29	fee	8906200220	7701961400
rea			easement easement	20010618000042 20010618000042	1525069066 1525069097
Iiddle Fork Snoqualmie atural Area	644.47	0.00			
	- 1		fee fee	9606282497 9604251182	0223099016 0223099017
	ļ		fee fee	9603151370 20010420001747	0223099018 0223099019
ļ	.		fee	20001031002152	1023099005
	1		fee fee	9612201198 9604301827	1023099017 1023099019
			fee	9806303103	1123099018
			fee fee	20021205000700 9701300799	1123099022 1123099024
			fee	20021205000700	1123099025
			fee fee	20000517000751 20000517000751	1123099027 1123099028
			fee	9806303103	1123099029
s. Page 28	ļ	ı	fee	20001031002152	1523099002

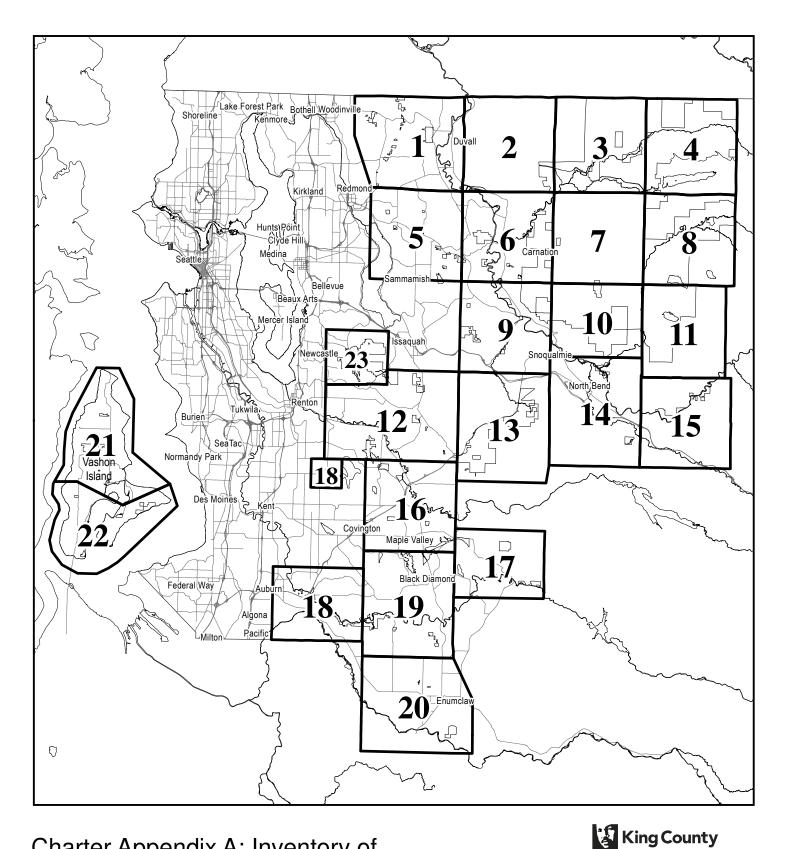
**COW Materials, Page 28** 

	Acres	Acres	<b></b>	Acquisition Deed	B
Site Name	(Fee)	(Easement)	Fee or Easement		Parcel Numbers
			fee fee	20001031002152 20001031002152	1623099003 1623099009
			fee	20001031002152	172309900
Middle Issaquah Creek Natural	13.90	0.00	6	20040521002400	222306901
Area			fee fee	20060531003499 20060531003320	2223069076
			fee	20060531003320	222306907
Mitchell Hill Connector Forest	426.00	0.00			
			fee fee	20000328001168 20000328001168	1924079003 1924079073
			fee	20000328001168	192407907
			fee	20000328001168	1924079080
			fee	20000328001168	192407908
			fee fee	20000328001168 20000328001168	192407908: 192407908
			fee	20000328001168	192407909
•			fee	20000328001168	192407909
			fee	20000328001168	192407909
			fee fee	20000328001168 20000328001168	192407909 192407909
			fee	20000328001168	192407909
7			fee	20000328001168	192407909
			fee	20000328001168	192407909
portion of Moss Lake Natural	318.37	0.00	fee	20001205001900	202407907
Area	310.37	0.00	fee	9009061764	362607900
			fee	9009061764	362607900
			fee	9009061764	362607904
			fee fee	9009061764 9009061764	362607904 362607904
			fee	9009061764	362607904
			fee	9009061764	362607905
			fee	9009061764	362607905
			fee fee	9507190761 9009061764	362607905 362607905
			fee	9009061764	362607905
			fee	9009061764	362607905
			fee	9009061764	362607905
			fee fee	9507190761 9507190761	362607906 362607906
			fee	9009061764	362607906
			fee	9507190761	362607906
Mouth Of Taylor Reach Natural	11.70	0.00		20040204000848	0.42207001
			fee fee	20040206000848 20010119001294	042206901 042206905
			. fee	20010119001294	042206907
			fee	20041028002316	511240006
			fee	20070622001154	511240006
			fec fee	20041028002316 20041028002316	511240006 511240006
			fee	20001101000284	511240007
			fee	20030310002119	511240007
Nach: Pridge Natural Avec	26.06	0.00	fee	20030310002119	511240008
Neely Bridge Natural Area	28.08	0.00	fee	7811210805	222105900
			fee	7811210805	222105901
Neill Point Natural Area	52.19	0.00	fee	7811210805	222105905
Nem Point Natural Area	32.19	0.00	fee	20071017002180	012102900
			fee	20070927001038	012102901
			fee	20071017002180	012102913
			fee fee	20071017002180 20071017002180	012102912 012102913
			fee	20070920000263	
Nowak Natural Area	8.08	0.00			
			fee fee	8712220918 20021230003438	042307900 332407905
Paradise Lake Natural Area	122.66	31.28	100	200212.0005450	332407302
	1		fee	9704111160	052606900
			fee	9704111160	052606900
			easement	9501030978 9510230979	052606901
			fee	9407220689	052606901
	1		fee	20031230001132	052606902
			fee	9704111160	052606902
			easement fee	9509291652 9602221500	052606903 052606903
			fee	9411170762	66263000
			fee	9411170762	662630003
Payadica Vall Nat 1 4	4.73	0.00	fee	9504140968	662630003
Paradise Valley Natural Area	4.72	0.00	fee	20060829001571	072203913
Patterson Creek Natural Area	205.48	0.00			
			fee	19991103000995	
			fee fee	9606040260 9605091516	
			fee	9606040260	
	1		fee	9606040260	25250690
			fee	9606040260	
			fee	9606040260	l .
			fee fee	9606040260 20050224002094	
			fee	9605091516	1
			fee	9605091516	1
			fee	9510161134	1
			fee	9712011870	
Peterson Lake Natural Area	144.89	0.00	fee	20010508001276	01343003
			fee	9606101883	Ł
Din Daint No	(62	0.60	fee	20060124000988	052206903
Piner Point Natural Area	6.82	0.00	fee	20051024002087	617580000
					1 0500000
			fee	20051024002087	617580000
			1	20051024002087 20051024002087 20051024002087	61758000

Site Name	Acres (Fee)	Acres (Easement)	Fee or Easement	Acquisition Deed Recording Numbers	Parcel Numbers
Site Name	(ree)	(Easement)	fee	20051024002087	6175800113
			fee	20070925001647	6175800203
			fee fee	20070925001647 20070925001647	6175800240 6175800875
			fee	20070925001647	6175800880
portion of Pinnacle Peak Park	227.77	0.00	e	20080102001470	0119069002
			fee fee	20080102001470	0119069029
			fee	20080102001471	0119069030
			fee fee	8806060137 20010607000268	3120079063 3120079083
			fee	20010607000268	362006901
			fee	20010607000268 9210162231	362006901 362006904
Porter Levee Natural Area	55.80	0.00	fee	9210102231	302000904
			fee	9902251838	162105902
			fee	9902251838	212105900
			fee fee	9806292082 9810272347	212105900 212105900
Raab's Lagoon Natural Area	9.55	0.00			
			fee fee	20071231001749 20071217001523	162203900 387440010
Raging River Natural Area	50.88	0.00	160	20071217001323	367440010
			fee	20001006001274	272407902
			fee	20001006001274 20001006001274	272407902 282407902
			fee fee	20001006001274	282407902
Ravenhill Open Space	25.68	0.00			
			fee fee	20010322000987 20010322000987	716760024 716760025
Ravensdale Retreat Natural	137.97	0.00	100		7.0700023
Area	*		fee	20021227001875	312207900
			fee fee	20021227001875 20021227001875	312207901 312207901
			fee	20021227001875	312207901
			fee	20021227001875	312207902
			fee	20030630005541 20030630005541	312207903 362206906
			fee fee	20030630005541	362206903
Ricardi Reach Natural Area	9.61	0.00			
			fee	20020319001935	242305905 242305910
			fee fee	7701120493 9812312323	242305910
Ring Hill Forest	320.52	0.00			
			fee	9708150996	152606900
			fee fee	9708150996 9708150996	152606900 152606900
			fee	9708150996	152606900
			fee	9708150996	152606900
			fee fee	9708150996 9806032269	152606901 152606901
			fee	9806032269	152606901
			fee	9806032269	152606904
			fee fee	9708150996 9708150996	152606905 152606913
			fee	9708150996	152606913
			fee	9708150996	152606912
			fee fee	9708150996 9708150996	152606912 152606912
			fee	9806032269	152606912
		ļ	fee	9806032269	152606913
a portion of Rock Creek Natural	86.26	0.00	fee	9801201757	222206900
Area			fee	9503241294	222206900
			fee	9608302189	222206903
			fee	9606280761 9806021208	26220690 26220690
Shadow Lake Natural Area	0.00	59.21	fee	9806021208	20220090.
			easement	20050630003056	
Shinglamill Court No. 1 4	0.00	45.66	easement	20061018002513	182206900
Shinglemill Creek Natural Area	0.00	45.00	easement	20070907001299	192303902
	Acres	Acres		sement/Acquisition Dec	d Recording
Site Name	(Fee)	(Easement)	ree of La	Numbers/Parcel Numb	
Snoqualmie Forest	0.00	90476.03	easement (all) - R	ecording # 20041214002	392 (all). Parcels:
	,			4089001, 0125089001, 0	
				4079001, 0224089001, 0	
				5099009, 02260 <b>89</b> 001, 0 4099001, 0325089001, 0	
				4089001, 0424099001, 0	
				6099001, 0426099017, 0	
				5089001, 0525099001, 0 5089001, 0625099001, 0	
			0626099001, 072	4089001, 0724099001, 0	725089001,
	l			6099001, 0824089001, 0 5089013, 0826099001, 0	
	1			5089013, 0826099001, 0 4099001, 0924099016, 0	
			0925099001, 092	6089001, 0926099001, 1	024089001,
	1	-		4099004, 1024099013, 1	
	,			5089001, 1025089005, 1 6089001, 1026099001, 1	
	1	1		5089001, 1026099001, 1	126089001,
		1			
			1126099001, 112	6099013, 1224079001, 1	
			1126099001, 112 1225079001, 122	5079011, 1225089001, 1	225089003,
			1126099001, 112 1225079001, 122 1225089010, 122 1226099009, 132		225089003, 226099001,

Site Name	Acres (Fee)	Acres (Easement)	Fee or Easement	Acquisition Deed Recording Numbers	Parcel Numbers
SRC Hame	(100)	(Lasement)		089001, 1425099001, 1-	
				099001, 1524089001, 1	
				089001, 1526099001, 1	
				089001, 1625099001, 1	
				089001, 1724099001, 1 099001, 1824089001, 1	
				099001, 1826099005, 1	
1				099001, 1926099001, 2	
				099001, 2026099001, 2 089001, 2125099001, 2	
				089001, 2125089001, 2 089001, 2225089001, 2	
				099001, 2226099009, 2	
				079002, 2325089001, 2	
				079001, 2425079005, 2 099005, 2426099009, 2	
		1		079001, 2526089001, 2	
				089002, 2626089003, 2	
		1		089013, 2725089001, 2	
				089001, 2825099001, 2 089001, 2925099001, 2	
				089001, 3025099001, 3	
			3026089001, 3026	089006, 3026099001, 3	125089001,
				089001, 3126099001, 3	
				089001, 3226089013, 3	
				089001, 3425089001, 3 089008, 3426089011, 3	
				089001, 3526089001, 3	
				089001, 3625089009, 3	
	Acres	Acres		Acquisition Deed	
Site Name	(Fee)	(Easement)	Fee or Easement		Parcel Numbers
oos Creek 140th Open Space	15.85	0.00		9	İ
			fee	9712220851	370500017
pring Lake/Lake Desire Park	386.24	0.00	fon	0012240445	042204000
			fee fee	9012240445 9012240445	062206905 302306901
	1	1	fee	9012240445	312306901
			fee	20011105000568	312306901
			fee	9012240445	312306901
	1		fee fee	9012240445 9012240445	312306902 312306902
			fee	9012240445	312306902
			fee	9012240445	312306902
			fee	9012240445	
			fee	9701290955	312306902
		1	fee fee	9012240445 9401142082	312306903 312306903
•			fee	9202100408	362305902
			fee	199202041026	362305902
			fee	9103060340	362305904
			fee	9101090226	362305909
			fee fee	9202100408 9012240445	362305911 793760032
			fee	9012240445	793760083
			fee	9012240445	793760087
			fee	9401142082	793780000
			fee	9401142082	
			fee fee	9401142082 9401142082	
			fee	9012240445	793780011
			fee	9012240445	793780012
quak Mt/Tiger Mt Corridor	265.90	0.00			
			fee fee	9007091442 20000413001131	032306901
			fee	9606212047	
			fee	9202251577	
		1	fee	8905080988	
	ļ		fee	9606212047	102306905
itillwater Natural Area	45.39	101.38	e	0410131535	21240000
			fee fee	9410121535 9402182065	
			fee	9402182065	
			easement	9402182066	
			easement	9402182066	1
	L		easement	9402182066	322607903
Sugarloaf Mountain Forest	284.28	0.00	F	20010102000220	242207000
			fee fee	20010102000330 20010102000330	
			fee	20010102000330	
			fee	20010102000330	342207908
			fee	20010102000330	
			fee fee	20010102000330 20010102000330	
			fee	20010102000330	
			fee	20010102000330	
			fee	20010102000330	342207908
			fee	20010102000330	
			fee fee	20010102000330 20010102000330	
Taylor Mountain Forest	1844.51	0.00	100	20010102000330	37-20790
,			fee	9710101069	052207900
			fee	9710101069	05220790
			fee	199911121764	
			fee fee	20031231000677	
			fee	20020102002075	
			fee	20020521002187	
			fee	9710101069	312307900
			fee	9710101069	
			fee	9710101069	
			fee fee	20010918000268 9710101069	
		1	fee	9710101069	
			fee	9710101069	
	i	1	fee	9710101069	
					1
Three Forks Natural Area	267.42	0.00			
Three Forks Natural Area	267.42	0.00	fee fee	9611070455 9009130667	
Three Forks Natural Area	267.42	0.00	fee fee fee	9611070455 9009130663 8810120739	32240890

	Acres	Acres		Acquisition Deed	
Site Name	(Fee)	(Easement)	Fee or Easement	Recording Numbers	Parcel Numbers
			fee	9404151411	332408903
			fee	9707310459	332408903
			fee	9408310922	332408903
			fee	9410131120	332408903
			fee	9411231904	332408903
			fee	9403211582	332408904
			fee	9403021764 9403021764	332408904
			fee fee	9812112657	332408904 332408905
			fee	9206080603	342408900
			fee	9206080603	342408900
			fee	8805110850	342408901
			fee	0000000000	342408901
			fee	9008170662	342408902
			fee	9006290906	342408902
			fee	8012220660	342408903
			fee	20001228000803	342408907
			fee	9611070455	342408907
			fee	8910131380	342408909
			fee	8012220660	342408910
			fee	9308202064	342408911
i			fee	9405271544	342408911
			fee	9804010866	342408912
portion of Tollgate Farm	161.23	0.00	· .	20021220002464	052208000
			fee	20021230003464	052308900 052308901
		ļ	fee fee	20021230003464	052308901
			fee fee	20021230003464 20021230003464	052308901
		1		20021230003464 20021230003464	052308901
olt River Natural Area	263.92	0.00	fee	20021230003404	0.5000,011
on Mitter framed Mica	203.72	0.00	fee	20041214002391	012507900
			fee	20041214002391	112507901
		1	fee	20060818000252	112507902
		l	fee	20060317002434	112507904
			fee	991021000293	112507904
			fee	20060317002434	112507905
			fee	20060818000252	112507906
			fee	9310061053	112507906
			fee	9310061053	112507907
			fee	20060818000252	112507907
		1	fee	20060818000252	112507907
					112507907
			fee	20060818000252 20060818000252	112507908
		l	fee		142507901
			fee	20020725002223	1
			fee	9905141848	142507901
			fee	20031027000767	142507903
			fee	20030819002189	142507903
			fee	20031231000336	142507903
			fee	20031202001534	142507903
			fee	20020628000898	142507903
			fee	20020930004048	142507904
			fee	20040114001712	142507904
			fee	20031010001241	142507904
		1	fee	19991222001463	142507905
			fee	20021212001814	142507905
			fee	991021000293	142507905
pper Bear Creek Natural Area	21.56	15.99		0000051044	08260600
		1	easement	9606051044	
			fee	199105221371	08260690
		1	easement	9606050592	08260690
	1	1	fee	9508170517	
			easement	9808071438	
		1	fee	9603250611	08260691
			easement	9606121519	
			fee	9508170517	
			fee	9705011108	
			fee	9805182363	
			fee	9704180334	
			fee	20050421002256	
			fee	20050421002256	172606910
Jpper Raging River Forest	0.00	2723.74	easement	20010813001364	10230790
	l	1	easement	20010813001364	
	1	1	easement	20010813001364	
	1	1	easement	20010813001364	
		1	easement	20010813001364	
	1 3		easement	20010813001364	
	j j		easement	20010813001364	
	1	1	easement	20010813001364	
		1	easement	20010813001364	
			easement	20010813001364	1
			easement	20010813001364	
			easement	20010813001364	i .
			easement	20010813001364	
			easement	20010813001364	
			easement	20010813001364	1
		0.00			
Wetland 14 Natural Area	40.53	0.00	1		
			fee	9804152030	30230690
Wetland 14 Natural Area Wetland 79 Natural Area	6.87	0.00	1	9804152030 9811121280	



## Charter Appendix A: Inventory of High Conservation Value Properties Index To Maps

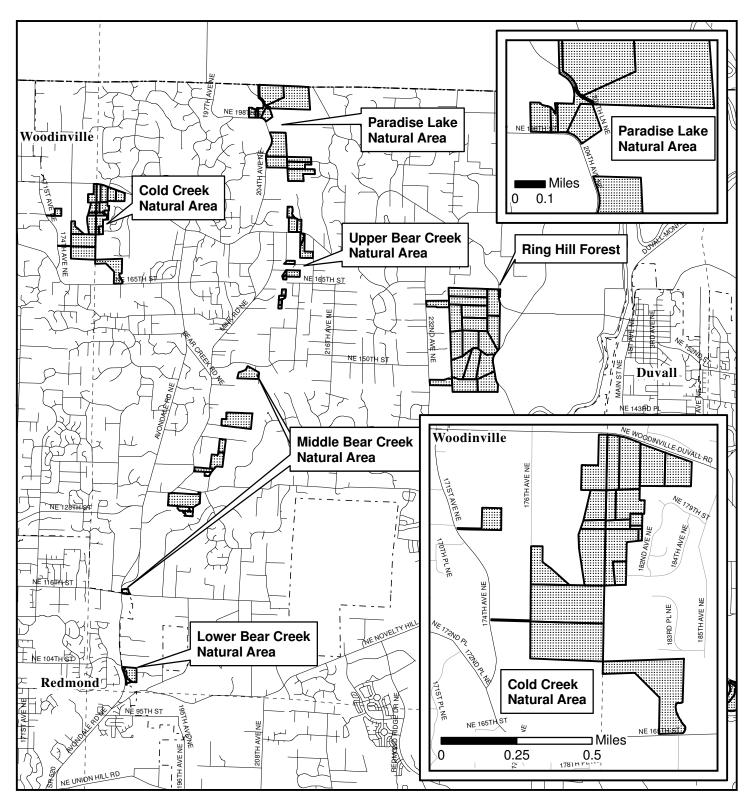
The information included on this map has been compiled by King County staff from a variety of sources and is subject to change without notice. King County makes no representations of warranties, express or implied, as to the accuracy, completeness, imeliness, or rights to the use of such information. King County shall not be liable for any general, special, indirect, incidental, or consequential damages including, but not limited to, lost revenues or lost profits resulting from the use or misuse of the information contained on this map. Any sale of this map or information on this map is prohibited 

COW Materials, Page 31 except by written permission of King County.



**GIS CENTER** 

June 10, 2008



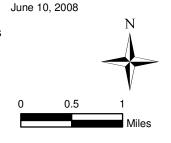
## Charter Appendix A: Inventory of High Conservation Value Properties

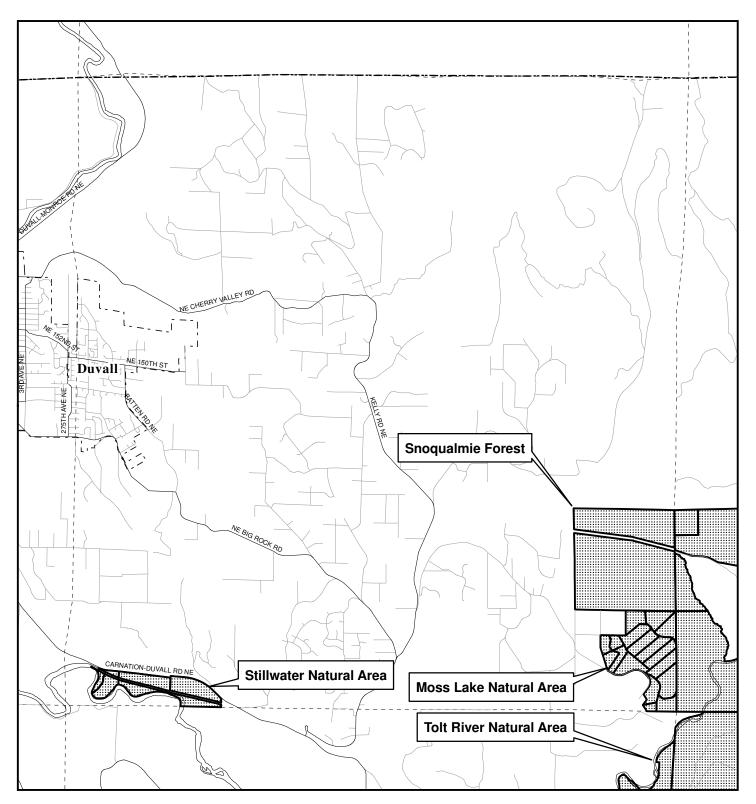
Map 1 - T26-R6

The information included on this map has been compiled by King County staff from a variety of sources and is subject to change without notice. King County makes no representations of warranties, express or implied, as to the accuracy, completeness, timeliness, or rights to the use of such information. King County shall not be liable for any general, special, indirect, incidental, or consequential damages king County snail not be liable for any general, special, induced, including, but not limited to, lost revenues or lost profits resulting from the use or misuse of the information contained on this map. Any sale of this map or information on this map is prohibited COW Materials, Page 32 except by written permission of King County.

High Conservation Value Properties Cities **Township Lines** 







## Charter Appendix A: Inventory of High Conservation Value Properties

Map 2 - T26-R7

The information included on this map has been compiled by King County staff from a variety of sources and is subject to change without notice. King County makes no representations of warranties, express or implied, as to the accuracy, completeness, timeliness, or rights to the use of such information. King County shall not be liable for any general, special, indirect, incidental, or consequential damages including, but not limited to, lost revenues or lost profits resulting from the use or misuse of the information contained on this map. Any sale of this map or information on this map is prohibited except by written permission of King County.

High Conservation Value Properties

----- Cities

----- Township Lines

**COW Materials, Page 33** 

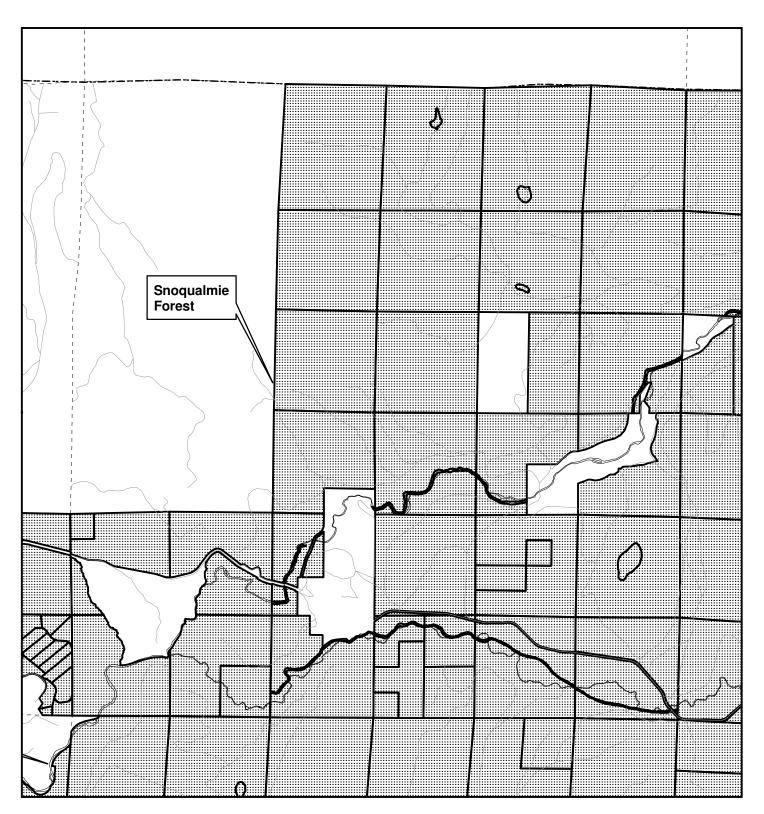
## King County GIS CENTER

June 10, 2008

N

0 0.5 1

Miles



## Charter Appendix A: Inventory of High Conservation Value Properties

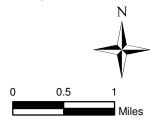
Map3 - T26-R8 Cities The information included on this map has been compiled by King County staff from a variety of sources **Township Lines** 

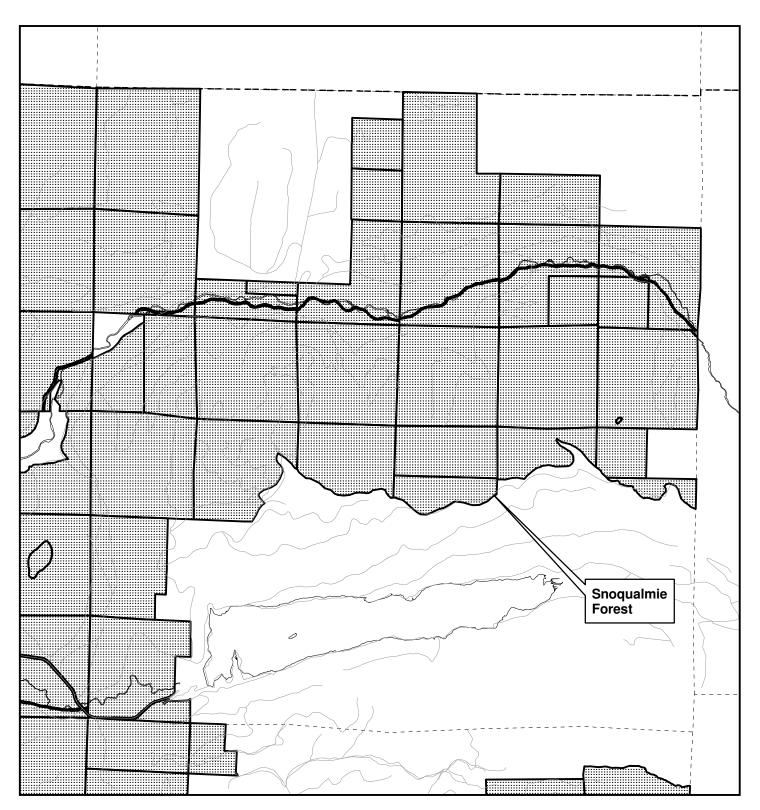
and is subject to change without notice. King County makes no representations of warranties, express or implied, as to the accuracy, completeness, timeliness, or rights to the use of such information. King County shall not be liable for any general, special, indirect, incidental, or consequential damages including, but not limited to, lost revenues or lost profits resulting from the use or misuse of the information contained on this map. Any sale of this map or information on this map is prohibited except by written permission of King County.

High Conservation Value Properties **COW Materials, Page 34** 



June 10, 2008





## Charter Appendix A: Inventory of High Conservation Value Properties

Map 4 - T26-R9

The information included on this map has been compiled by King County staff from a variety of sources and is subject to change without notice. King County makes no representations of warranties, express or implied, as to the accuracy, completeness, timeliness, or rights to the use of such information. King County shall not be liable for any general, special, indirect, incidental, or consequential damages including, but not limited to, lost revenues or lost profits resulting from the use or misuse of the information contained on this map. Any sale of this map or information on this map is prohibited except by written permission of King County.

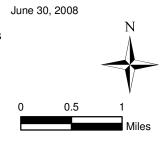
High Conservation Value Properties

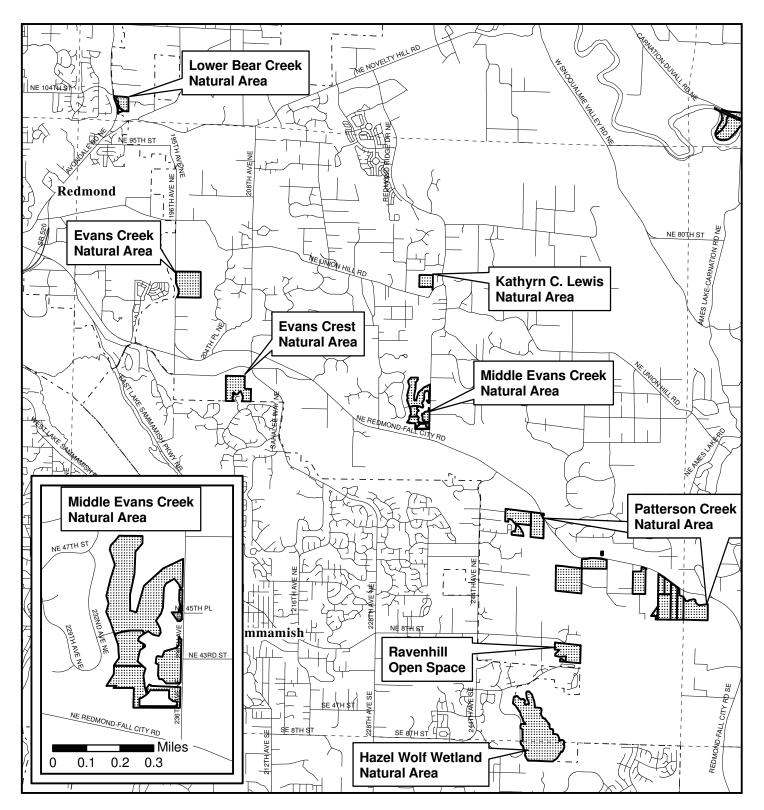
Cities

Township Lines

**COW Materials, Page 35** 







## Charter Appendix A: Inventory of High Conservation Value Properties

Map 5 - T25-R6

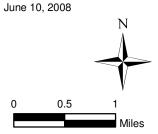
High Conservation Value

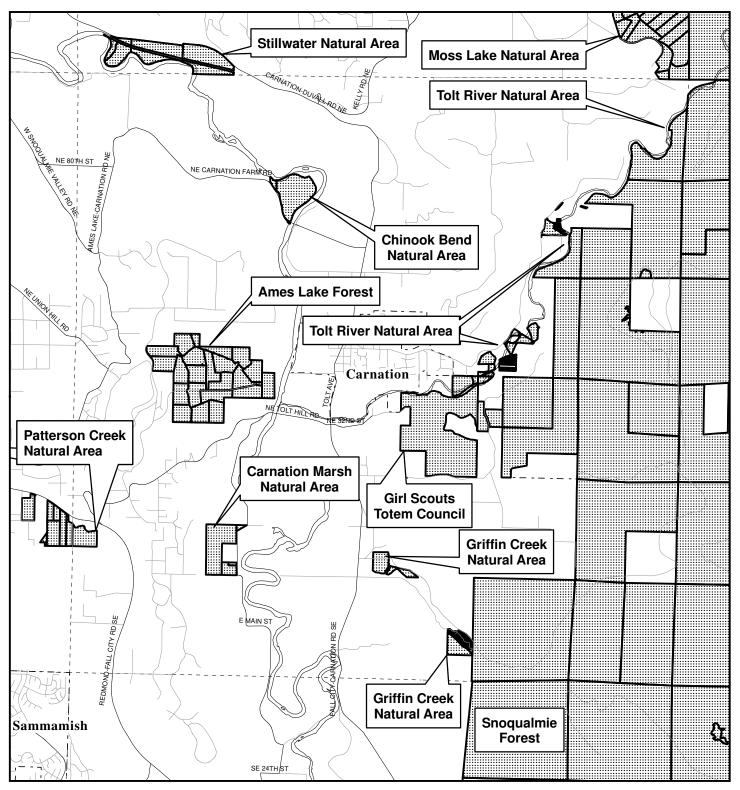
The information included on this map has been compiled by King County staff from a variety of sources and is subject to change without notice. King County makes no representations of warranties, express or implied, as to the accuracy, completeness, inreliness, or rights to the use of such information. King County shall not be liable for any general, special, indirect, incidental, or consequential damages including, but not limited to, lost revenues or lost profits resulting from the use or misuse of the information contained on this map. Any sale of this map or information on this map is prohibited 

COW Materials, Page 36 except by written permission of King County.

High Conservation Value Properties
Cities
Township Lines







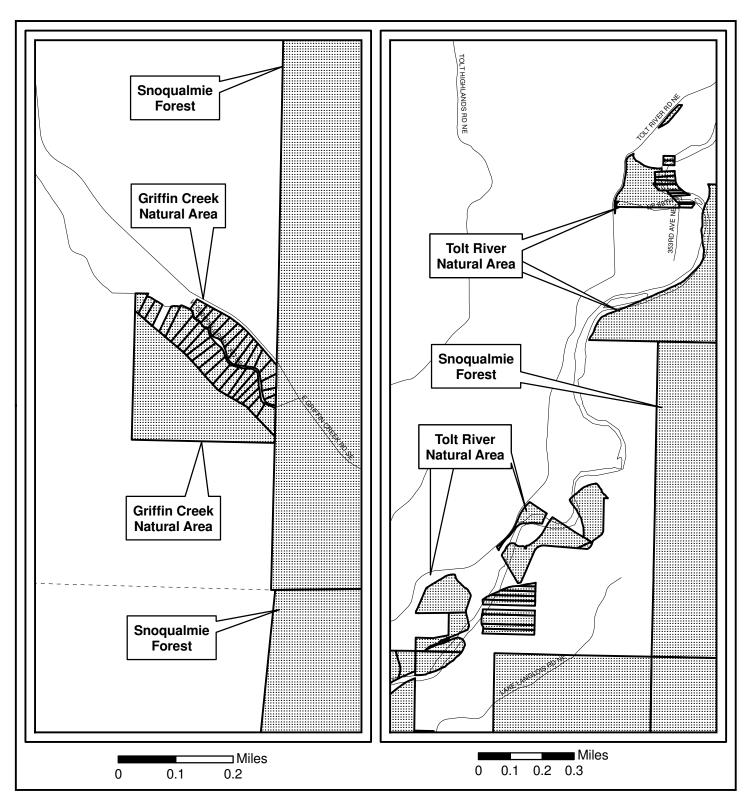
Map 6 - T25-R7

The information included on this map has been compiled by King County staff from a variety of sources and is subject to change without notice. King County makes no representations of warranties, express or implied, as to the accuracy, completeness, timeliness, or rights to the use of such information. King County shall not be liable for any general, special, indirect, incidental, or consequential damages king County snail not be liable for any general, special, including, but not limited to, lost revenues or lost profits resulting from the use or misuse of the information contained on this map. Any sale of this map or information on this map is prohibited COW Materials, Page 37 except by written permission of King County.

High Conservation Value Properties Cities Township Lines



June 10, 2008 0.5



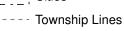


June 10, 2008

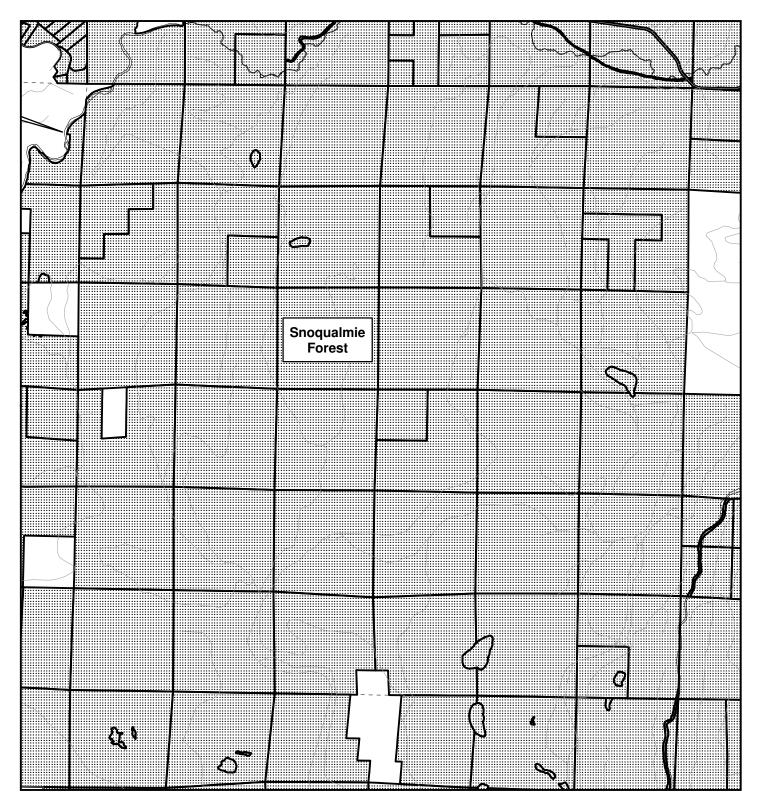


High Conservation Value Properties Cities

The information included on this map has been compiled by King County staff from a variety of sources and is subject to change without notice. King County makes no representations of warranties, express or implied, as to the accuracy, completeness, timeliness, or rights to the use of such information. King County shall not be liable for any general, special, indirect, incidental, or consequential damages king County snail not be liable for any general, special, including, but not limited to, lost revenues or lost profits resulting from the use or misuse of the information contained on this map. Any sale of this map or information on this map is prohibited COW Materials, Page 38 except by written permission of King County.







Map 7 - T25-R8

High Conservation Value Properties

The information included on this map has been compiled by King County staff from a variety of sources and is subject to change without notice. King County makes no representations of warranties, express or implied, as to the accuracy, completeness, timeliness, or rights to the use of such information. King County shall not be liable for any general, special, indirect, incidental, or consequential damages including, but not limited to, lost revenues or lost profits resulting from the use or misuse of the information contained on this map. Any sale of this map or information on this map is prohibited except by written permission of King County.

· · · · Cities · · · · Township Lines

**COW Materials, Page 39** 

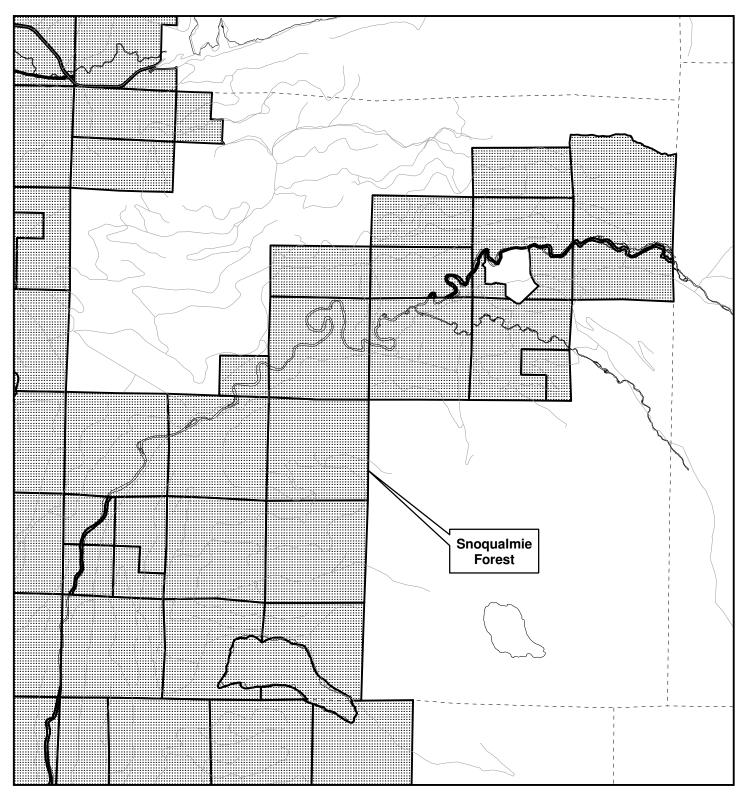


June 10, 2008

N

0 0.5 1

Miles



Map 8 - T25-R9

The information included on this map has been compiled by King County staff from a variety of sources and is subject to change without notice. King County makes no representations of warranties, express or implied, as to the accuracy, completeness, timeliness, or rights to the use of such information. King County shall not be liable for any general, special, indirect, incidental, or consequential damages including, but not limited to, lost revenues or lost profits resulting from the use or misuse of the information contained on this map. Any sale of this map or information on this map is prohibited except by written permission of King County.

High Conservation Value Properties

Cities

Township Lines

**COW Materials, Page 40** 

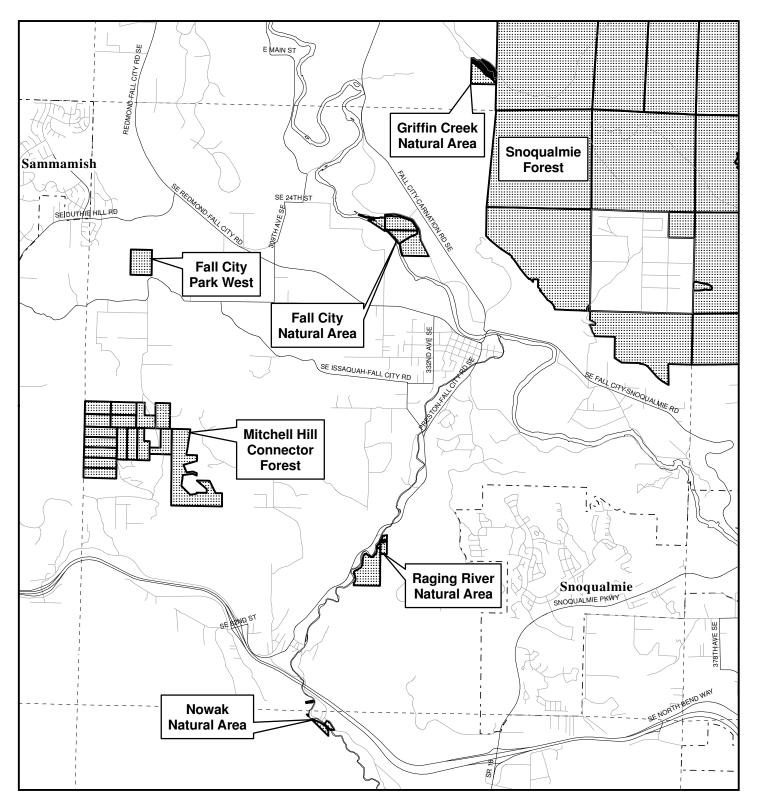


June 30, 2008

N

0 0.5 1

Miles



Map 9 - T24-R7

The information included on this map has been compiled by King County staff from a variety of sources and is subject to change without notice. King County makes no representations of warranties, express or implied, as to the accuracy, completeness, timeliness, or rights to the use of such information. King County shall not be liable for any general, special, indirect, incidental, or consequential damages king County snail not be liable for any general, special, indusor, including, but not limited to, lost revenues or lost profits resulting from the use or misuse of the information contained on this map. Any sale of this map or information on this map is prohibited

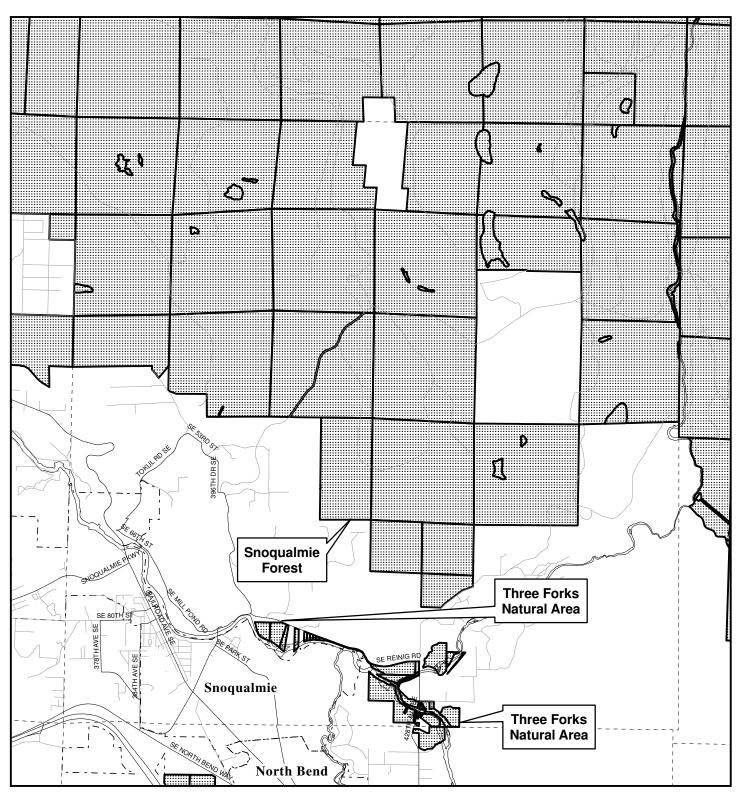
COW Materials, Page 41 except by written permission of King County.

High Conservation Value Properties Cities Township Lines



June 10, 2008

0.5



Map 10 - T24-R8

The information included on this map has been compiled by King County staff from a variety of sources and is subject to change without notice. King County makes no representations of warranties, express or implied, as to the accuracy, completeness, timeliness, or rights to the use of such information. King County shall not be liable for any general, special, indirect, incidental, or consequential damages including, but not limited to, lost revenues or lost profits resulting from the use or misuse of the information contained on this map. Any sale of this map or information on this map is prohibited except by written permission of King County.

High Conservation Value Properties
Cities
Township Lines

**COW Materials, Page 42** 

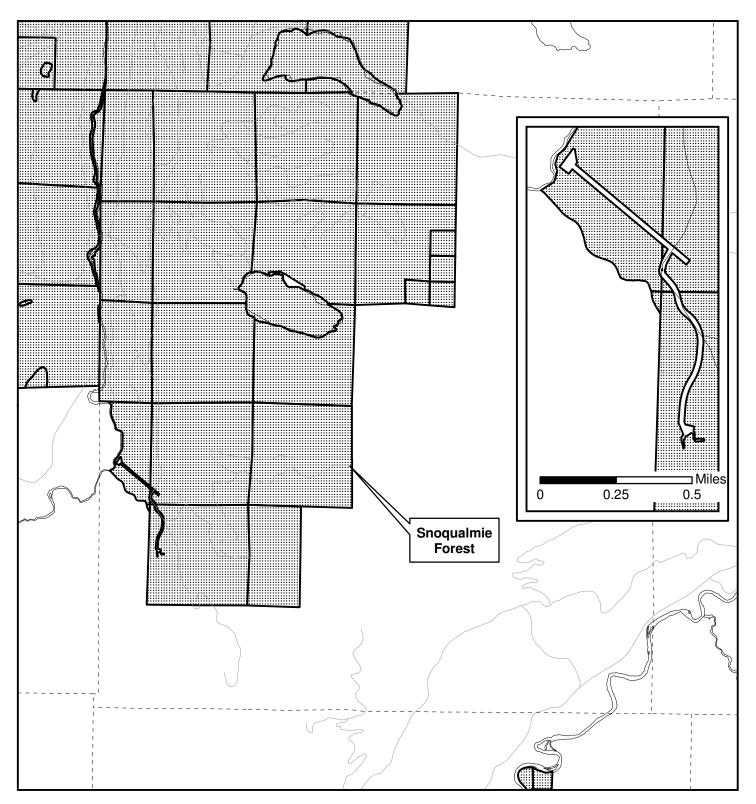


June 30, 2008

N

0 0.5 1

Miles



Map 11 - T24-R9

The information included on this map has been compiled by King County staff from a variety of sources and is subject to change without notice. King County makes no representations of warranties, express or implied, as to the accuracy, completeness, timeliness, or rights to the use of such information. King County shall not be liable for any general, special, indirect, incidental, or consequential damages including, but not limited to, lost revenues or lost profits resulting from the use or misuse of the information contained on this map. Any sale of this map or information on this map is prohibited COW Maexecpt by written permission of King County.

High Conservation Value Properties

- | Cities

- - Township Lines

**COW Materials, Page 43** 

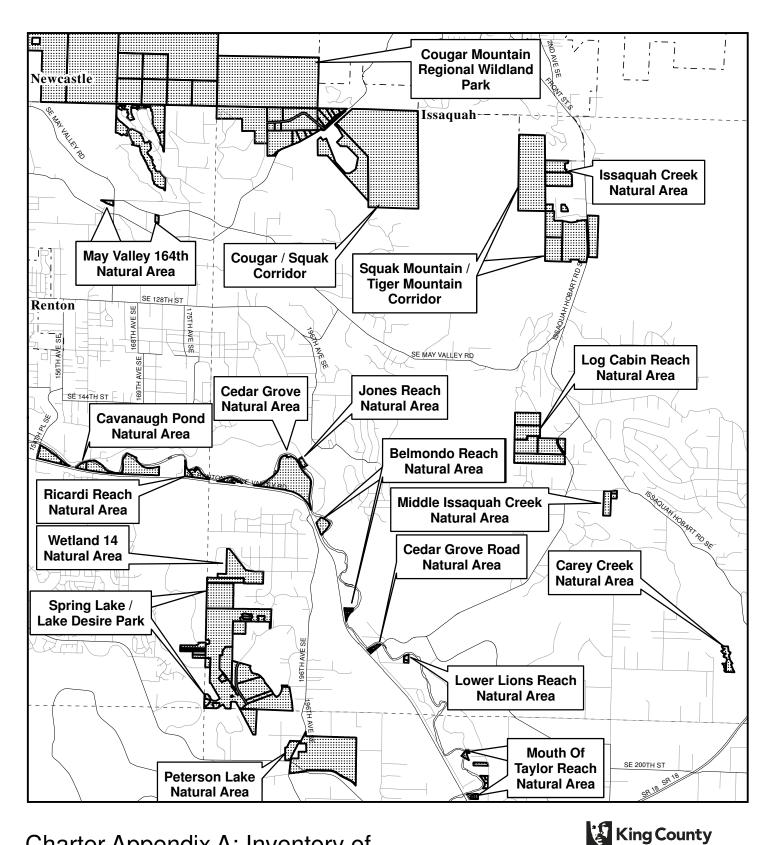


June 30, 2008

N

0 0.5 1

Miles



High Conservation Value Properties

Cotties

Township Lines

0

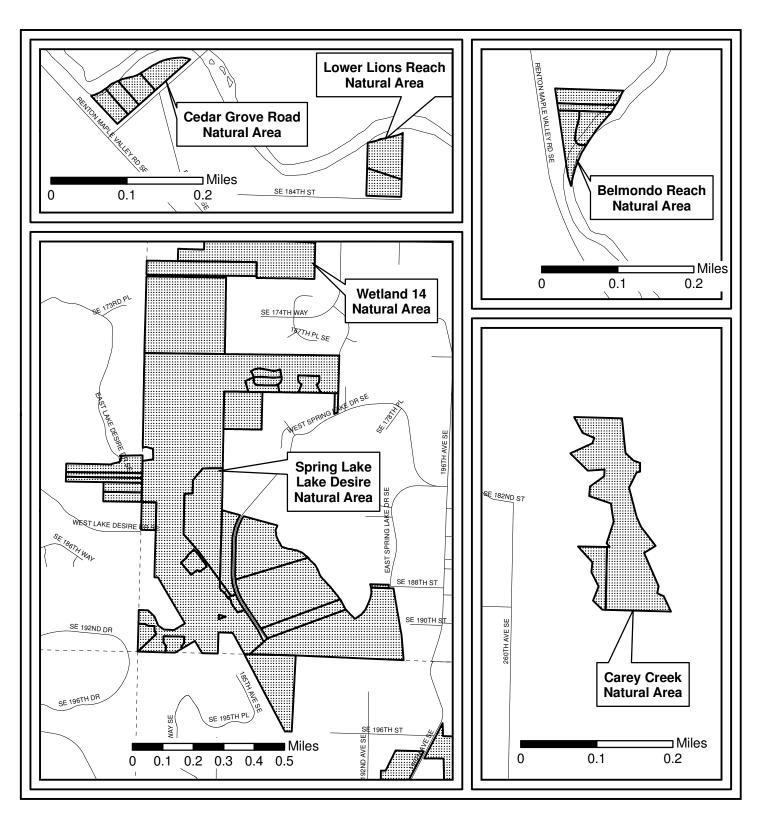
June 10, 2008

0 0.5 1 Miles

**GIS CENTER** 

Map 12 - T23-R6

The information included on this map has been compiled by King County staff from a variety of sources and is subject to change without notice. King County makes no representations of warranties, express or implied, as to the accuracy, completeness, timeliness, or rights to the use of such information. King County shall not be liable for any general, special, indirect, incidental, or consequential damages including, but not limited to, lost revenues or lost profits resulting from the use or misuse of the information contained on this map. Any sale of this map or information on this map is prohibited cow Materials, Page 44 except by written permission of King County.





June 10, 2008

Map 12A - T23-R6 Zoom

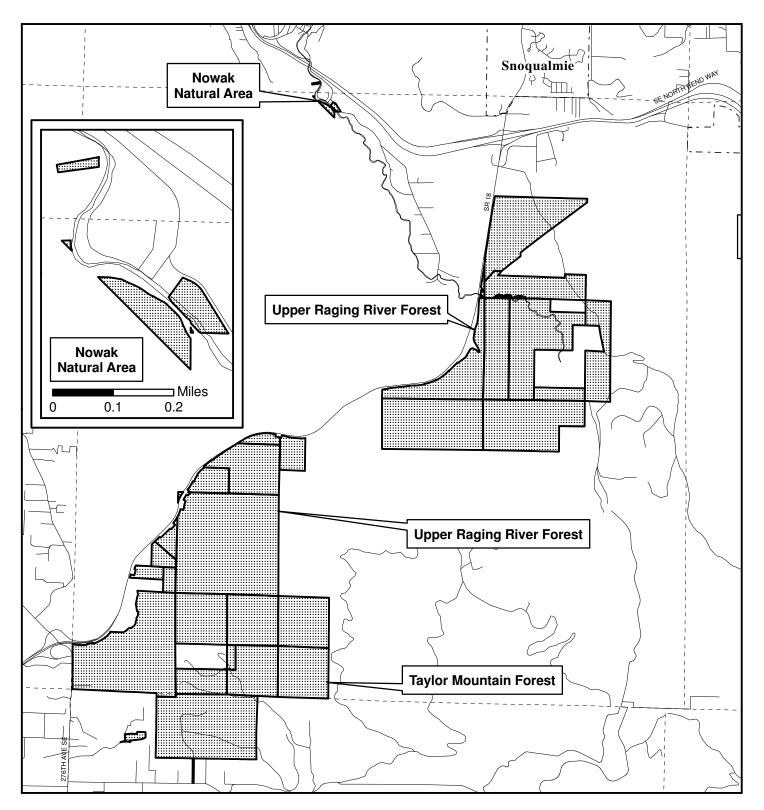
High Conservation Value Properties Cities

The information included on this map has been compiled by King County staff from a variety of sources and is subject to change without notice. King County makes no representations of warranties, express or implied, as to the accuracy, completeness, timeliness, or rights to the use of such information. King County shall not be liable for any general, special, indirect, incidental, or consequential damages king County snail not be liable for any general, special, included, not be liable to any general, special, including, but not limited to, lost revenues or lost profits resulting from the use or misuse of the information contained on this map. Any sale of this map or information on this map is prohibited

COW Materials, Page 45 except by written permission of King County.

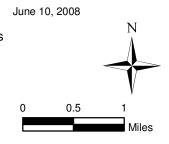
-- Township Lines



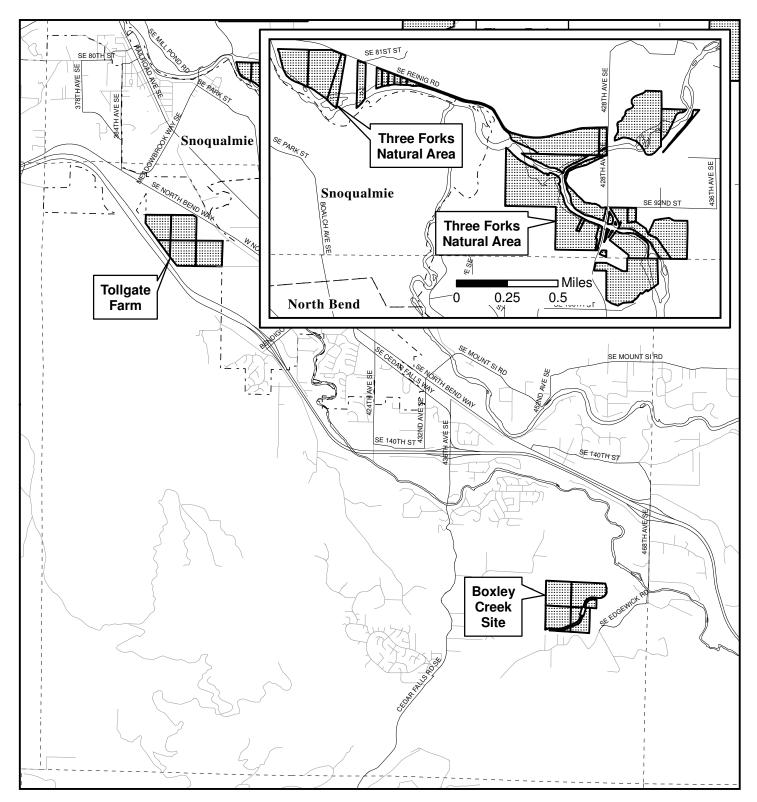


Map 13 - T23-R7 High Conservation Value Properties Cities The information included on this map has been compiled by King County staff from a variety of sources and is subject to change without notice. King County makes no representations of warranties, express or implied, as to the accuracy, completeness, timeliness, or rights to the use of such information. Township Lines King County shall not be liable for any general, special, indirect, incidental, or consequential damages including, but not limited to, lost revenues or lost profits resulting from the use or misuse of the information contained on this map. Any sale of this map or information on this map is prohibited **COW Materials, Page 46** 





except by written permission of King County.



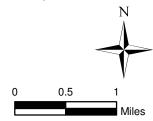
Map 14 - T23-R8

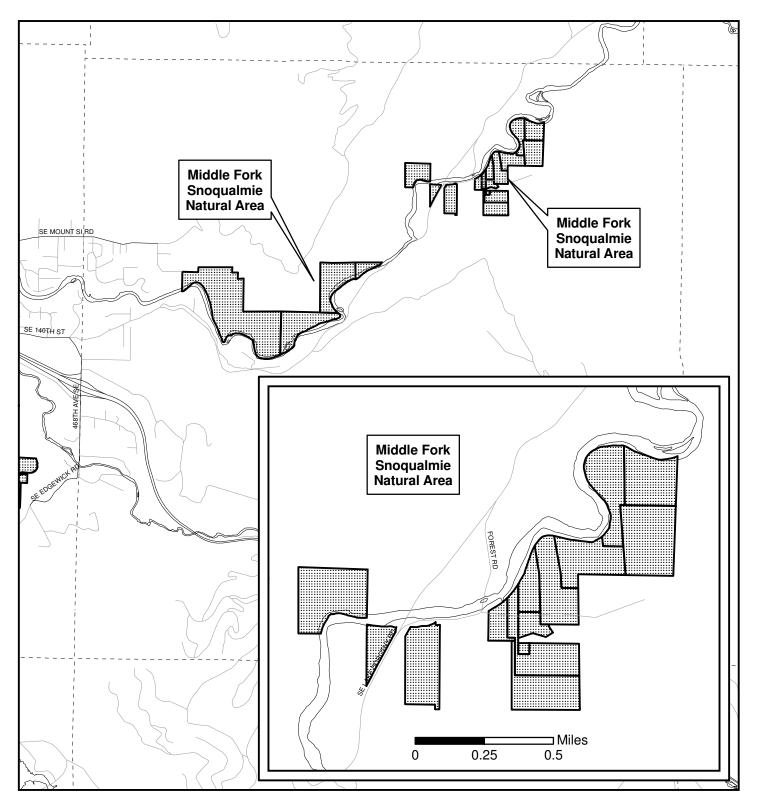
The information included on this map has been compiled by King County staff from a variety of sources and is subject to change without notice. King County makes no representations of warranties, express or implied, as to the accuracy, completeness, timeliness, or rights to the use of such information. King County shall not be liable for any general, special, indirect, incidental, or consequential damages king County snail not be liable for any general, special, including, but not limited to, lost revenues or lost profits resulting from the use or misuse of the information contained on this map. Any sale of this map or information on this map is prohibited COW Materials, Page 47 except by written permission of King County.

High Conservation Value Properties Cities **Township Lines** 



June 10, 2008





Map 15 - T23-R9

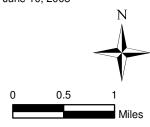
The information included on this map has been compiled by King County staff from a variety of sources and is subject to change without notice. King County makes no representations of warranties, express or implied, as to the accuracy, completeness, timeliness, or rights to the use of such information. King County shall not be liable for any general, special, indirect, incidental, or consequential damages including, but not limited to, lost revenues or lost profits resulting from the use or misuse of the information contained on this map. Any sale of this map or information on this map is prohibited except by written permission of King County.

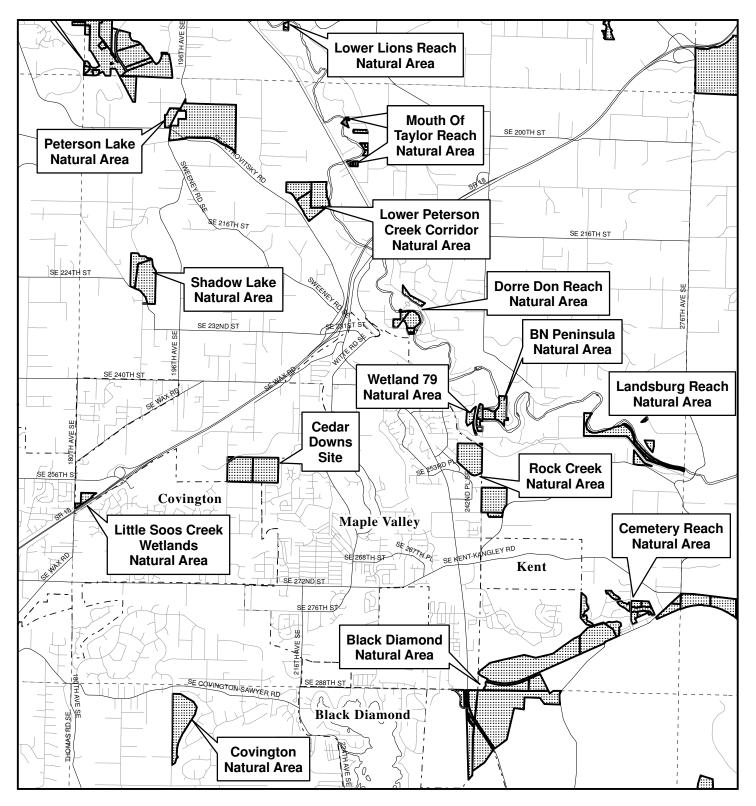
High Conservation Value Properties

COW Materials, Page 48



June 10, 2008





Map 16 - T22-R6

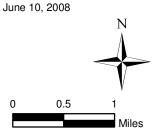
High Conservation Value Properties

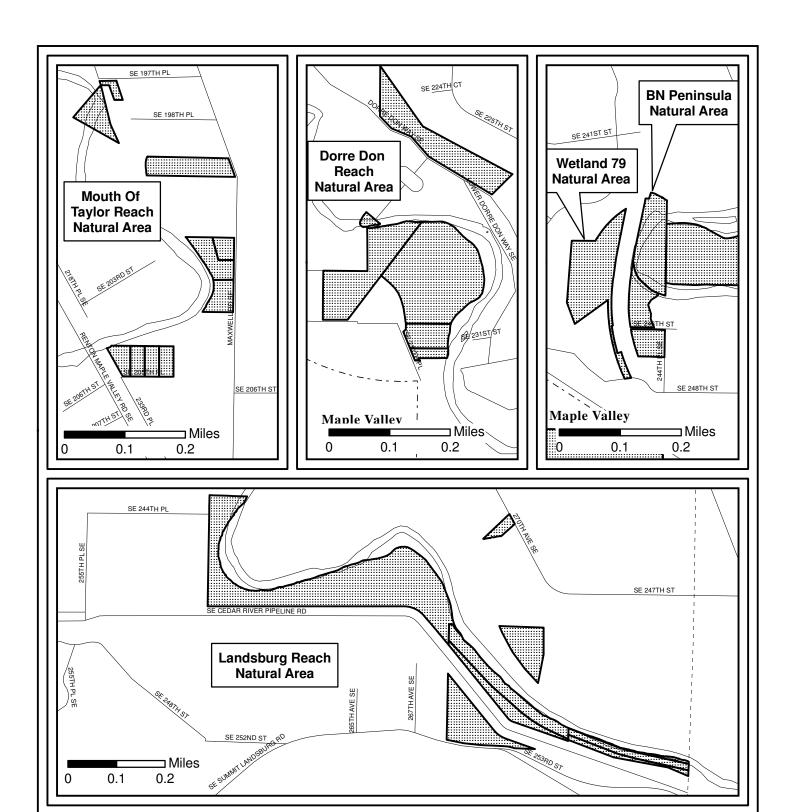
The information included on this map has been compiled by King County staff from a variety of sources and is subject to change without notice. King County makes no representations of warranties, express or implied, as to the accuracy, completeness, timeliness, or rights to the use of such information. King County shall not be liable for any general, special, indirect, incidental, or consequential damages including, but not limited to, lost revenues or lost profits resulting from the use or misuse of the information contained on this map. Any sale of this map or information on this map is prohibited 

COW Materials, Page 49 except by written permission of King County.

Cities
---- Township Lines









June 30, 2008

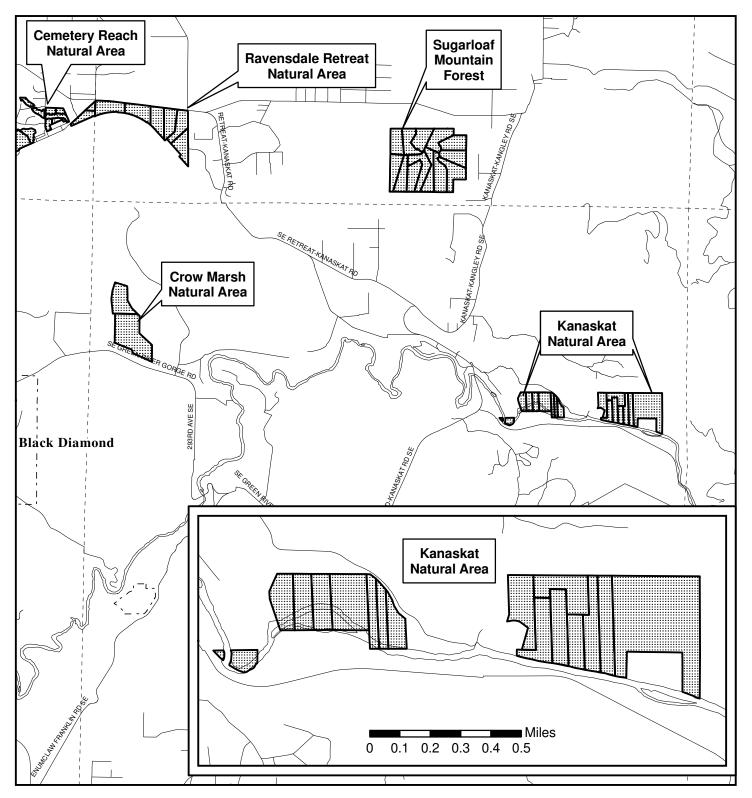
Map 16A - T22-R6 Zoom

High Conservation Value Properties

----
Cities
---

N

The information included on this map has been compiled by King County staff from a variety of sources and is subject to change without notice. King County makes no representations of warranties, express or implied, as to the accuracy, completeness, timeliness, or rights to the use of such information. King County shall not be liable for any general, special, indirect, incidental, or consequential damages including, but not limited to, lost revenues or lost profits resulting from the use or misuse of the information contained on this map. Any sale of this map or information on this map is prohibited except by written permission of King County.



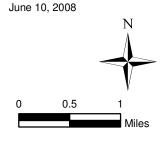
Map 17 - T22-R7,T21-R7

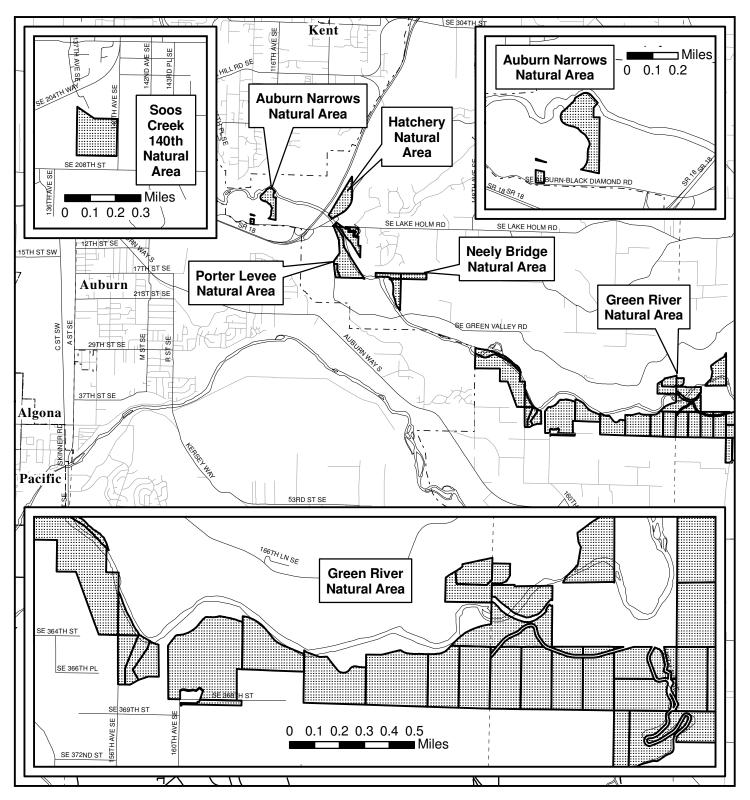
High Conservation Value Properties Cities The information included on this map has been compiled by King County staff from a variety of sources Township Lines

and is subject to change without notice. King County makes no representations of warranties, express or implied, as to the accuracy, completeness, timeliness, or rights to the use of such information. King County shall not be liable for any general, special, indirect, incidental, or consequential damages including, but not limited to, lost revenues or lost profits resulting from the use or misuse of the information contained on this map. Any sale of this map or information on this map is prohibited except by written permission of King County.

COW Materials, Page 51









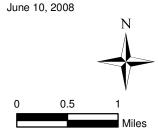
The information included on this map has been compiled by King County staff from a variety of sources and is subject to change without notice. King County makes no representations of warranties, express or implied, as to the accuracy, completeness, imeliness, or rights to the use of such information. King County shall not be liable for any general, special, indirect, incidental, or consequential damages including, but not limited to, lost revenues or lost profits resulting from the use or misuse of the information contained on this map. Any sale of this map or information on this map is prohibited 

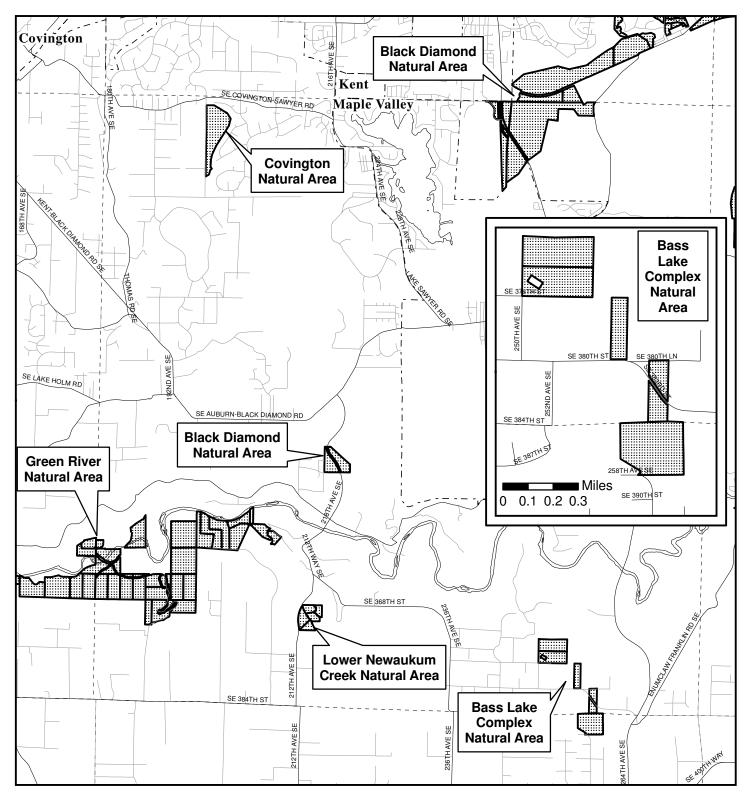
COW Materials, Page 52 except by written permission of King County.

High Conservation Value Properties

---Cities
----- Township Lines







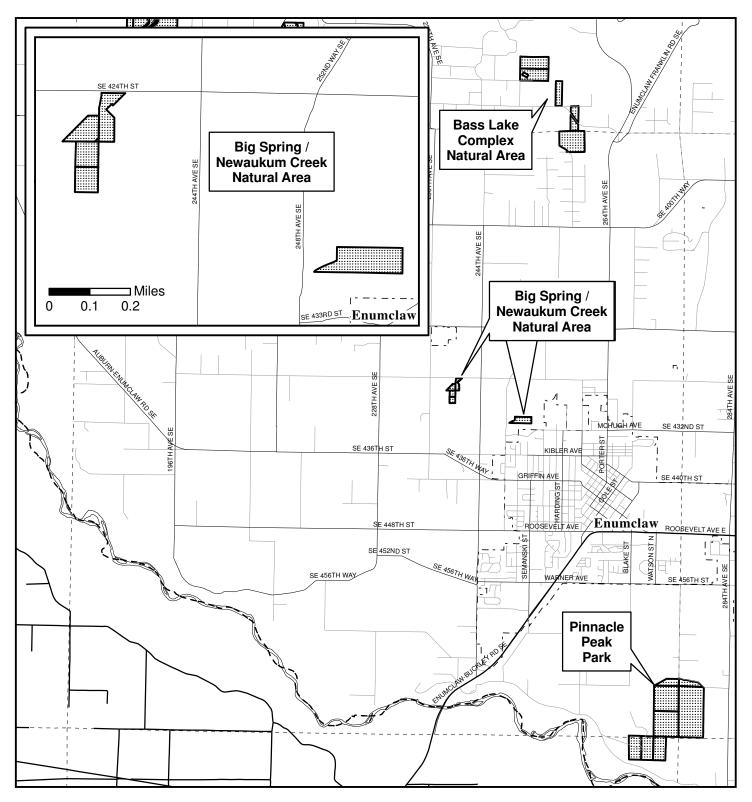
Map 19 - T21-R6

The information included on this map has been compiled by King County staff from a variety of sources and is subject to change without notice. King County makes no representations of warranties, express or implied, as to the accuracy, completeness, timeliness, or rights to the use of such information. King County shall not be liable for any general, special, indirect, incidental, or consequential damages king County snail not be liable for any general, special, including, but not limited to, lost revenues or lost profits resulting from the use or misuse of the information contained on this map. Any sale of this map or information on this map is prohibited COW Materials, Page 53 except by written permission of King County.

High Conservation Value Properties Cities Township Lines



June 10, 2008 0.5



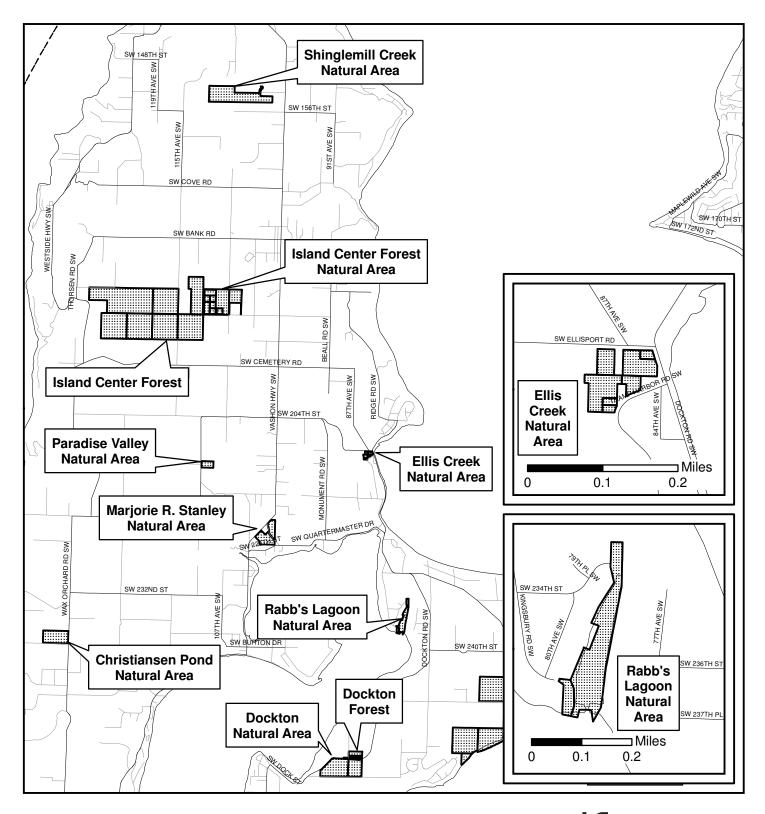
Map 20 - T20-R6

The information included on this map has been compiled by King County staff from a variety of sources and is subject to change without notice. King County makes no representations of warranties, express or implied, as to the accuracy, completeness, timeliness, or rights to the use of such information. King County shall not be liable for any general, special, indirect, incidental, or consequential damages king County snail not be liable for any general, special, included, including, but not limited to, lost revenues or lost profits resulting from the use or misuse of the information contained on this map. Any sale of this map or information on this map is prohibited COW Materials, Page 54 except by written permission of King County.

High Conservation Value Properties Cities Township Lines



June 10, 2008 0.5



Map 21 - Vashon North

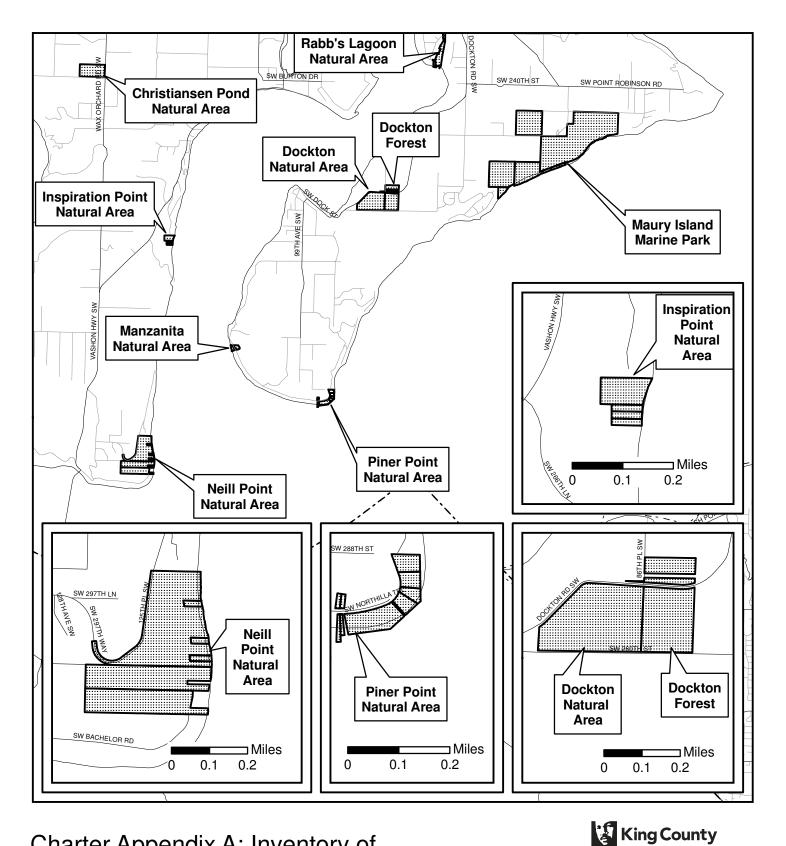


The information included on this map has been compiled by King County staff from a variety of sources and is subject to change without notice. King County makes no representations of warranties, express or implied, as to the accuracy, completeness, imeliness, or rights to the use of such information. King County shall not be liable for any general, special, indirect, incidental, or consequential damages including, but not limited to, lost revenues or lost profits resulting from the use or misuse of the information contained on this map. Any sale of this map or information on this map is prohibited **COW Materials, Page 55** except by written permission of King County.

0 0.5 1 Miles

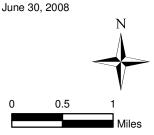
King County
GIS CENTER

June 10, 2008



Map 22 - Vashon South

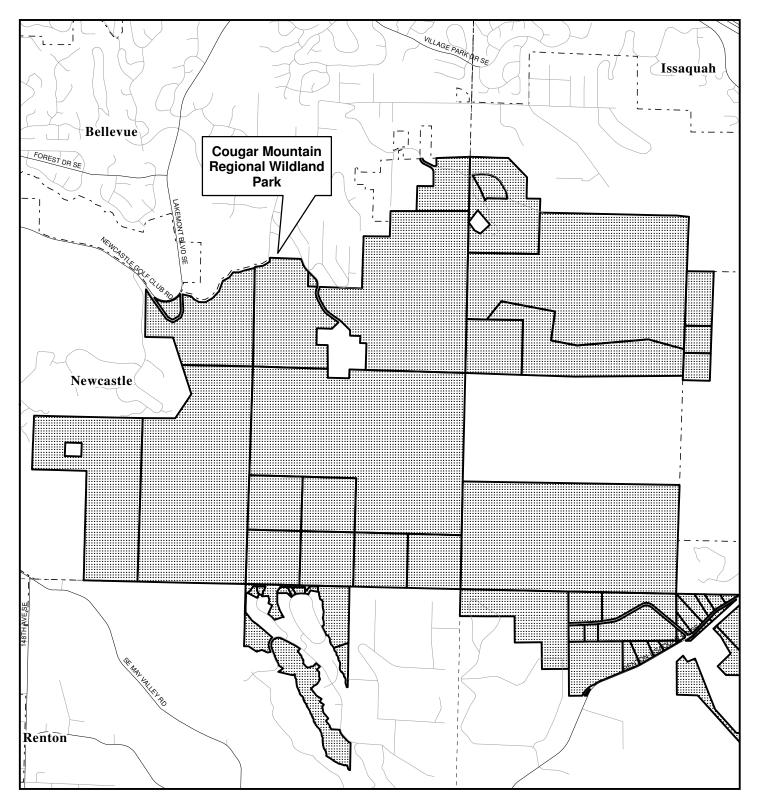




**GIS CENTER** 

The information included on this map has been compiled by King County staff from a variety of sources and is subject to change without notice. King County makes no representations of warranties, express or implied, as to the accuracy, completeness, timeliness, or rights to the use of such information. King County shall not be liable for any general, special, indirect, incidental, or consequential damages including, but not limited to, lost revenues or lost profits resulting from the use or misuse of the information contained on this map. Any sale of this map or information on this map is prohibited 

COW Materials, Page 56 except by written permission of King County.



Map 23 - Cougar Mountain

High Conservation Value Properties

The information included on this map has been compiled by King County staff from a variety of sources and is subject to change without notice. King County makes no representations of warranties, express or implied, as to the accuracy, completeness, timeliness, or rights to the use of such information. King County shall not be liable for any general, special, indirect, incidental, or consequential damages including, but not limited to, lost revenues or lost profits resulting from the use or misuse of the information contained on this map. Any sale of this map or information on this map is prohibited except by written permission of King County.

COW Materials, Page 57



June 10, 2008

N

0 0.25 0.5

Miles