## Icy Creek: Aerial



- Located along the southern bank of the Green River
- Currently undeveloped
- Several preliminary plats and short plats (21 lots) have been approved for the property

N †

> ZOOMED AERIAL

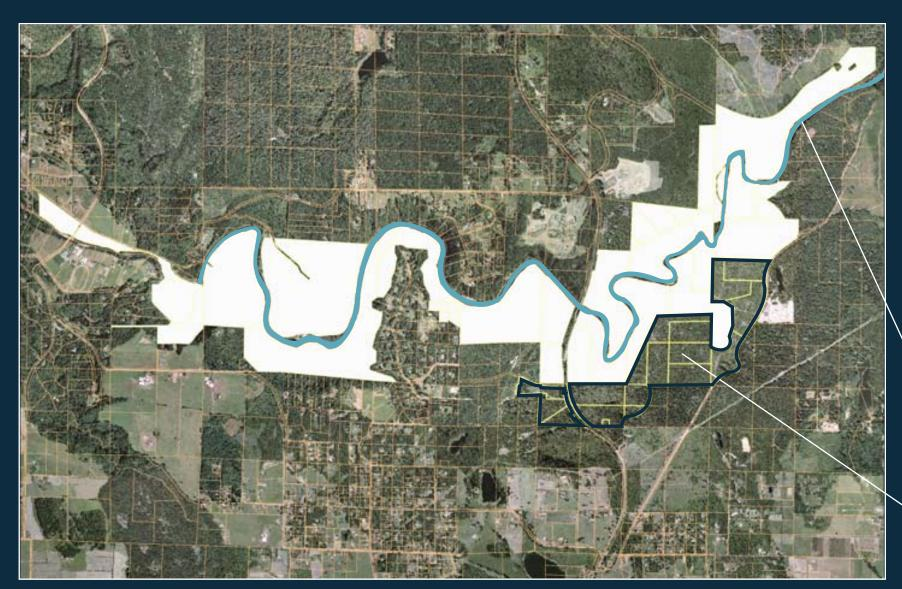
PROPERTY AERIAL

PHOTO 1

PHOTO 2

PHOTO 3

# Icy Creek: Aerial Property



 The property is the only privately-held land for approximately 2.5 contiguous miles along both sides of the Green River

**Green River** 

**Icy Creek Property** 

N †

> ZOOMED AERIAL


PROPERTY AERIAL

PHOTO 1

PHOTO 2

PHOTO 3


#### Current Photos



- In 2003/2004, this property was identified by the Conservation Futures Citizens Committee for purchase by King County
- Funds were allocated for the purchase, but King County was unable to convince the owner to sell the property

Photos by: Middle Green River Coalition (mgrc.org)

#### Current Photos



 King County will more easily be able to maintain the public lands surrounding the Green River through ownership of the "missing link," the Icy Creek property

Photos by: Middle Green River Coalition (mgrc.org)

ZOOMED AERIAL


PROPERTY AERIAL

PHOTO 1

PHOTO 2

PHOTO 3

#### Current Photos









 A local preservationist group, the Middle Green River Coalition, is lobbying strongly for this property to be publicly-owned and preserved as open space

Photos by: Middle Green River Coalition (mgrc.org)

ZOOMED AERIAL

PROPERTY AERIAL

<u>PHOTO</u> 1

PHOTO 2

PHOTO 3

### Icy Creek: Benefits

- Protecting Conservation and Critical Habitat Land
- Last Opportunity to Preclude Development and Obtain Public Ownership
- Protect Water Quality
- Provides Last Opportunity to have Contiguous Public Ownership