

Floodplain Density SDO, Map 1 of 5 Effective: August 18, 1997 Amended by Ord. 14448, 9/8/2002.

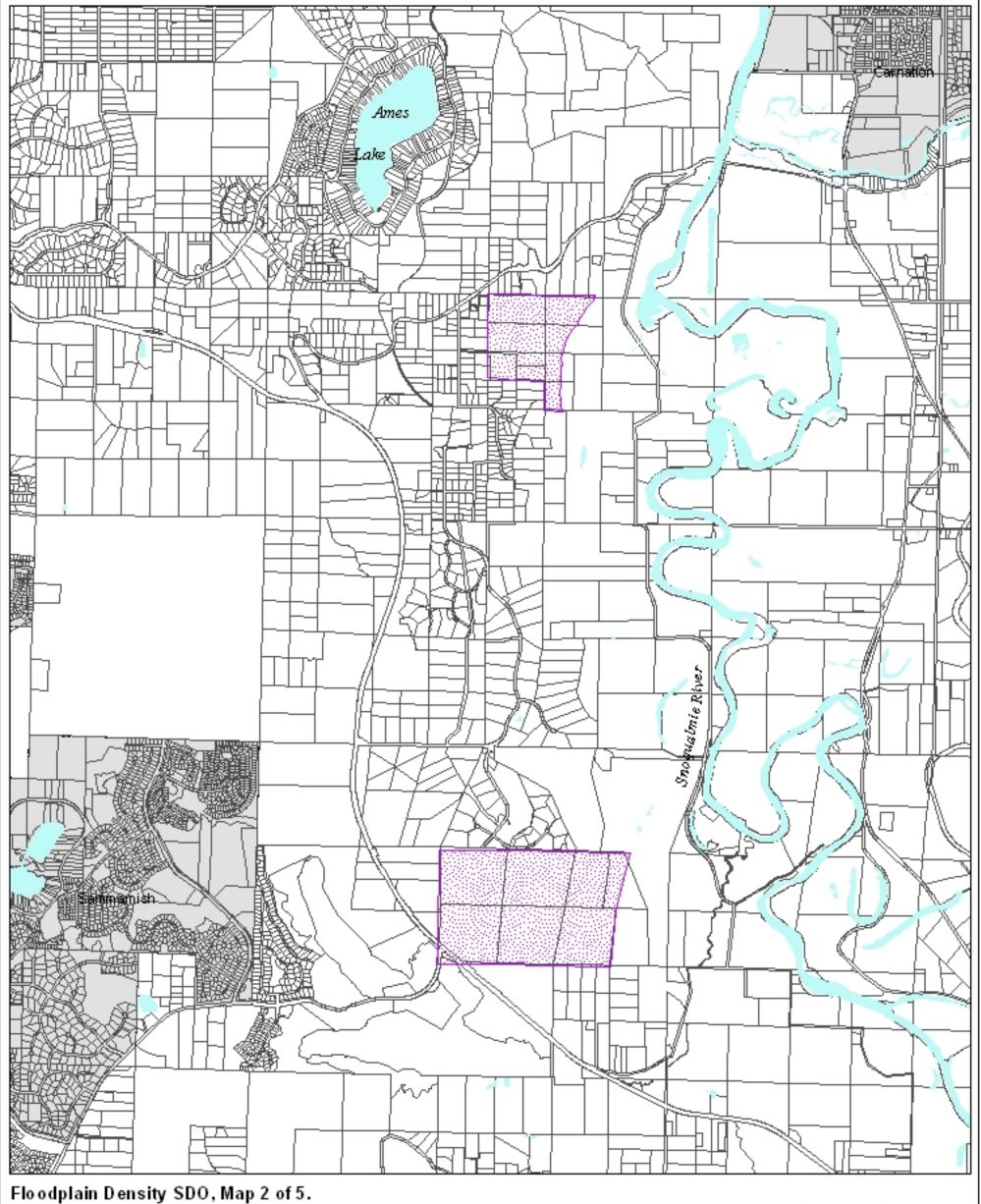




Produced Ocober 19, 2004



The information included on this map has been compiled by king Coursy staff from a validay of acurons and is subject to change sichout notice. King Coursy maless no representations or neuronoles, express or implied, as to accuracy, complements, fereliness, or rights to the use of such information. King Coursy shall not be liable for any general, special, indirect, inclined, inclined, increasequencial damages including, but not limited to, lost sevenues or lost profits sessing from the use or misuse of the information commised on this map. Any sale of this map or information on this map is prohibited except by written permission of King Coursy.



Floodplain Density SDO, Map 2 of 5. Effective: August 18, 1997 Amended by Ord. 14448, 9/8/2002.

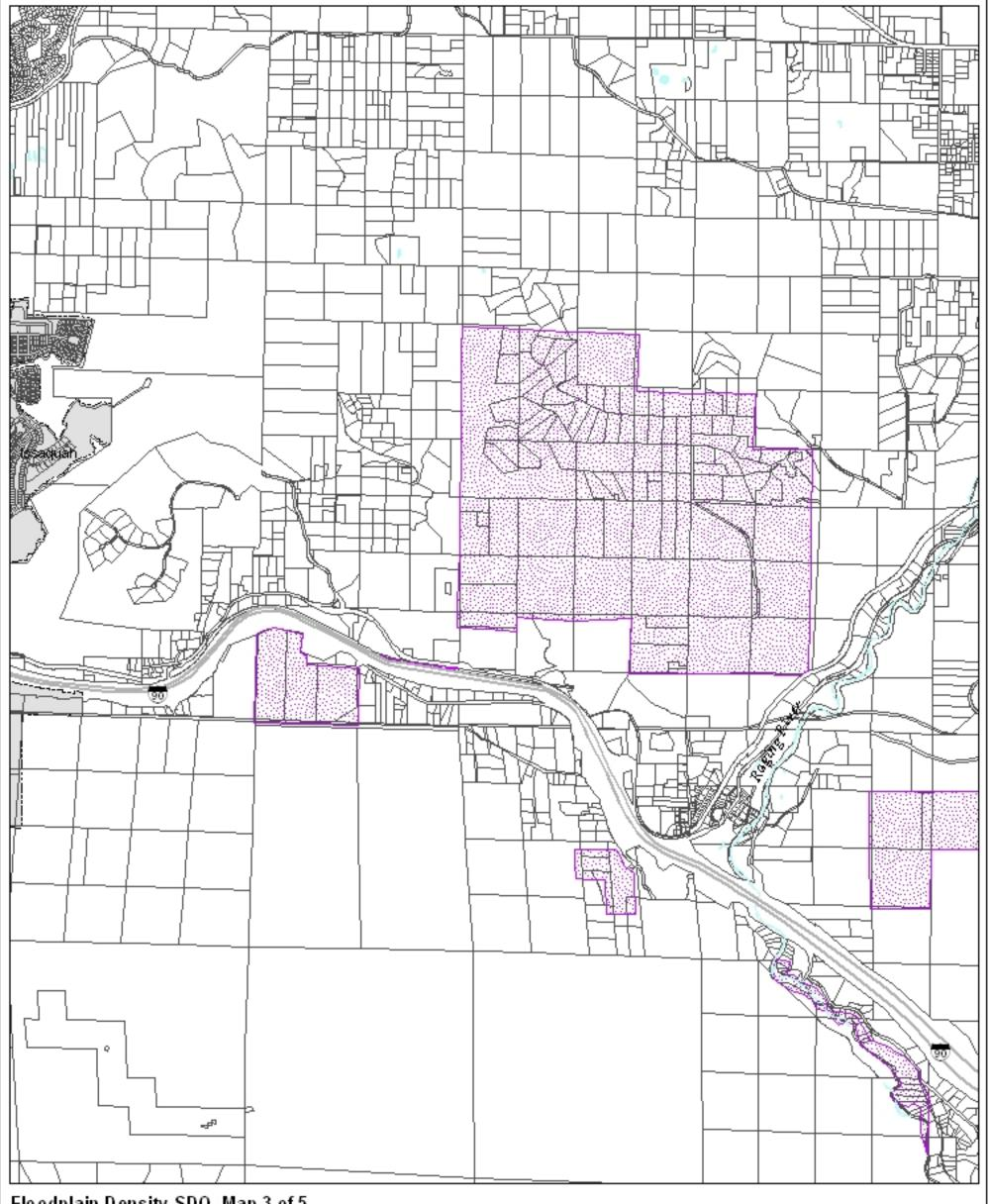




Produced Ocober 19, 2004



The information included on this map has been compiled by king Coursy and from a vallety of acurons and is subject to change sixhour notice. King Coursy maless no representations or sermonless, express or implied, as to accuracy, complements, at eliness, or rights to the use of such information. King Coursy shall not be liable for any general, special, indirect, incidental, or consequencial deemages including, but not limited to, lost sevenues or lost profits southing from the use or misuse of the information commissed on this map. Any sale of this map or information on this map is prohibited except by written permission of King Coursy.




Floodplain Density SDO, Map 3 of 5. Effective: August 18, 1997 Amended by Ord. 14448, 9/8/2002.

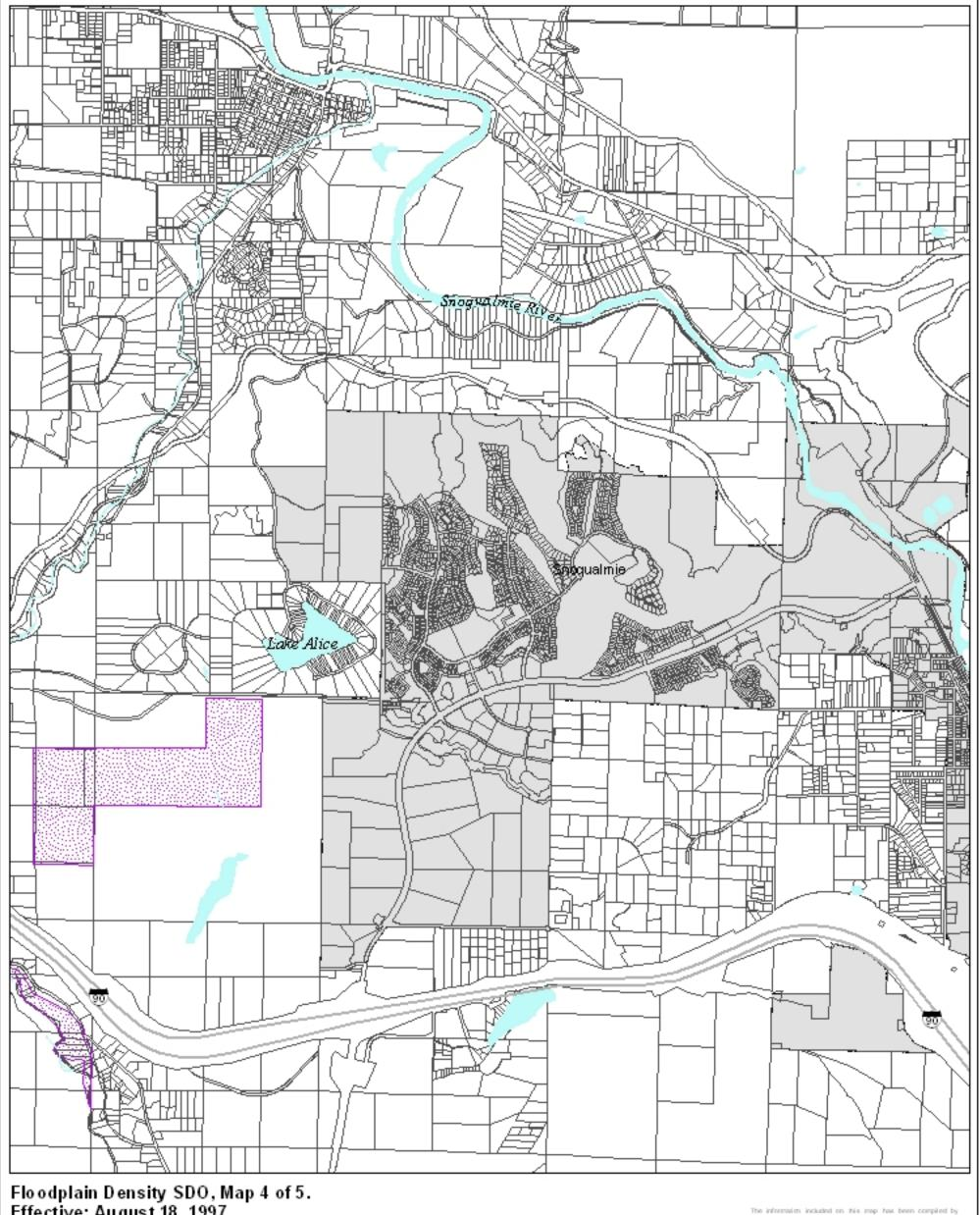




Produced Ocober 19, 2004



The information included on this map has been compiled by king Coursy staff from a validay of acurons and is subject to change sichout notice. King Coursy maless no representations or neuronoles, express or implied, as to accuracy, complements, fereliness, or rights to the use of such information. King Coursy shall not be liable for any general, special, indirect, inclined, inclined, or consequencial damages including, but not limited to, lost sevenues or lost profits sessing from the use or misuse of the information commised on this map. Any sale of this map or information on this map is prohibited except by written permission of King Coursy.



Floodplain Density SDO, Map 4 of 5. Effective: August 18, 1997 Amended by Ord. 14448, 9/8/2002.

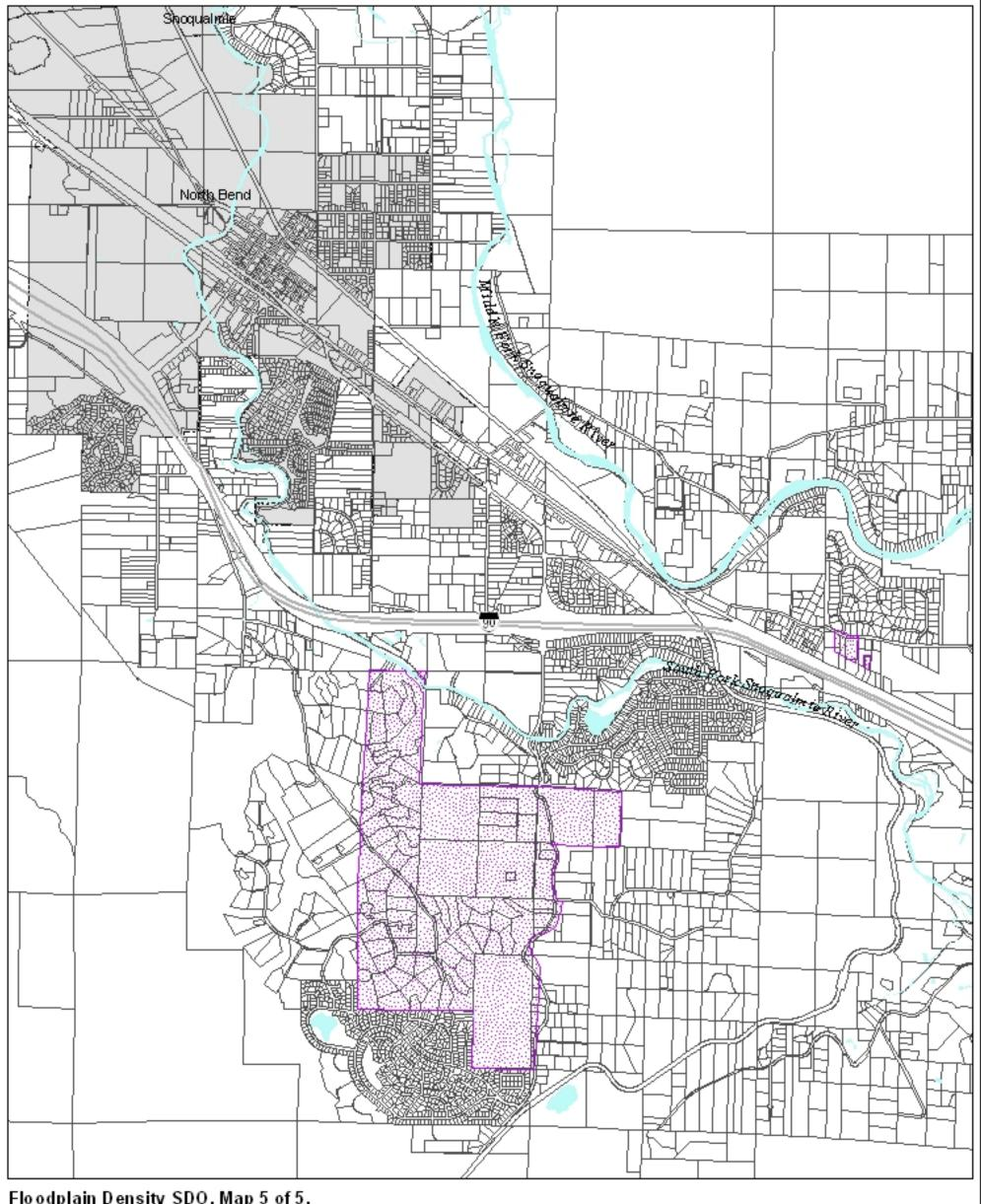




Produced Ocober 19, 2004



The information included on this map has been compiled by king Coursy and from a validay of sources and is subject to change without notice. King Coursy makes no representations or surrandes, express or implied, as to occurracy, complements, for elineas, or rights to the use of such information. King Coursy shall not be liable for any general, special, indirect, independ, or consequencial deemages including, but not limited to, loss sevenues or loss profits sessing from the use or misuse of the information commissed on this map. Any sale of this map or information on this map is prohibited except by written permission of King Coursy.



Floodplain Density SDO, Map 5 of 5. Effective: August 18, 1997 Amended by Ord. 14448, 9/8/2002.





Produced Ocober 19, 2004



The information included on this map has been compiled by king Coursy and from a validay of sources and is subject to change without notice. King Coursy makes no representations or surrandes, express or implied, as to occurracy, complements, fine linears, or rights to the use of such information. King Coursy shall not be liable for any general, special, indirect, independ, or consequencial deemages including, but not limited to, loss sevenues or loss profits sessing from the use or misuse of the information commissed on this map. Any sale of this map or information on this map is prohibited except by written permission of King Coursy.

