SUPPLEMENTAL MATERIAL Technical Corrections Package 10/26/2015 Revised Version

TECHNICAL CORRECTIONS OVERVIEW

This package documents technical corrections needed to update the 2009 High Conservation Value Property Inventory to reflect current and accurate information.

These changes are already incorporated into the updated inventory list and maps for the High Conservation Value Properties presented in Attachment A.

This package consists of:

- Technical Corrections Overview
- Technical Corrections Summary Table (alphabetical by site)
- Technical Corrections Maps (alphabetical by site)

TECHNICAL CORRECTIONS CATEGORIES

The changes fall into the following two main categories "Map Corrections" and "Inventory Error Corrections." The following pages describe the technical corrections in detail by site; there are corresponding maps documenting the changes (except for site name changes).

1. MAP CORRECTIONS

a. Parcel Redraws

Parcel boundaries were redrawn during GIS shapefile updates by Assessor's Office, affecting spatial depiction of a parcel in GIS but not changing legal description. The redrawn parcels better depict river shoreline, road edge, or correct a past error in parcel depiction. Only changes that resulted in >0.01 acre have been documented.

b. Parcel Number Changes

Parcel number was changed by the Assessor's Office.

c. Ownership Interest Changes

Easement was listed on an earlier High Conservation Value Property Inventory; King County subsequently acquired fee title to the property.

d. Site Name Changes

Site name was changed by King County Parks.

e. Inventory List Errors

2009 inventory map contained parcels that were accidentally omitted from 2009 inventory.

2. INVENTORY ERROR CORRECTIONS

Correcting the inventory to remove a property interest that was included in by error; we did not hold title to that property interest at the time of the last inventory adoption.

"PARCEL REDRAW" DETAILS

The acreage changes due to "Parcel Redraws" are indicated on the maps as follows:

Map Legend	Description	Guide to Acreage
		Listed on Map
Portion removed due to	Depicts land that was removed	- X.XX e.g0.04
	from the edges of a 2009 HCV	The number indicates the total
parcel redraw	(High Conservation Value)	acreage removed from that parcel
	Inventory parcel due to parcel	(totaling the changes along all
	boundary redraw by Assessor's	edges)
	Office.	
Portion added due to	Depicts land that was added to	+ X.XX e.g. + 0.04
parcel redraw	the edges of a 2009 HCV	The number indicates the total
parcerrearaw	Inventory parcel due to parcel	acreage added to that parcel
	boundary redraw by the	(totaling the changes along all
	Assessor's Office	edges)
	Acreage change affects two 2009	(X.XX) e.g. (0.04)
Parcel redraw affecting	HCV Inventory parcels –	The number indicates the change
two HCV parcels	typically an internal change by	affecting the two adjacent parcels
(HCV=High	which the acreage lost from one	(representing the amount lost
Conservation Value	parcel is gained by the other.	from one parcel and gained by
Inventory)		adjacent parcel)

"KING COUNTY PARKS SITE" BOUNDARIES

The dark pink "King County Parks Site" outline on the maps is an older shapefile that has not been updated to match current parcel boundaries. Its boundaries do not match current parcels in many locations, reflecting the changes in parcel boundaries over time.

		1. MAP CORRECTIONS			2. INVENTORY ERROR CORRECTIONS		
Count	Site Name	a. Parcel Redraws	b. Parcel Number Changes	c. Ownership Interest Changes	d. Site Name Changes	e. Inventory List Errors	Inventory Error Corrections
1		accurately redrawn with current					
2		information (see map) Assessor's Maps more					
2		accurately redrawn with current					
		information (see map)					
3	Area	Assessor's Maps more accurately redrawn with current information (see map)	Parcels 032106-9075, 032106- 9076, and 032106-9077 were listed on 2009 Charter Amendment inventory, but were later merged into 032106-9001. The western portion of what is now parcel 032106-9001 had previously been excluded from the inventory. The western portions of 032106-9001 remain excluded from the Charter Amendment inventory due to future alignment of the Green River Trail.				Removal of 0.05 acres. Area was included in KC Parks temporary conservation easement granted under the Black Diamond Agreement (7/24/1997, rec #9708110711). The land appeared as State road right of way on King County BLA L05L0097 (12/9/2005, rec # 20051209900003). This occurred prior to King County's fee acquisition of nearby land on 3/23/2006 (rec #20060323001809). No fee interest was ever acquired by King County. Removal of 2.94 acres. Area was included in KC Parks temporary conservation easement granted under the Black Diamond Agreement 7/24/1997 (rec #9708110711). Conveyed from Plum Creek to State DOT on 7/26/2006 (rec # 20060804002122). This land was not included in King County's fee acquisition of nearby land on 3/23/2006 (rec #20060323001809). No fee interest was ever acquired by King County.
4	Area	Assessor's Maps more accurately redrawn with current information (see map)		2009 inventory included easements on parcels 292507-9027 and 292507-9035, which were acquired under recorded deed 9812070432. King County acquired fee to these parcels in 2010 under deed 20100123002104, therefore the fee interests are now listed on the inventory.			·····g county
5	Cavanaugh Pond Natural	Assessor's Maps more		the inventory.			
	Area	accurately redrawn with current information (see map)					
6		Assessor's Maps more accurately redrawn with current information (see map)					
7		Assessor's Maps more accurately redrawn with current information (see map)					
8	Area	Assessor's Maps more accurately redrawn with current information (see map)					
9			ons are listed below by map name	e			
9a		Assessor's Maps more accurately redrawn with current information (see map)					Removal of 0.37 acres: This area was formerly part of Cougar Mountain Park parcel 252405-9003, on both sides of 166th Way SE. King County transferred this 0.37-acre portion of the parcel to a private company, C&R Investors LLC, by a Quit Claim Deed, signed September 19, 2005, (Recording number 20050922001273). There was no King County interest in this property at the time of the 2009 Inventory. (A subsequent parcel redraw has reduced the acreage of this inventory error land by 0.13 acres, to 0.24 acres.)
9b		Assessor's Maps more accurately redrawn with current information (see map)					

9c	"Cougar Mountain Regional	Assessor's Maps more					
, ,	Wildland Park - West"	accurately redrawn with current					
	Wildiand Lark - West	information (see map)					
10	Cougar Squak Corridor	Assessor's Maps more					
10	Cougai Squak Corridor	accurately redrawn with current					
		information (see map)					
- 11	G. M. I.N IA						
11	Crow Marsh Natural Area	Assessor's Maps more					
		accurately redrawn with current					
		information (see map)					
12	Dockton Forest	Assessor's Maps more					
		accurately redrawn with current					
		information (see map)					
13	Dockton Natural Area	Assessor's Maps more					
		accurately redrawn with current					
		information (see map)					
14	Dorre Don Reach Natural	Assessor's Maps more	This is not an actual change, but				
	Area	accurately redrawn with current	this note documents that King				
		information (see map)	County only owns the northern				
			portion of parcel 1522069061,				
			acquired on 2/24/2006 (rec				
			#20060224001536). King County				
			has never held a property interest in				
			the southern panhandle strip of this				
			parcel (but the Assessor's Office has never changed the parcel				
			boundary to reflect this split in				
			ownership).				
1.5	EU. C. I.N I.A		- · · · · · · · · · · · · · · · · · · ·				
15	Ellis Creek Natural Area	Assessor's Maps more					
		accurately redrawn with current					
		information (see map)					
16	Evans Crest Natural Area	Assessor's Maps more					
		accurately redrawn with current					
		information (see map)					
17	Fall City Natural Area	Assessor's Maps more	The following is both a Parcel N				
			Interest Change: 2009 inventory				
		information (see map)	a portion of parcel 102407-9005				
l			#20050825001807). King Count				
l			parcel on 7/25/2013 (rec #20130				
l			acquired in fee matched the ease				
l			was created to reflect the county				
1		1	parcel number 102407-9037 (we				
		1	interest in the parcel that is now	called 102407-9005).			
18	Girl Scout Totem Council	Assessor's Maps more	The Assessor placed a portion				
1	(Camp River Ranch)		of this site in parcel				
l		information (see map)	1425079001, which is a parcel				
l			that also contains Snoqualmie				
l			Forest acreage. However this				
l			action is likely an error and it				
1		1	should still belong to parcel				
L		<u> </u>	2225079001.				
19	Green River Natural Area	Assessor's Maps more			_	_	
l		accurately redrawn with current					
Ī	Ī	information (see map)	l			l	1
		information (see map)					

		I			
20	Inspiration Point Natural	Assessor's Maps more	Change #1: Former parcels		
	Area		252202-9101, -9103, -9104,		
		information (see map)	and -9109 were shown on		
			inventory maps as separate		
			parcels, but at the time of the		
			2009 Inventory they had been		
			merged into a new larger		
			version of parcel 252202-9101.		
			The map is updated to show the		
			new parcel boundary. Only		
			252202-9101 was listed on the		
			Inventory list (citing the		
			accurate recording numbers for		
			the various transactions)		
			therefore no correction to list is		
			needed. Change #2: Former parcels		
			252202-9106, -9107 & -9108		
			were shown on the 2009		
			Inventory maps and lists as		
			separate parcels; after 2009,		
			these parcels were merged into		
			nearby parcel 252202-9106.		
			The old parcel numbers and		
			parcel boundaries are removed		
			from the Inventory list & maps.		
21	Island Center Forest Natural	Assessor's Maps more			
	Area	accurately redrawn with current			
	• • •	information (see map)			
22	Issaquah Creek Natural Area				
		accurately redrawn with current			
		information (see map)			
23	Jenkins Creek Natural Area	Assessor's Maps more		Name changed from "Little	
23	Johanna Cicca ivaturar Alea	accurately redrawn with current		Soos Creek Wetlands	
		information (see map)		Natural Area" to "Jenkins	
		miormation (see map)		Natural Area" to "Jenkins Creek Natural Area"	
				Cicek ivaturar Area	
24	Jones Reach Natural Area	Assessor's Maps more			
		accurately redrawn with current			
		information (see map)			
25	Kanaskat Natural Area	Assessor's Maps more			
		accurately redrawn with current			
		information (see map)			
26	Log Cabin Reach Natural	Assessor's Maps more			
	Area	accurately redrawn with current			
		information (see map)			
27	Lower Lions Reach Natural	Assessor's Maps more			
	Area	accurately redrawn with current			
		information (see map)			
28	Lower Peterson Creek	Assessor's Maps more			
	Corridor Natural Area	accurately redrawn with current			
		information (see map)			
29	Manzanita Natural Area	Assessor's Maps more			
		accurately redrawn with current			
		information (see map)			
30	Marjorie R. Stanley Natural	Assessor's Maps more			
30					
	Area	accurately redrawn with current			
2.1		information (see map)			
31	Maury Island Marine Park	Assessor's Maps more			
		accurately redrawn with current			
		information (see map)			
32	Middle Fork Snoqualmie Na	tural Area - technical corrections	are listed below by map name	 	

32a	"Middle Fork Snoqualmie	Assessor's Maps more		Clarification of inventory list	
	Natural Area - Northeast"	accurately redrawn with current		& map: King County only	
		information (see map)		owns the southern portion of	
				parcel 0223099019 (south of	
				the Snoqualmie River	
				shoreline), acquired on	
				4/20/2001 (rec	
				#20010420001747). King	
				County has never held a	
				property interest in the	
				northern portion of this	
				parcel but the Assessor's	
				Office recently changed the	
				parcel boundary include land	
				north of the river's southern	
				shoreline - although King	
				County does not own that	
				portion of the parcel.	
32b	"Middle Fork Snoqualmie	Assessor's Maps more		-	
520	Natural Area - Southwest"	accurately redrawn with current			
	Douniwest	information (see map)			
33	Middle Issaquah Creek	Assessor's Maps more			
	Natural Area	accurately redrawn with current			
		information (see map)			
34	Mitchell Hill Forest	Assessor's Maps more			
		accurately redrawn with current			
		information (see map)			
35	Mouth of Taylor Reach	Assessor's Maps more			
	Natural Area	accurately redrawn with current			
		information (see map)			
36	Neely Bridge Natural Area	Assessor's Maps more			
		accurately redrawn with current			
		information (see map)			
37	Neill Point Natural Area	Assessor's Maps more			
٥,	Trem I ome I tatarar I nea	accurately redrawn with current			
		information (see map)			
38	Paradise Lake Natural Area	Assessor's Maps more			
30	I aradise Lake (Vaturar Area	accurately redrawn with current			
		information (see map)			
39	Patterson Creek Natural			1	
39		Assessor's Maps more			
	Area	accurately redrawn with current			
40	Piner Point Natural Area	information (see map)			
40	rmer Point Natural Area	Assessor's Maps more			
		accurately redrawn with current			
41	D' 1 D 1 M . 1 4	information (see map)			
41	Pinnacle Peak Natural Area	Assessor's Maps more			
		accurately redrawn with current			
		information (see map)			
42	Point Heyer Natural Area	Assessor's Maps more			
		accurately redrawn with current			
		information (see map)			
43	Porter Levee Natural Area	Assessor's Maps more			
		accurately redrawn with current			
		information (see map)			
44	Raab's Lagoon Natural Area	Assessor's Maps more			
		accurately redrawn with current			
		information (see map)			
45	Raging River Natural Area	Assessor's Maps more			
		accurately redrawn with current			
		information (see map)	 	<u> </u>	
		-			

4.0	D1:11 O C	A		1	1	
46	Ravenhill Open Space	Assessor's Maps more				
		accurately redrawn with current				
		information (see map)				
	Ravensdale Retreat Natural	Assessor's Maps more				
	Area	accurately redrawn with current				
		information (see map)				
48	Ricardi Reach Natural Area					
		accurately redrawn with current				
		information (see map)				
49	Rock Creek Natural Area	Assessor's Maps more				
		accurately redrawn with current				
		information (see map)				
50	Shadow Lake Natural Area	Assessor's Maps more				
		accurately redrawn with current				
		information (see map)				
51	Snoqualmie Forest - technica	l corrections are listed below by	map name			
51a	"Snoqualmie Forest -	Redraw #1: There was a redraw	-			Removal of 8.76 acres: The Snoqualmie Forest easement
	Calligan Hydro"	of the boundaries of the water				legal description excluded the "Calligan Hydro" parcel
	Camgan Tyuro	body (shown on the assessor				312509-9002, but this parcel was mistakenly included in the
		map without a parcel number).				parks database and listed on the 2009 charter amendment.
		It is part of King County's				King County has never owned a property interest here and it
		easement.				is being removed.
		Redraw #2: Assessor's maps				is being femoved.
		were more accurately redrawn				
		with current information (see				
		map).				
51b	"Snoqualmie Forest -	Assessor's Maps more				
	Hancock East"	accurately redrawn with current				
	Halicock East					
	#G 1 ' F	information (see map)				D 1 0140 TH 0 1 1 F 4
51c	"Snoqualmie Forest -	Assessor's Maps more				Removal of 14.9 acres: The Snoqualmie Forest easement
	Hancock Creek Hydro"	accurately redrawn with current				legal description excluded the land that is now part of parcel
		information (see map)				0824099002, but a separate parcel did not exist at the time
						that King County acquired its easement. This parcel was
						mistakenly included in the parks database and listed on the
						2009 charter amendment (as portions of parcel 0724099001
						and 0824099001). King County has never owned a property
						interest here and it is being removed.
51d	"Snoqualmie Forest -		Map documents all of the water			
	'HYDR' Parcels"		features on Assessor maps that			
1			don't have a regular parcel			
1			number (instead they have the			
1			format [MAJORCODE]-			
1			HYDR), but which fall into the			
			conservation easement, and			
			contribute to the acreage count			
			of the HCVP Inventory.			
			(Several other water bodies			
			exist within Snoqualmie Forest			
			which are actually part of the			
			Assessor's numbered parcels in			
			those sections.)			
			mose sections.)			

51e	"Snoqualmie Forest - Lake	Redraw #1: As noted in the			Removal of 1.55 acres: Parcel 092409-9001 (1.55 acres) was
310	Hancock"	inventory error corrections			mistakenly listed on the 2009 inventory. King County has
	Hallcock				
		column, King County never			never owned a property interest in this parcel and it is being
		owned an interest in parcel			removed from the HCVP inventory.
		092409-9001 which was			
		mistakenly listed on the 2009			
		inventory, so it is being			
		removed from the HCVP			
		inventory. Assessor's Office			
		redraw of parcel 092409-9001			
		has had the following impacts:			
		on the western side, parcel			
		092409-9001 was shifted to			
		include land that was formerly			
		depicted as part of parcel			
		092409-9016 (on which the			
		King County easement applies			
		and which is correctly listed on			
		the HCVP inventory - but			
		which is now located further			
		west due to this parcel redraw);			
		on the eastern side a portion of			
		the 092409-9001 parcel outline			
		that was listed by mistake in			
		2009 is now part of 403250-			
		0005, and King County has no			
		interest in that parcel either.			
		Redraw #2: Adjustment of			
		parcel boundaries along the lake			
		shoreline has changed acreages			
		along the lake (the lake is part			
		of the conservation easement			
		and its -HYDR parcel is part of			
		the HCVP inventory).			
1		Redraw #3: Assessor's Maps			
1		more accurately redrawn with			
		current information (see map)			
51f	"Snoqualmie Forest -	Redraw #1: The riverbed was			Removal of 7.65 acres: McLeod's Lake-Lennox Creek Road
	McLeod's Lake-Lennox	part of the Snoqualmie Forest			was specifically excluded from the Snoqualmie Forest
	Creek Road East"	easement but in 2009 it was			Easement in Section 12-25-09, so King County has no
		mapped as a separate -HYDR			interest in this 7.65 acre property through parcel 1225099001.
		parcel at that time; now the			This road was mistakenly included in the parks database and
		Assessor has included the			listed on the 2009 charter amendment. King County has never
		riverbed acreage in parcels			owned a property interest here and it is being removed.
		112509-9001 and 122509-9001.			(McLeod's Lake-Lennox Creek Road was included in the
		112303-9001 and 122309-9001.			Snoqualmie Forest easement in Section 11-25-09.)
		Redraw #2: Assessor's maps			Shoquannic Potest easement in Section 11-25-09.)
		were more accurately redrawn			
		with current information (see			
		map).			
	l	······P/).	l	l	

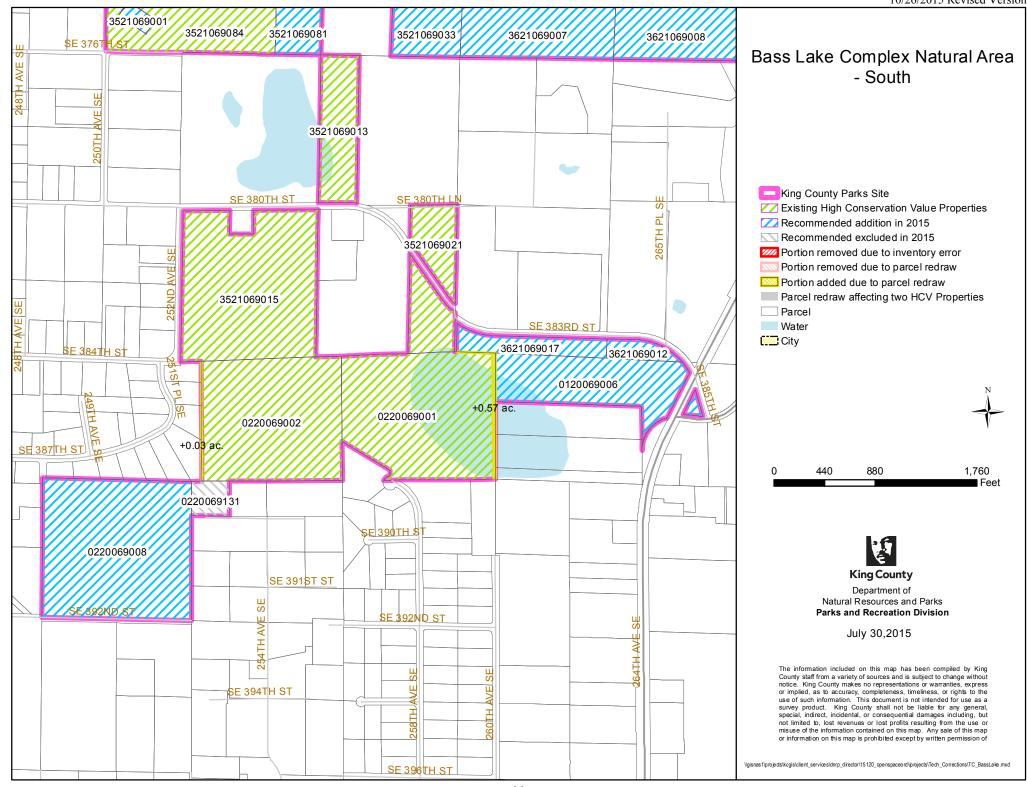
£1	пс	D - 4 #1. Th - ' 1 1			Martin all Tale 7	D1-f0/7
51g	"Snoqualmie Forest -	Redraw #1: The riverbed was			McLeod's Lake-Lennox	Removal of 0.67 acres: McLeod's Lake-Lennox Creek Road
	McLeod's Lake-Lennox	part of the Snoqualmie Forest			Creek Road was not	was specifically excluded from the Snoqualmie Forest
	Creek Road Section 11-25-	easement but in 2009 it was			specifically excluded from	Easement in Section 10-25-09, so King County has no
	09"	mapped as a separate -HYDR			the Snoqualmie Forest	interest in this 0.67-acre property through parcel 1025099009.
		parcel at that time; now the			Easement in Section 11-25-	This road was mistakenly included in the parks database and
		Assessor has included the			09, so King County has as	listed on the 2009 charter amendment. King County has never
		riverbed acreage in parcel			easement interest in this	owned a property interest here and it is being removed.
		1125099001.			property. A portion of the	(McLeod's Lake-Lennox Creek Road was included in the
		Redraw #2: Assessor's maps			road as depicted on map was	Snoqualmie Forest easement in Section 11-25-09.)
		were more accurately redrawn			mistakenly left off the 2009	
		with current information (see			HCVP inventory. It is now	
		map).			being included in High	
					Conservation Value	
					Properties.	
51h	"Snoqualmie Forest -	Redraw #1: The riverbed was				Removal of 18.72 acres: McLeod's Lake-Lennox Creek
	McLeod's Lake-Lennox	part of the Snoqualmie Forest				Road was specifically excluded from the Snoqualmie Forest
	Creek Road West"	easement but in 2009 it was				Easement in the following sections (acreages of road in each
		mapped as a separate -HYDR				section listed in parentheses): Section 17-25-09 (0.84 acres),
		parcel at that time; now the				16-25-09 (8.32 acres), and 15-25-09 (9.56 acres). This road
1		Assessor has included the				was mistakenly included in the parks database and listed on
1		riverbed acreage in parcel				the 2009 charter amendment. King County has never owned a
		1025099009				property interest here and it is being removed. (McLeod's
		Redraw #2: Assessor's maps				Lake-Lennox Creek Road was included in the Snoqualmie
		were more accurately redrawn				Forest easement in Section 11-25-09.)
		with current information (see				
		map).				
51i	"Snoqualmie Forest -	Assessor's Maps more		_		
	Northeast"	accurately redrawn with current				
		information (see map)				
51j	"Snoqualmie Forest -	Assessor's Maps more	Easement on parcel 292606-			
2.5	Northwest"		9001 was listed on the HCVP			
1		information (see map)	inventory. This parcel was split			
1		(23 mmp)	into three parcels that are all			
1			encumbered by the easement:			
			292606-9005, 292606-9006,			
			and 292606-9001 (the latter			
			with a reduced acreage).			
	#G 1 F F F		<u> </u>			
51k	"Snoqualmie Forest - 'Road'		This map documents road rights			
1	Parcels"		of-way on Assessor maps that			
1			do not have an actual parcel			
1			number but are located within			
1			the Snoqualmie Forest easement			
1			and are included in HCVP			
			inventory. (Other roads exist			
			within Snoqualmie			
1			Forest/Inventory which are			
1			included within regular			
			Assessor numbered parcels.)			
511	"Snoqualmie Forest -	Assessor's Maps more			 	
1	Section 25-25-07"	accurately redrawn with current				
		information (see map)				
51m	"Snoqualmie Forest -	Assessor's Maps more			Clarification note: The SPU	
1	Sections 36-26-08 31-26-09	accurately redrawn with current			pipeline parcel has always	
1	1-25-08 06-25-09"	information (see map)			been excluded with no KC	
1					interest - the callout is just an	
					explanation of the map.	
	l	l			1 *	

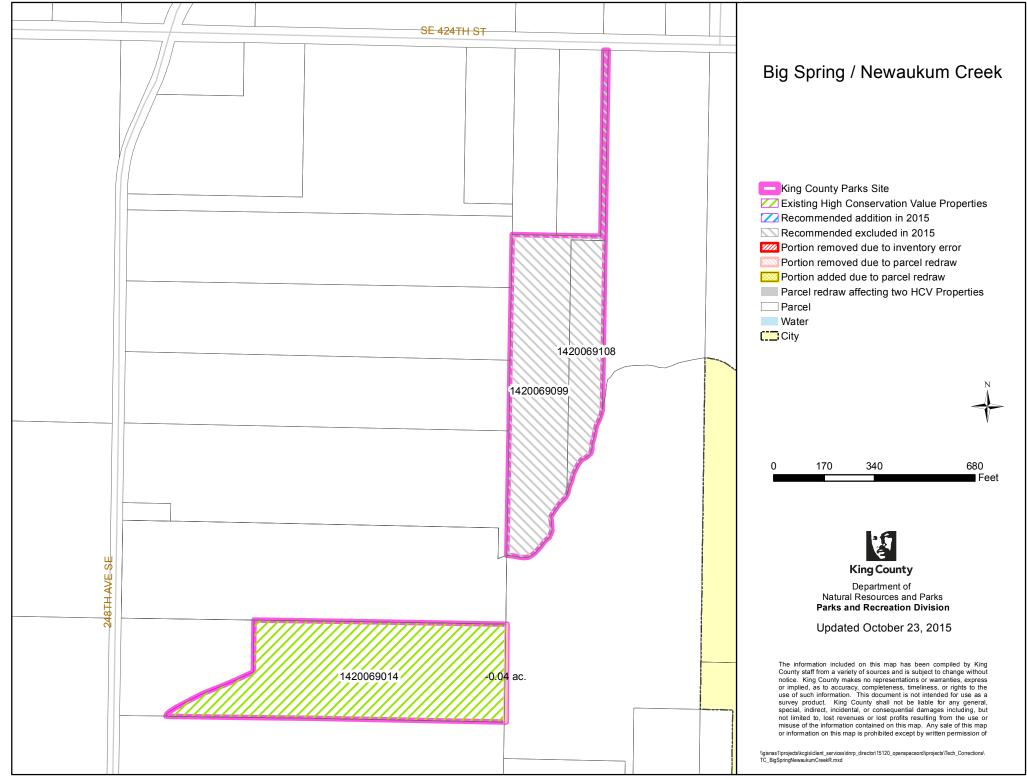
51n	"Snoqualmie Forest - South'					
		lands in Section 11-24-08 were				
		part of the Snoqulamie Forest				
		easement but in 2009 they were				
		mapped as a separate -HYDR				
		parcel. Now the Assessor has				
		redrawn the boundaries to				
		include them within parcel				
		1124089001.				
		Redraw #2: The hydrological				
		lands in Section 36-25-08 were				
		part of Snoqualmie Forest				
		easement but in 2009 they were				
		mapped as separate -HYDR				
		parcel. Now the Assessor has				
		redrawn them to include them				
		within parcel 3625089001.				
		•				
		Redraw #3: Assessor's maps				
		were more accurately redrawn				
		with current information (see				
		map).				
51o	"Snoqualmie Forest Near					Removal of 297.51 acres: Parcels 1324079001 (totalling
	Tokul Creek - East"					293.83 acres - a 271.5-acre portion and a 22.33-acre portion
						are shown on the map) and a portion of 1324079112 (3.68
						acres) were mistakenly included in early park maps of the
						Snoqualmie Forest easement (Recording no.
						20041214002392). Because of this error, easement interests
						were mistakenly included in the 2009 inventory. King
						County's Snoqualmie Forest easement never included these
						parcels, therefore these easement interests are removed from
						the inventory.
						(Note that some of the removed acreage was actually part of
						an earlier easement, Snoqualmie Forest Initiative, now being
						added to inventory in 2015 as Tokul Creek Forest (Recording
						no. 20030326002999) - i.e. two portions of parcel
						1324079001 totalling 271.5 acres. Additionally, the portion of
						1324079112 is now owned in fee by King County (Recording
						no. 20130313000511) but it is excluded from the HCVP
						inventory at this time.)
51p	"Snoqualmie Forest Near					Removal of 488.09 acres: Parcel 1124079001 (488.09 acres
· P	Tokul Creek - West"					total - component acreage of various parts is shown on the
						map) was mistakenly included in early park maps of the
						Snoqualmie Forest easement (Recording no.
						20041214002392). Because of this error, easement interests
						were mistakenly included in the 2009 inventory. King
						County's Snoqualmie Forest easement never included this
						land, therefore these easement interests are removed from the
						inventory.
						(Note: parcel 1124079001 has since been subdivided and that
						parcel number no longer applies to the land previously
						covered by that parcel number.)
						(Note: some of the removed acreage from parcel 1124079001
						was actually part of an earlier easement, Snoqualmie Forest
						Initiative, now being added to inventory in 2015 as Tokul
						Creek Forest (Recording no. 20030326002999) - that
						includes a 20.99-acre portion of parcel 1124079031, a 21.16-
						acre portion of parcel 1124079032, and the entirety of 149.27-
1						acre parcel 1124079029).)
	1	I		l	l	

51q	"Snoqualmie Forest - West" Soos Creek 140th St Open	Assessor's Maps more accurately redrawn with current information (see map)	The Assessor modified Snoqualmie Forest parcel 1425079001 to also include a disjunct piece of land to the west at Girl Scout Camp. This action is likely an error and only Snoqualmie Forest should be within this parcel 1425079001.	Name changed from "Soos		
	Space			Creek 140th St Open Space" to "Soos Creek Park and Trail" [no map provided]		
53	Spring Lake/Lake Desire Par	k - technical corrections are listed	d below by map name	l		
53a	"Spring Lake/Lake Desire Park - North"	Assessor's Maps more accurately redrawn with current information (see map)	ocon by map mine		The 2009 inventory map included parcel 362306-9021, -9023, -9045, -9092, and -9113. The 2009 inventory list omitted these five parcels and did not count their acreage toward the site total. The 2015 update includes these parcels on the inventory parcel and acreage list (as well as still showing them on the map as was done in 2009 version).	
53b	"Spring Lake/Lake Desire Park - South"	Assessor's Maps more accurately redrawn with current information (see map)				
54	Squak Mountain/Tiger Mountain Corridor	Assessor's Maps more accurately redrawn with current information (see map)				
55	Stillwater Natural Area	Assessor's Maps more accurately redrawn with current information (see map)				
56	Taylor Mountain Forest	Assessor's Maps more accurately redrawn with current information (see map)				Removal of 0.65 acres: According to the assessor, some time in 2002 or 2003 a portion of parcel 3123079003 was transferred to King County Roads. Therefore this .65 acre strip along 276th Ave SE at SE 188th St was a road right of way, and not part of Taylor Mountain Forest at the adoption of the 2009 Inventory.
57	Three Forks Park - technical	corrections are listed below by n	nap name	Name changed from "Three Forks Natural Area" to "Three Forks Park." [no map provided]		
57	um pipi		T	providedj		
57a	Section"	Assessor's Maps more accurately redrawn with current information (see map)				
57b	"Three Forks Park - Northeast"	Assessor's Maps more accurately redrawn with current information (see map)				
57c	"Three Forks Park - Southeast"	Assessor's Maps more accurately redrawn with current information (see map)				

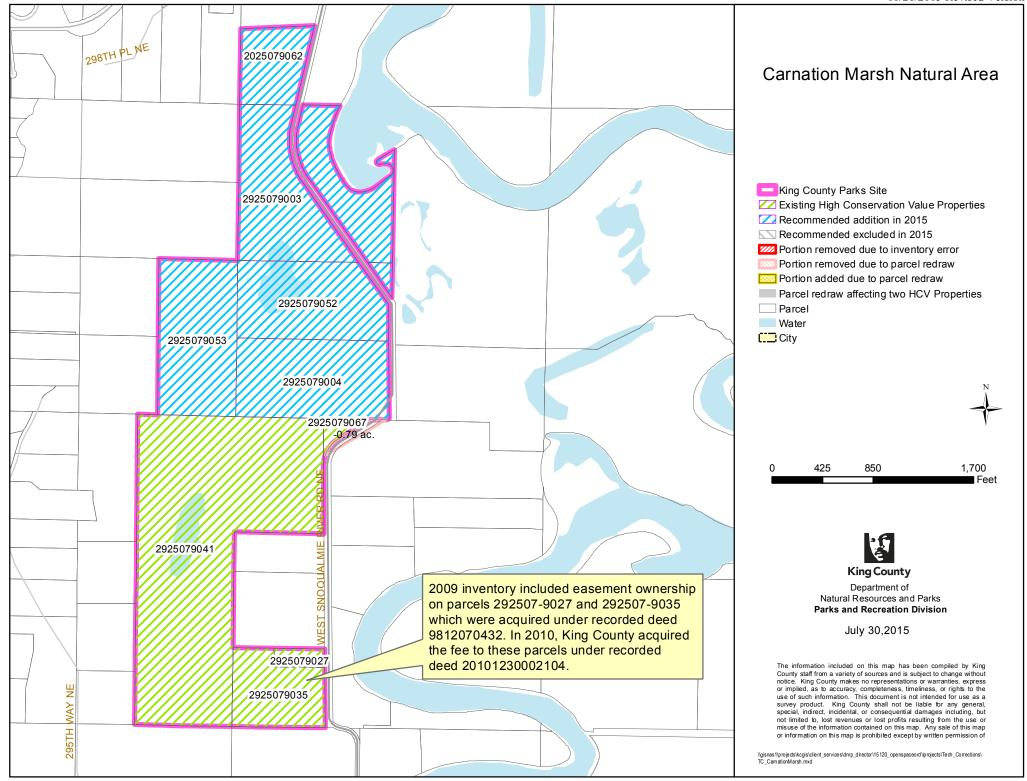
	1		,			
57d	"Three Forks Park - South of	-				Removal of 0.03 acre: Parcel 3424089074 had undergone a
	Norman Bridge"	accurately redrawn with current				boundary line adjustment on June 5, 2007 (BLA#L07L007,
		information (see map)				rec #20070605900007). King County had no interest in Lots
		**				A & C of the BLA; King County owns Lot C. These changes
						were not accurately reflected in 2009 Inventory map. The
						Inventory showed an extra 0.03 acres of Lot A which King
l						County did not own.
57e	"Three Forks Park - West"	Assessor's Maps more				
		accurately redrawn with current				
		information (see map)				
58	Tolt River Natural Area - tec	hnical corrections are listed below	v by map name			
58a	"Tolt River Natural Area -	Assessor's Maps more				
	Middle"	accurately redrawn with current				
	winding	information (see map)				
58b	"Tolt River Natural Area -	Assessor's Maps more				
200	South"					
		accurately redrawn with current				
L		information (see map)				
		d Forest - technical corrections a	re listed below by map name			
59a	"Upper Green River				2009 inventory list and map	
1	Watershed Forest - Section				and acreage omitted a lake	
	Section 07-20-11"				identified as #072011-	
1					HYDR within parcel	
1					0720119001 that was	
l					included in the King County	
1					easement. This is being	
l					added in the 2015 inventory	
1					update.	
59b	"Upper Green River	Assessor's Maps more			apaut.	
390		accurately redrawn with current				
l						
50	Section 15-20-9"	information (see map)			2000 :	
59c	"Upper Green River				2009 inventory list and map	
l	Watershed Forest - Section				and acreage omitted a lake	
1	22-21-9"				identified as #222109-	
l					HYDR within parcel	
l					2221099002 that was	
1					included in the King County	
l					easement. This is being	
l					added in the 2015 inventory	
l					update.	
			CT		upunte.	
60	Upper Raging River Forest	Assessor's Maps more	Change #1: Parcel 132307-9002			
1		accurately redrawn with current				
1		information (see map)	assigned to land that was			
l			formerly parcel 182307-9002.			
1			The inventory is updated to			
l			reflect this new parcel number.			
l			-			
l			Change #2: Parcel 232307-9002			
1			is a new parcel number			
			assigned to land that was			
			formerly parcel 222307-9002			
			(parcel number 222307-9002 is			
			now assigned to different land,			
			as described on another call-			
			out). The inventory is updated			
1						
1			to reflect this new parcel			
1			number.			
		•				•

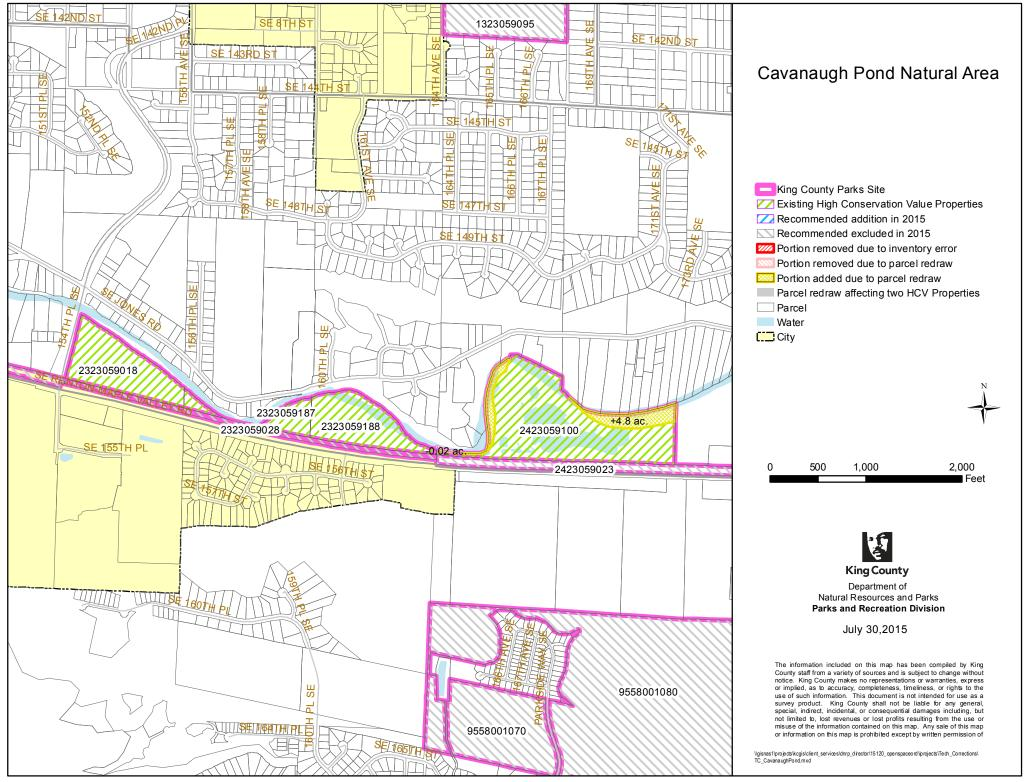
				Change #3: Parcel 222307-9002		
				is a new parcel number		
				assigned to land that was		
				formerly part of parcel 282307-		
				9005. Parcel 282307-9005 still		
				exists, with a smaller acreage.		
				Parcel number 222307-9002		
				was formerly assigned to land		
				that is now called parcel		
				232307-9002 (as described on		
				another call-out). The inventory		
				is updated to reflect this new		
				parcel number.		
				Change #4: Former parcel		
				262307-9037 was split into two		
				smaller parcels: 262307-9036		
				and 262307-9037.		
F	61	Wetland 14 Natural Area	Assessor's Maps more			
			accurately redrawn with current			
			information (see map)			

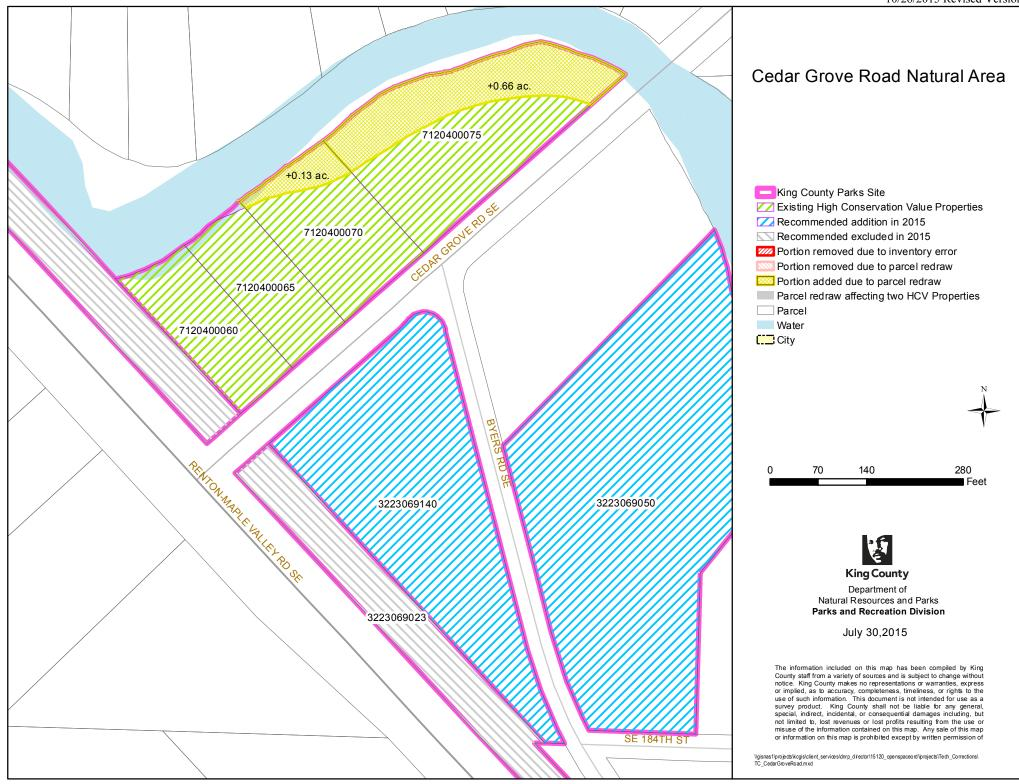


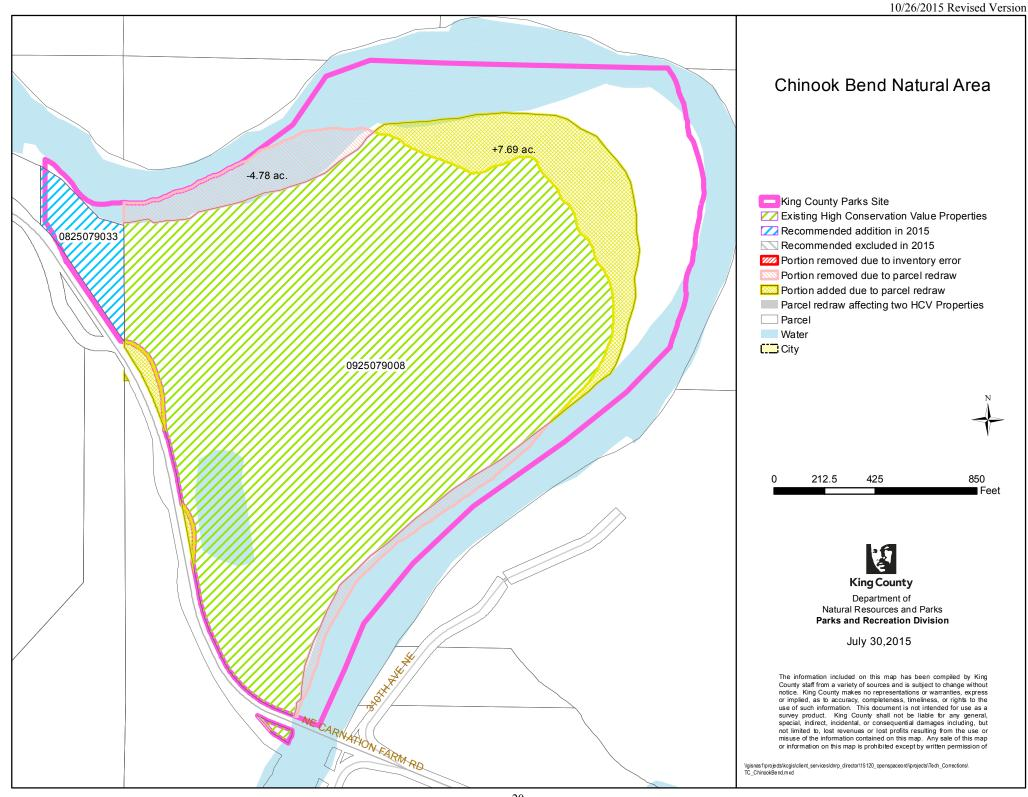


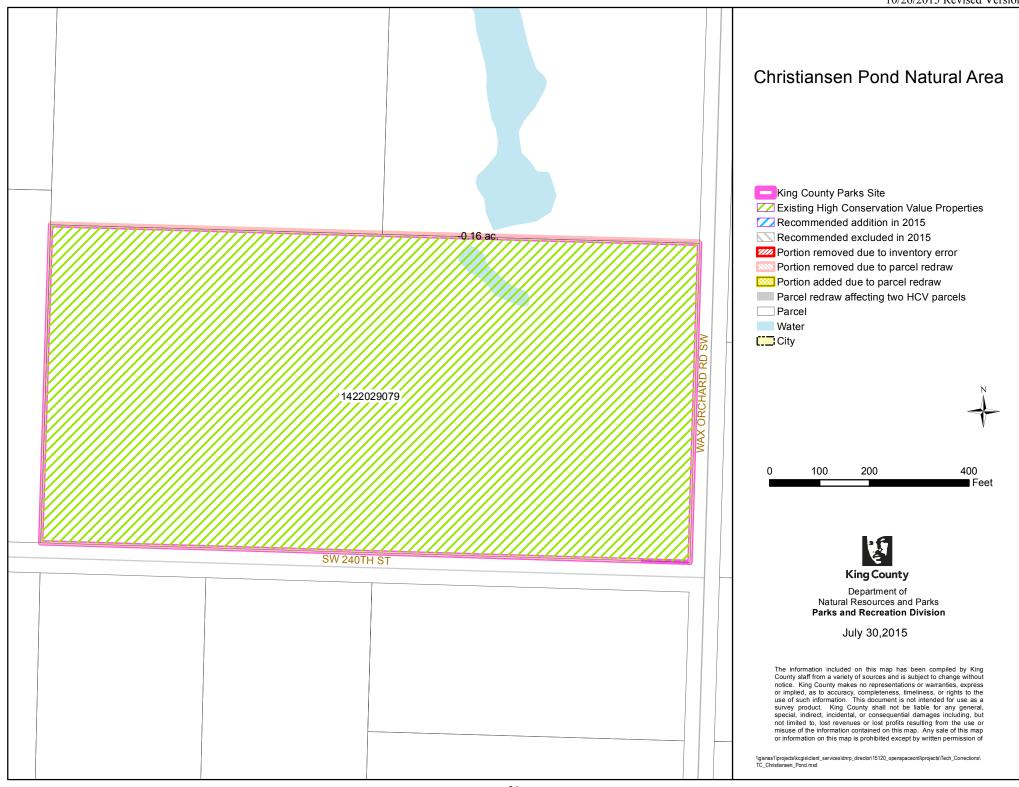
Former Parcel 032106-9077, was listed as a 2009 High Conservation Value Property. The Assessor's 3422069019 Black Diamond Natural Area Office later merged this area into a larger parcel - North at SE 288th St 032106-9001. This area will remain in the HCVP inventory. The western portions of 032106-9001 remain excluded due to future alignment of the Green to Cedar River Trail. This 0.05 acre area was Former Parcel 032106-9075, was listed as a 2009 included in KC Parks High Conservation Value Property. The Assessor's temporary conservation Office later merged this area into a larger parcel easement granted under 032106-9001. This area will remain in the HCVP inventory. King County Parks Site the Black Diamond The western portions of 032106-9001 remain excluded Existing High Conservation Value Properties Agreement (7/24/1997, due to future alignment of the Green to Cedar River Trail. Recommended addition in 2015 rec #9708110711). Recommended excluded in 2015 The land appeared as Portion removed due to inventory error This 2.94 acre area was included in KC Parks temporary State road right of way Portion removed due to parcel redraw conservation easement granted under the Black on King County BLA Portion added due to parcel redraw Diamond Agreement 7/24/1997 (rec #9708110711). L05L0097(12/9/2005. Parcel redraw affecting two HCV Properties Conveved from Plum Creek to State DOT on 7/26/2006 rec # 20051209900003). Parcel (rec # 20060804002122). This land was not included Water This occurred prior to King in King County's fee acquisition of nearby land on City County's fee acquisition 3/23/2006(rec #20060323001809). No fee interest of nearby land on was ever acquired by King County. 3/23/2006 0221069016 (rec #20060323001809). 0221069008 No fee interest was ever acquired by King County. Former Parcel 032106-9076, was listed as a 2009 1,500 375 High Conservation Value Property. The Assessor's 0221069023 Office later merged this area into a larger parcel 032106-9001. This area will remain in the HCVP inventory. The western portions of 032106-9001 remain excluded due to future alignment of the Green to Cedar River Trail. 0321069001 **King County** Department of Natural Resources and Parks Parks and Recreation Division 0221069012 July 30,2015 The information included on this map has been compiled by County staff from a variety of sources and is subject to change without notice. King County makes no representations or warranties, express or implied, as to accuracy, completeness, timeliness, or rights to the use of such information. This document is not intended for use as a survey product. King County shall not be liable for any general, The western portions of 032106-9001 special, indirect, incidental, or consequential damages including, but not limited to, lost revenues or lost profits resulting from the use or remain excluded due to future alignment misuse of the information contained on this map. Any sale of this map 召 or information on this map is prohibited except by written permission of of the Green to Cedar River Trail. \\qisnas1\projects\kcqis\client_services\dnrp_director\15120_openspaceord\projects\Tech_Corrections\ 16

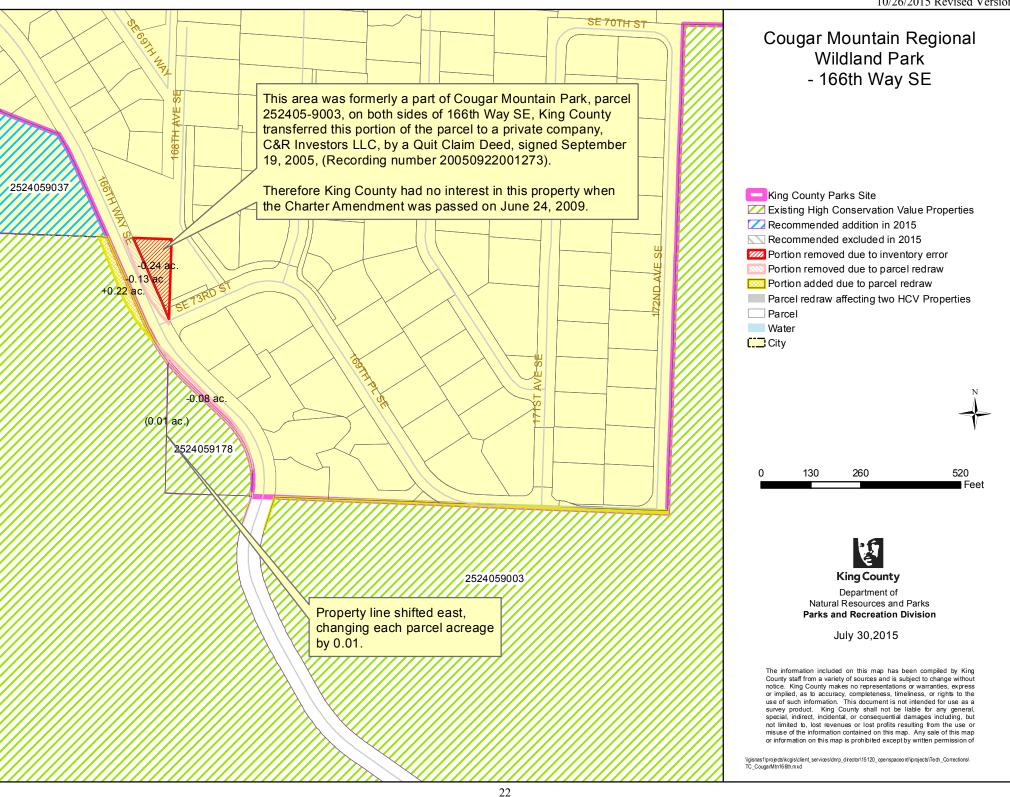


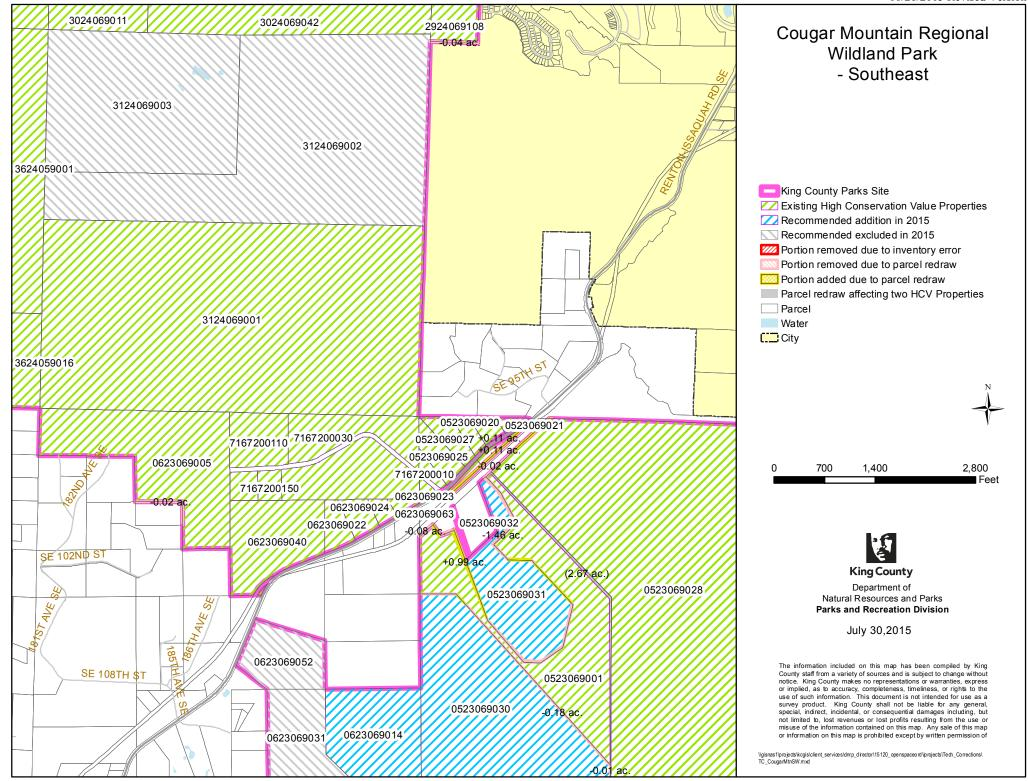


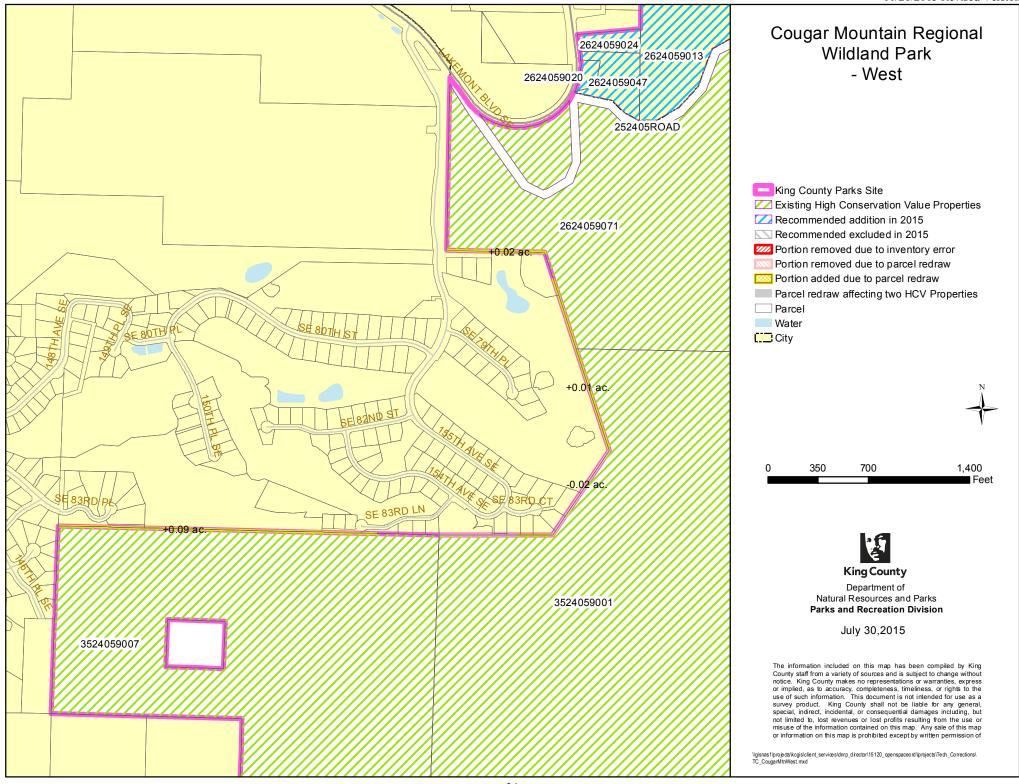


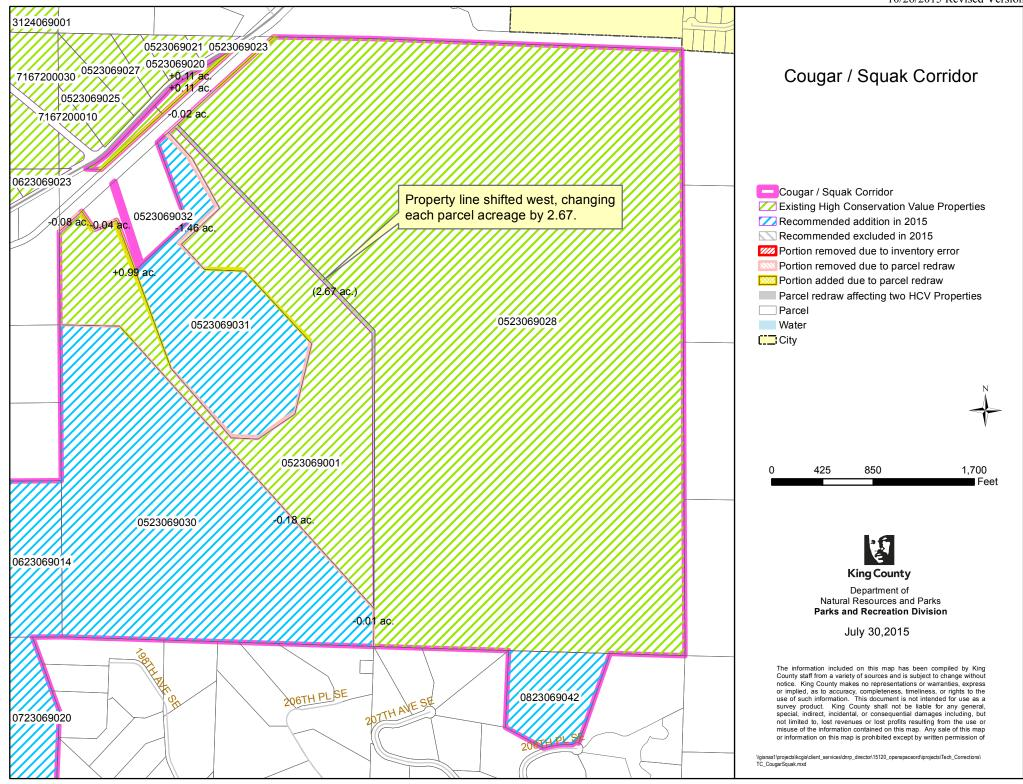


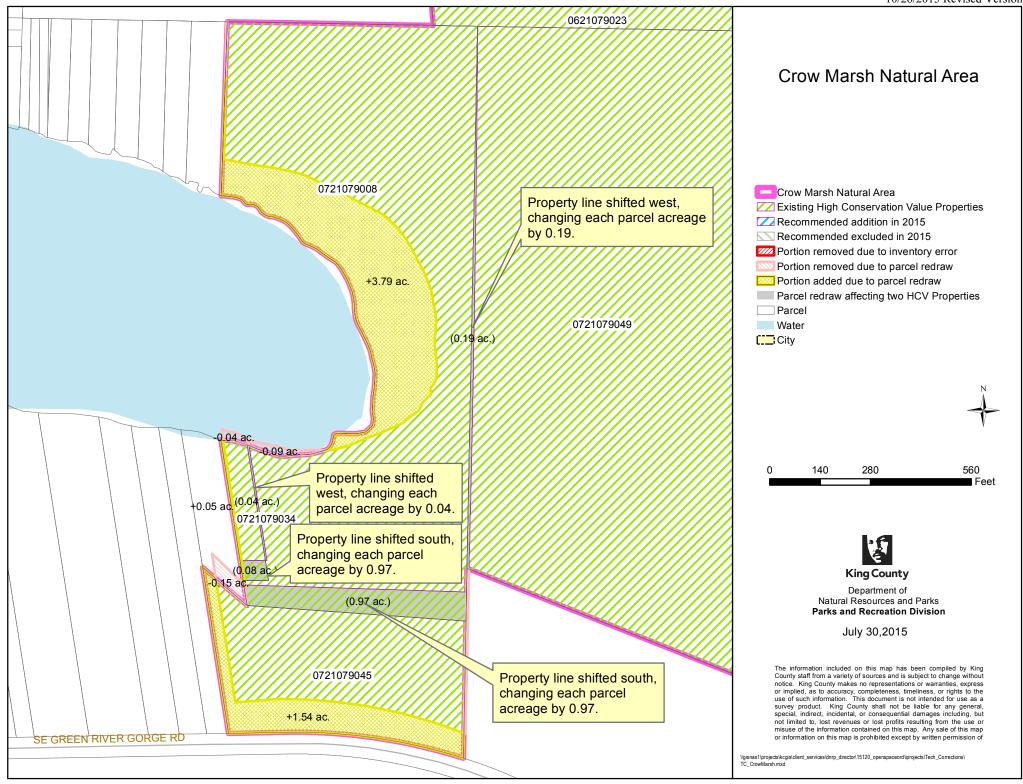


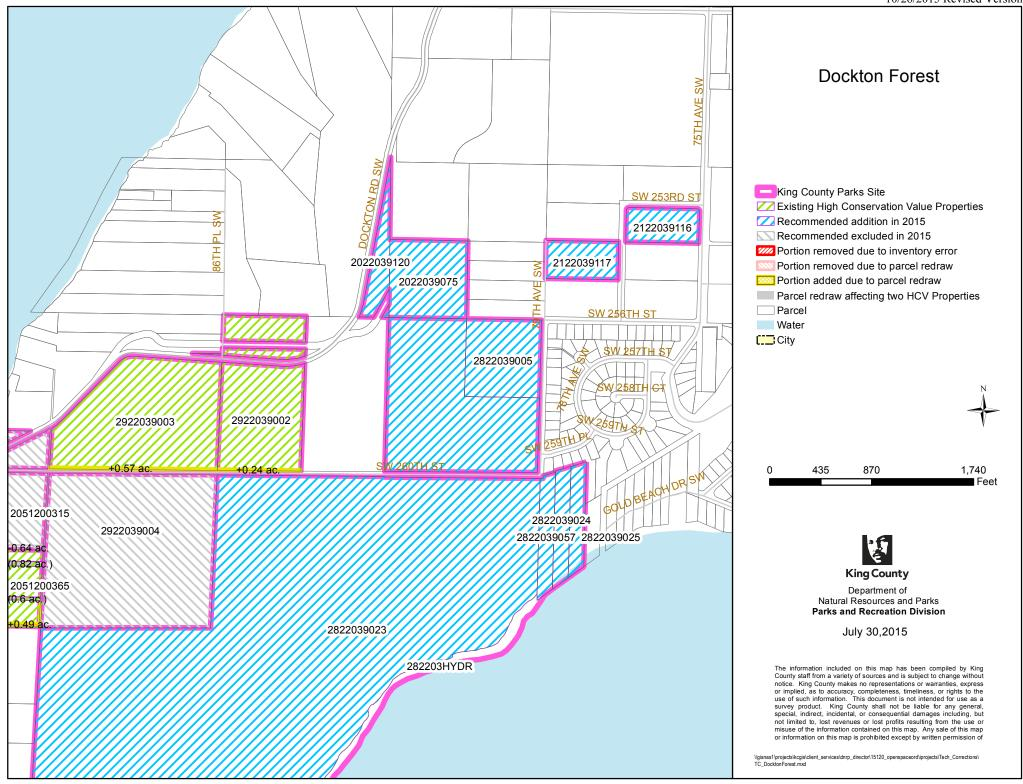


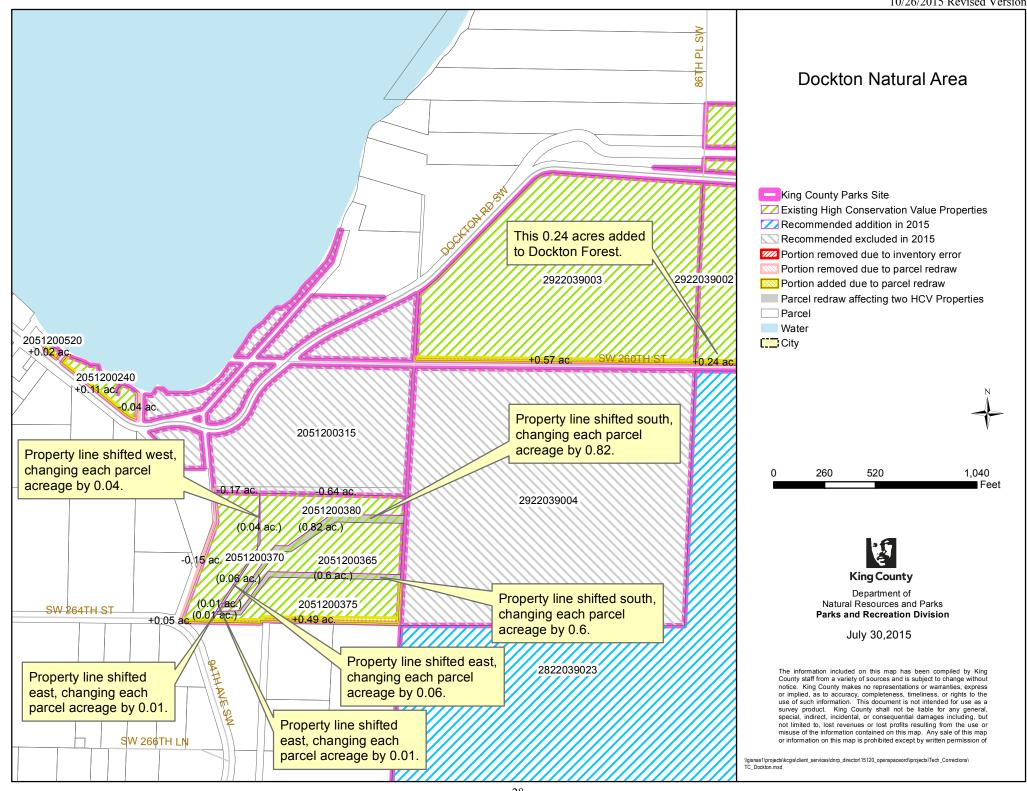


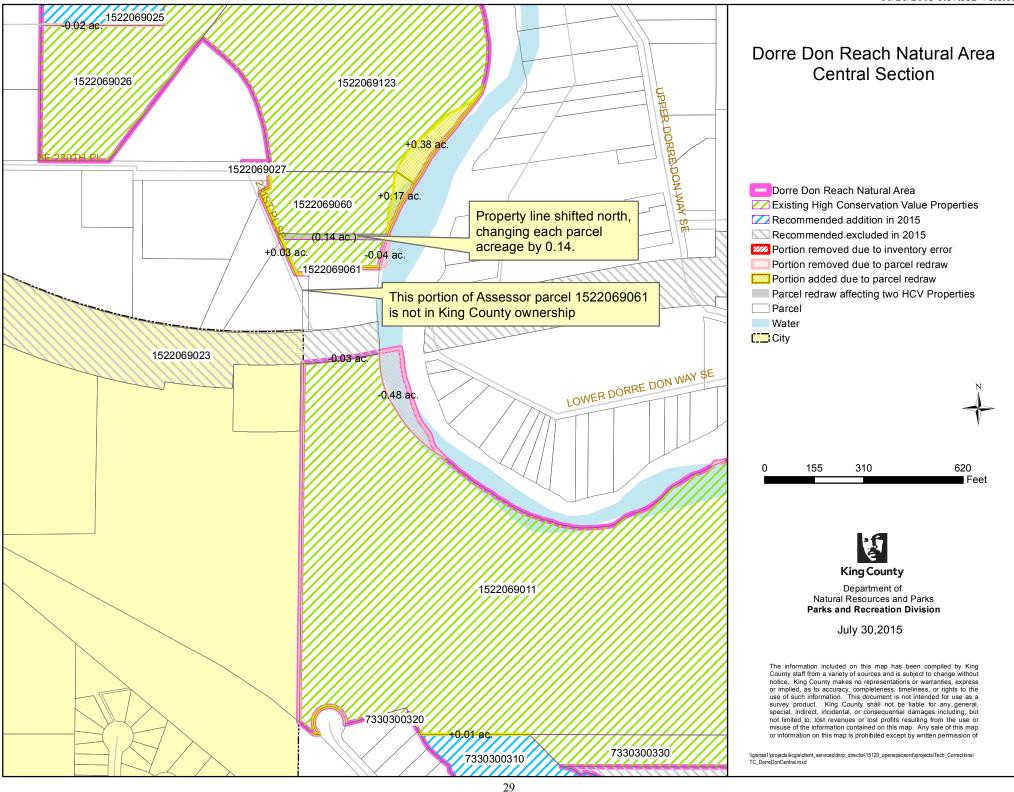


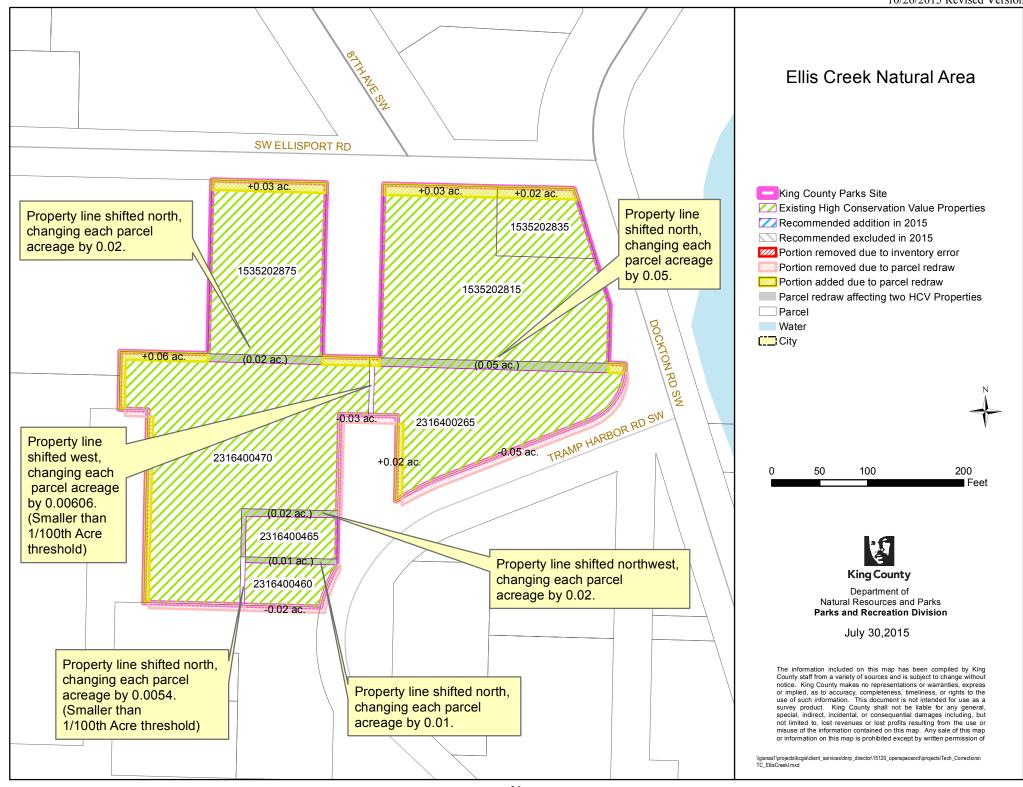


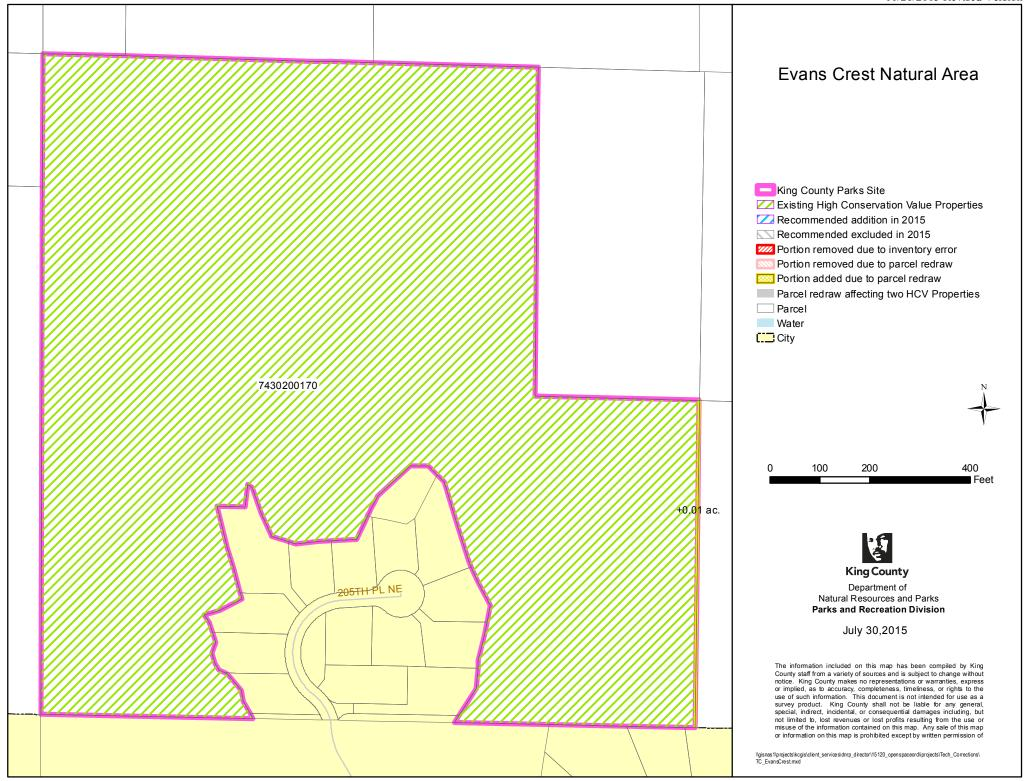


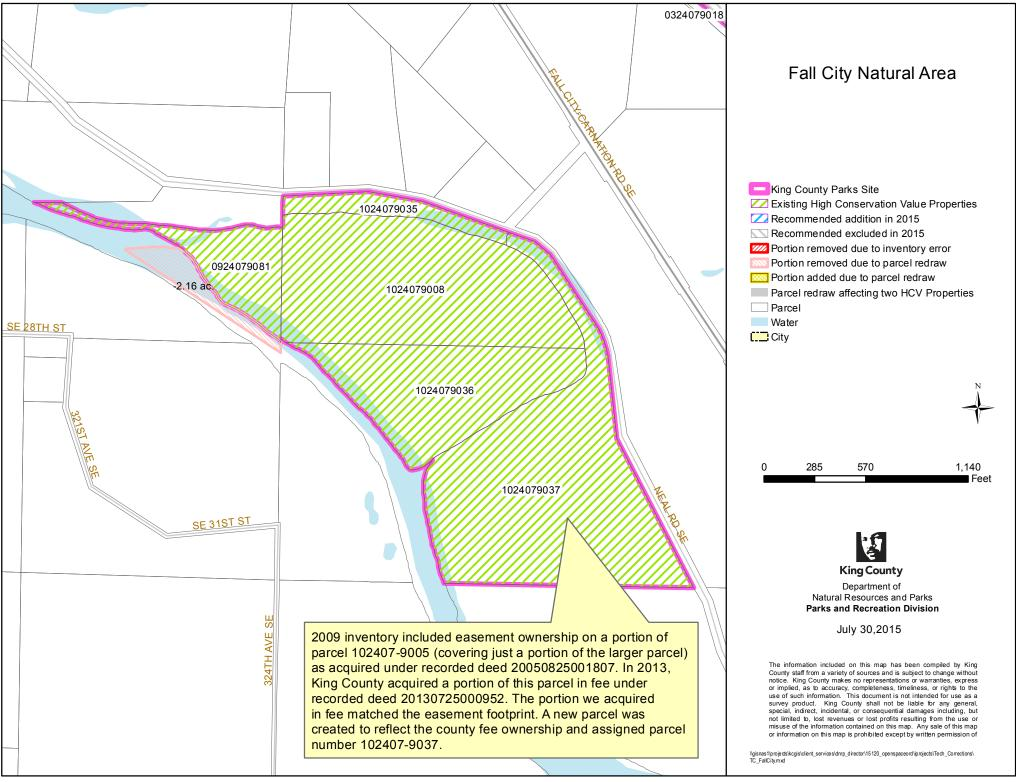


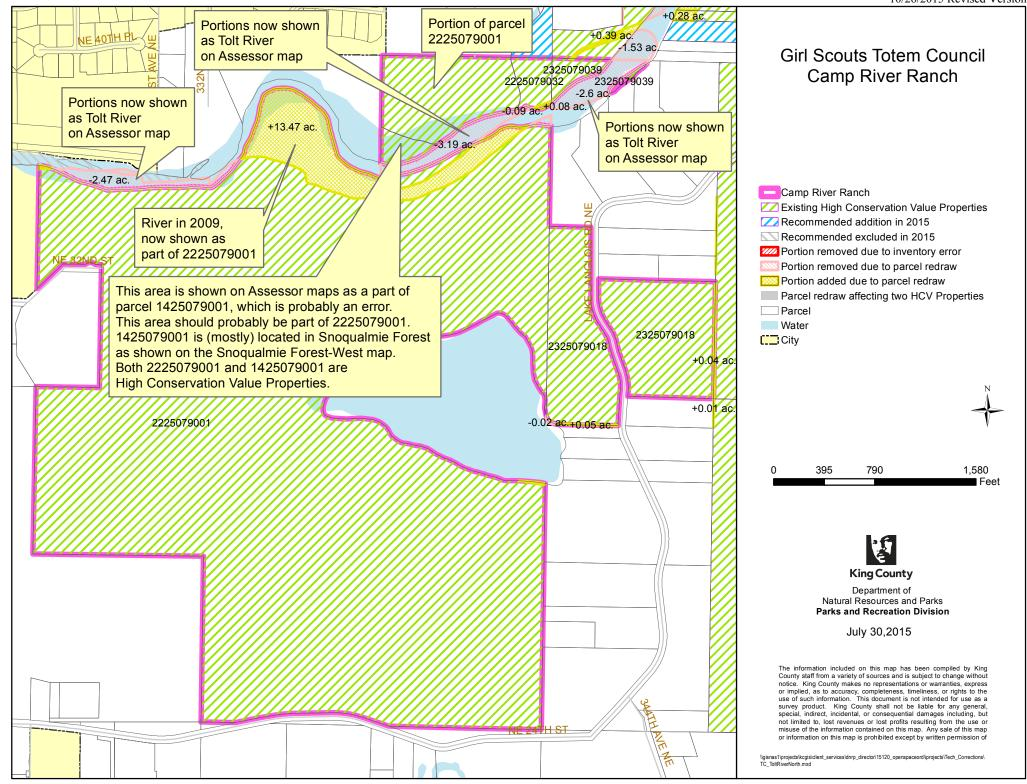


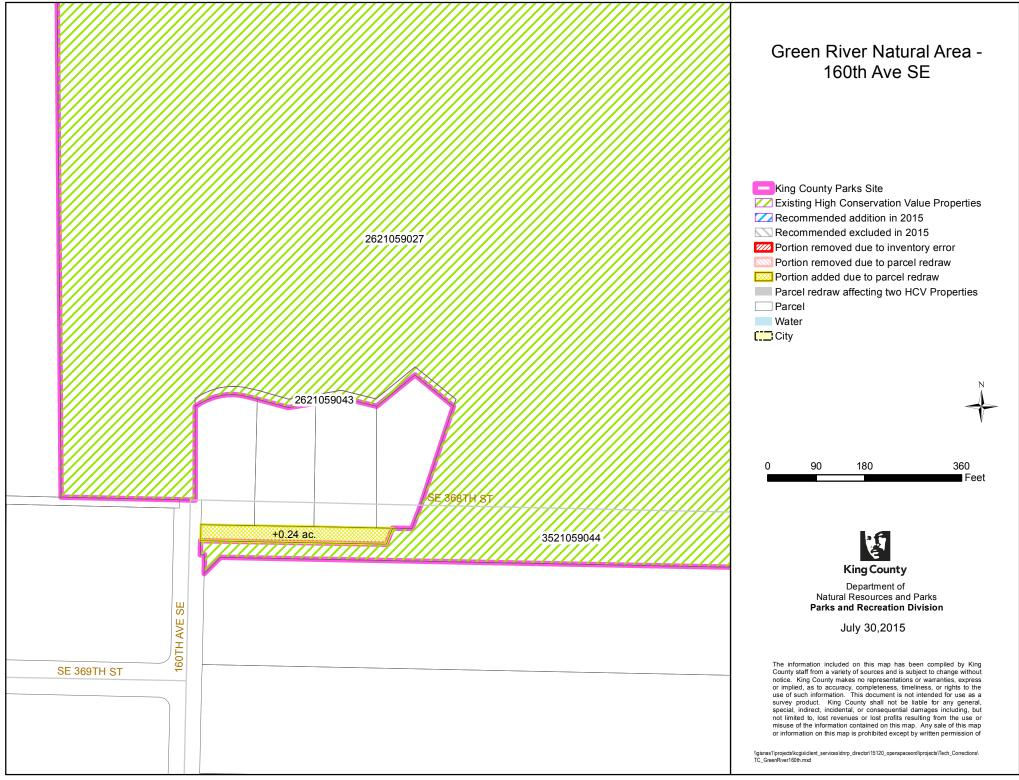


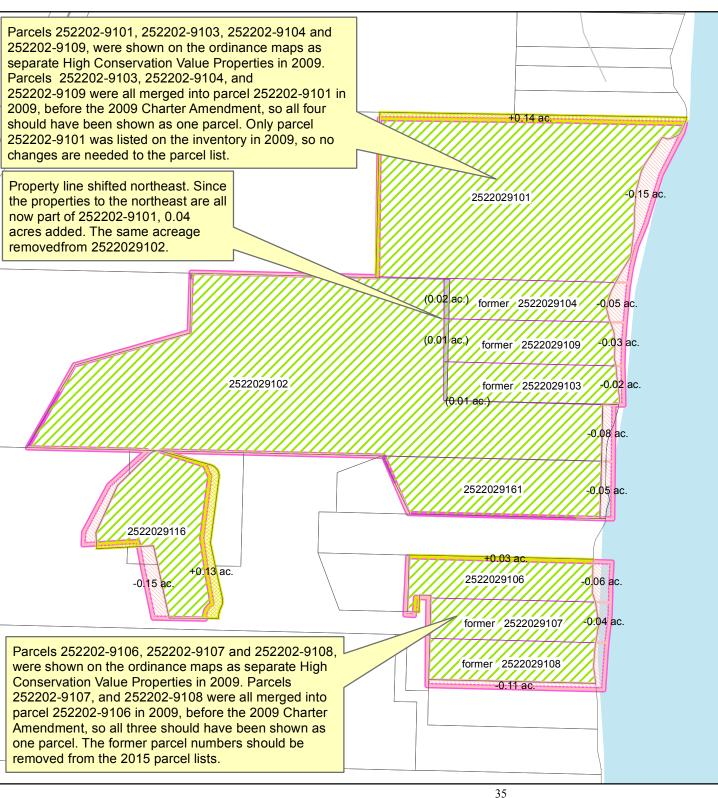




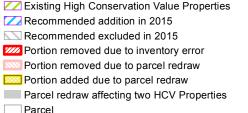








Inspiration Point Natural Area



Inspiration Point Natural Area

Water

City





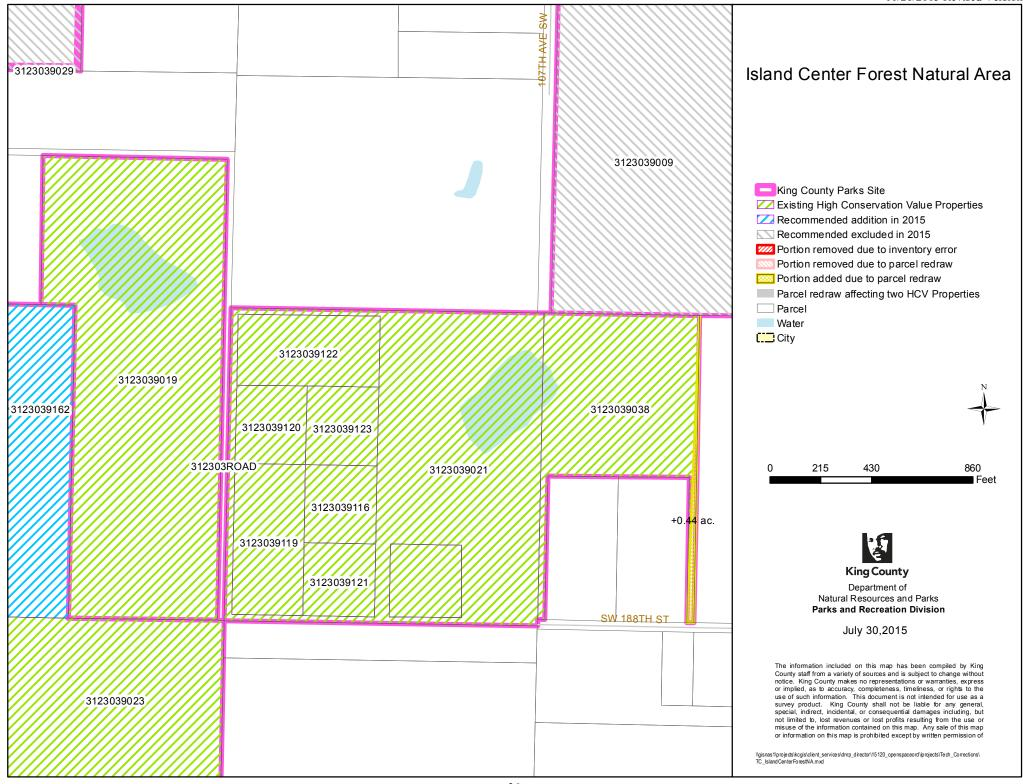


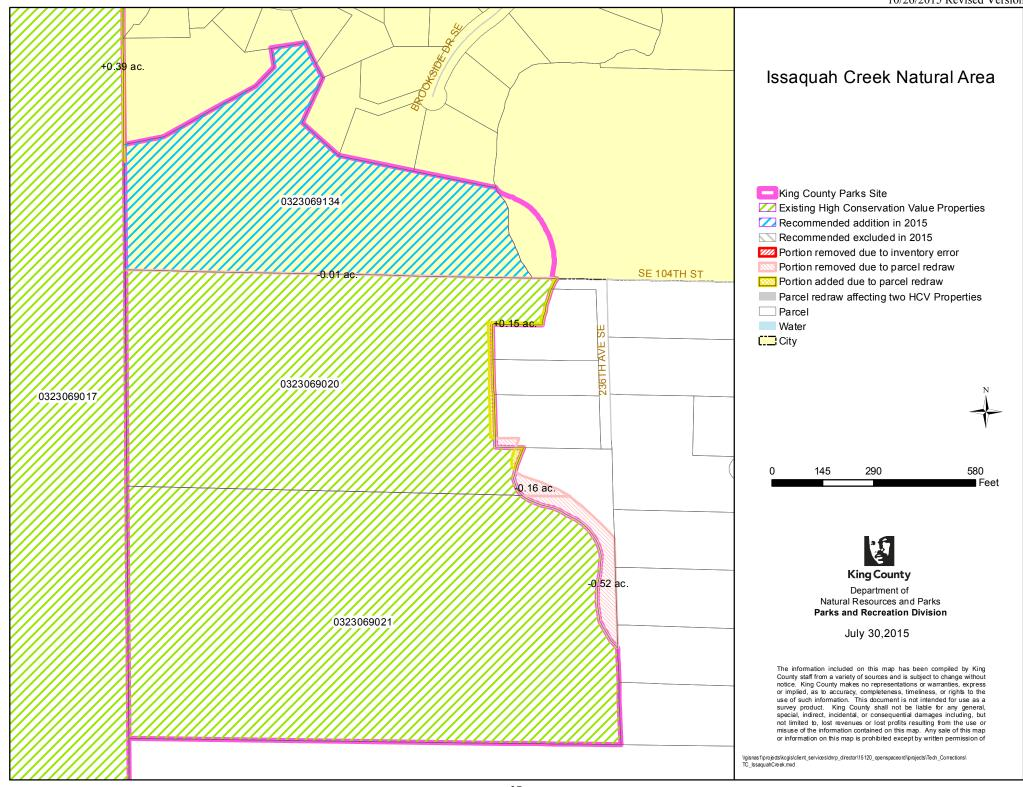
Department of Natural Resources and Parks Parks and Recreation Division

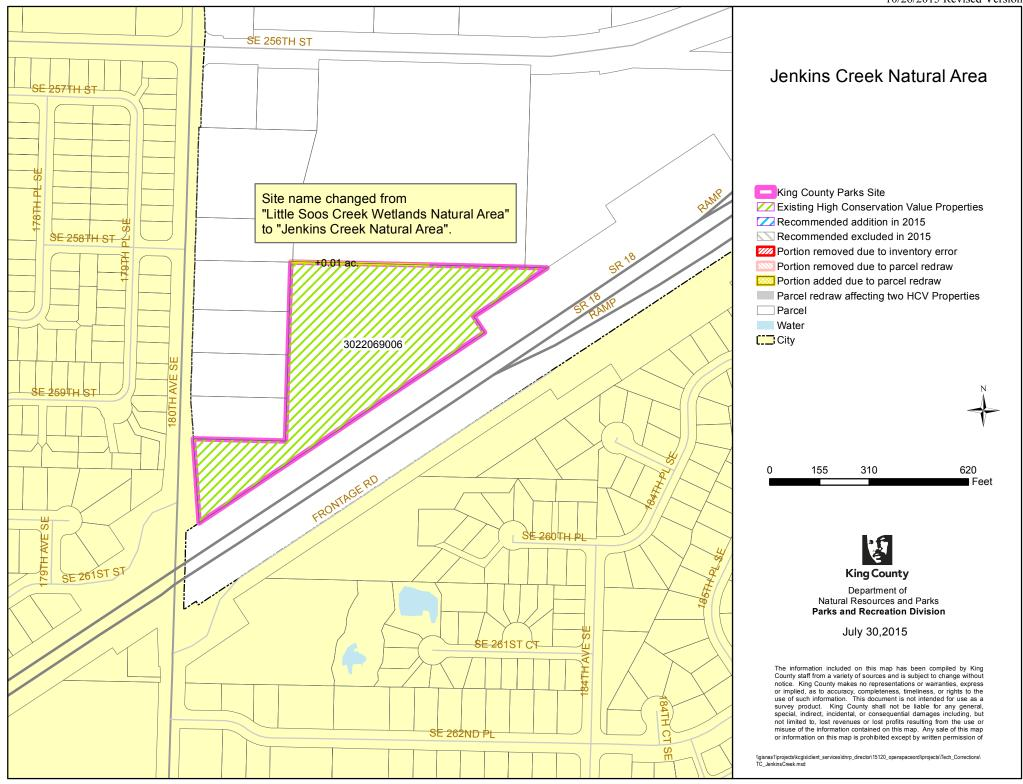
July 30,2015

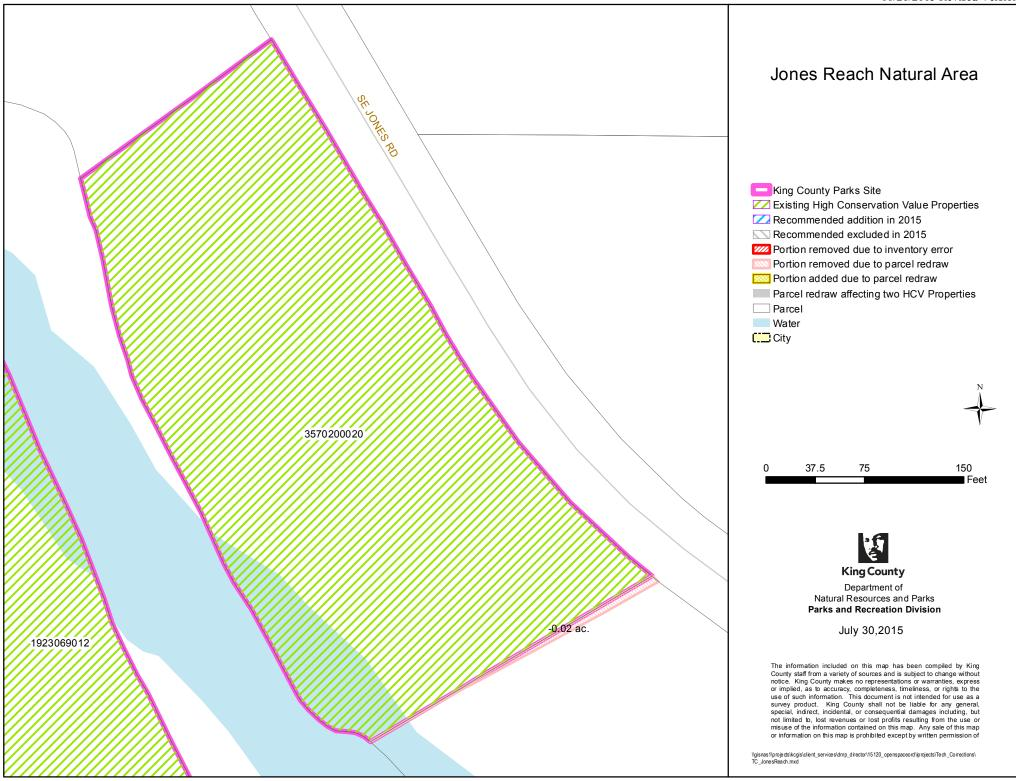
The information included on this map has been compiled by King County staff from a variety of sources and is subject to change without notice. King County makes no representations or warranties, express or implied, as to accuracy, completeness, timeliness, or rights to the use of such information. This document is not intended for use as a survey product. King County shall not be liable for any general, special, indirect, incidental, or consequential damages including, but not limited to, lost revenues or lost profits resulting from the use or misuse of the information contained on this map. Any sale of this map or information on this map is prohibited except by written permission of

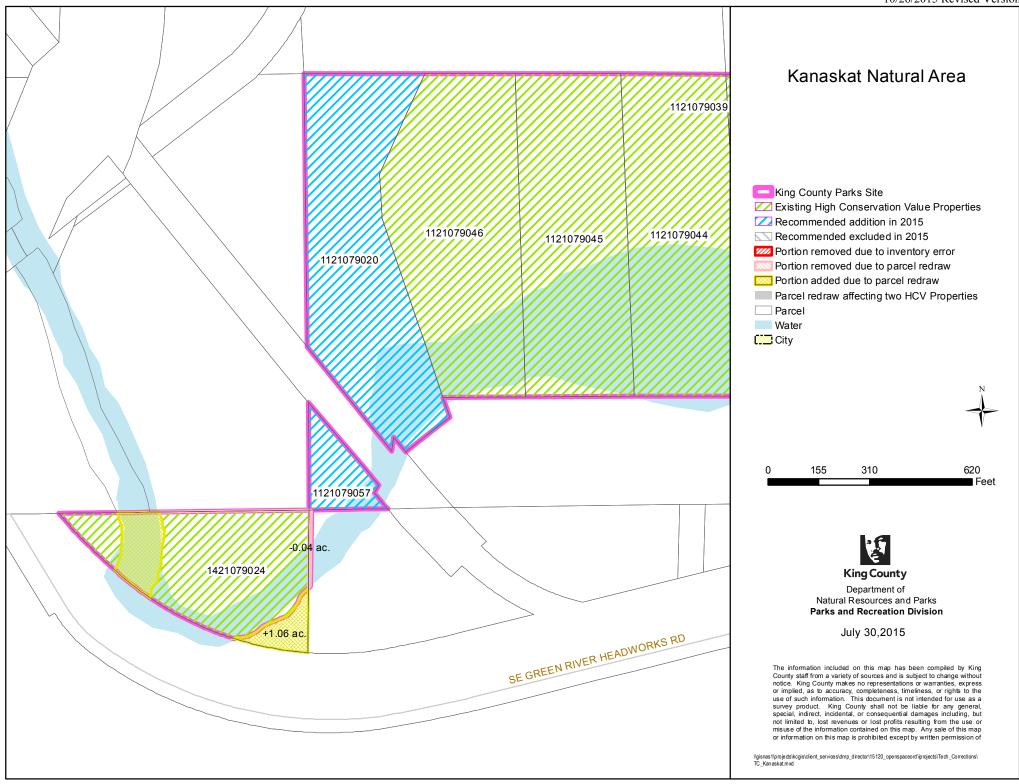
\laisnas1\projects\kcgis\client_services\dnrp_director\15120_openspaceord\iprojects\Tech_Corrections\

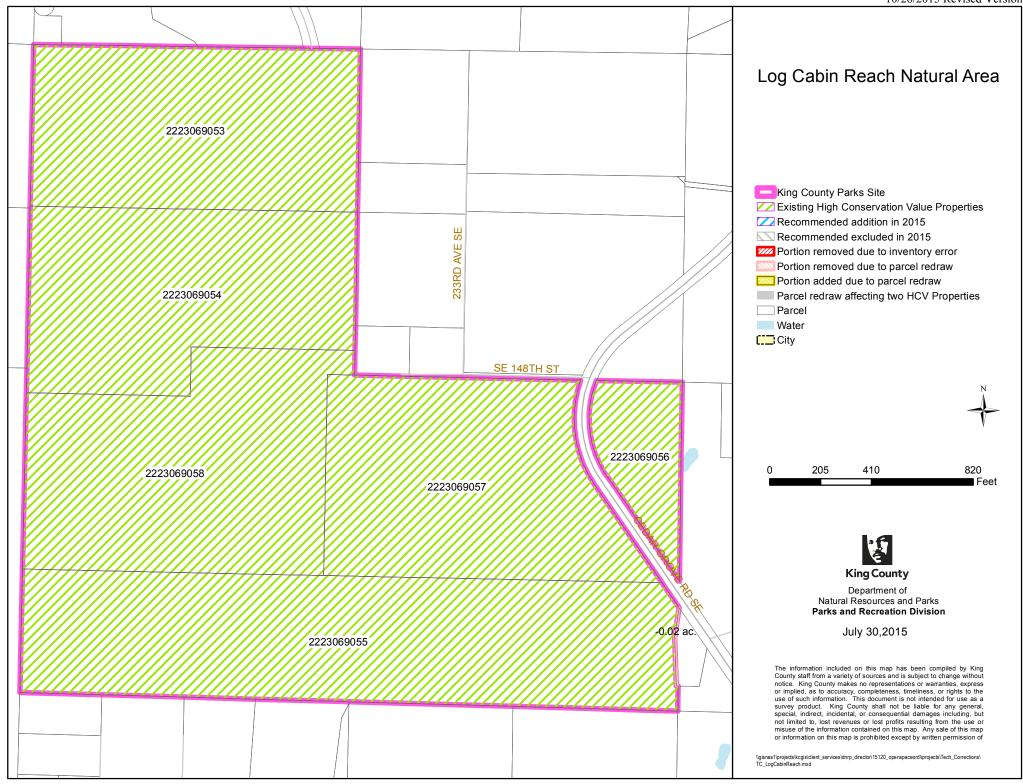


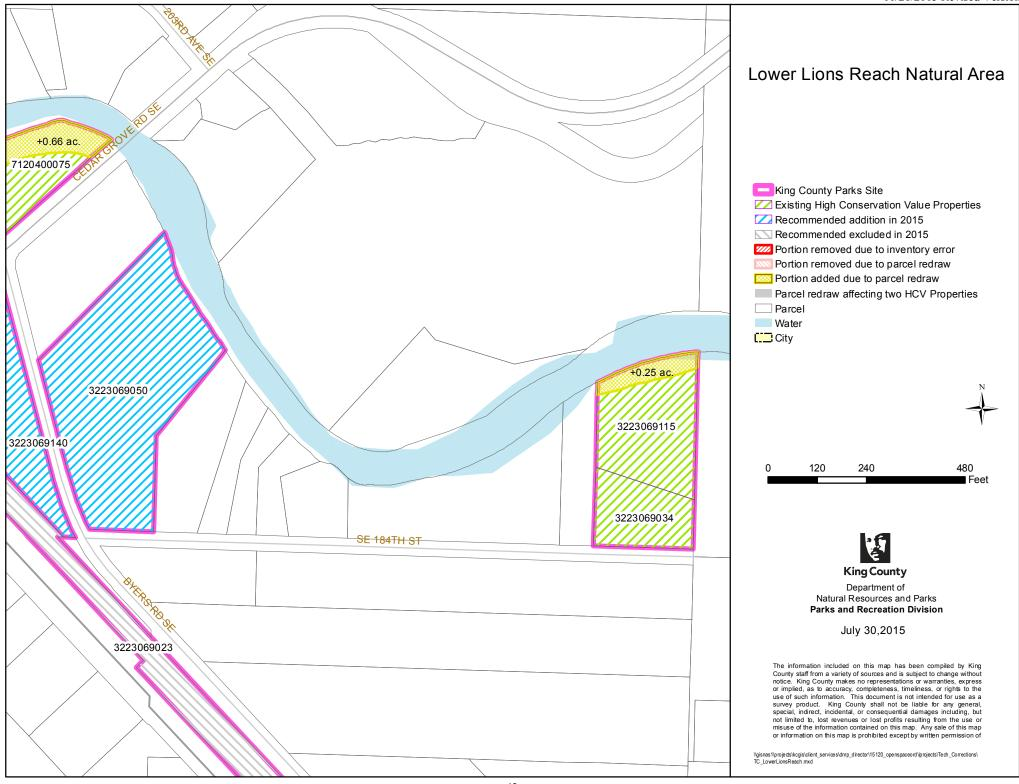


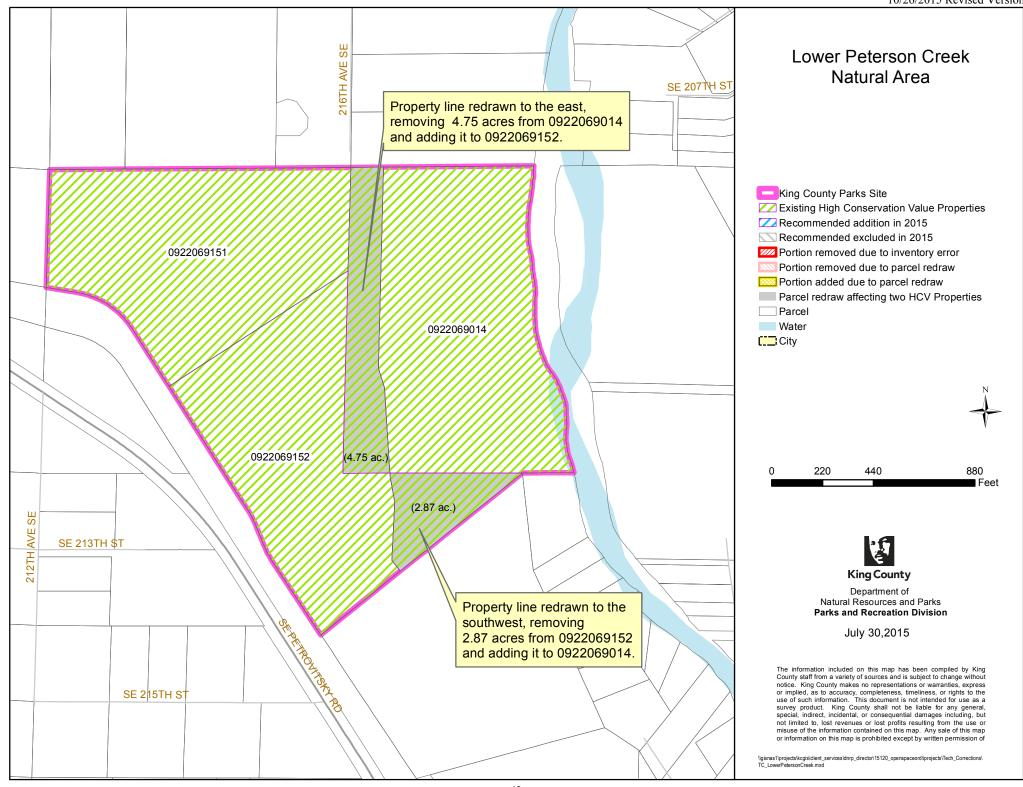


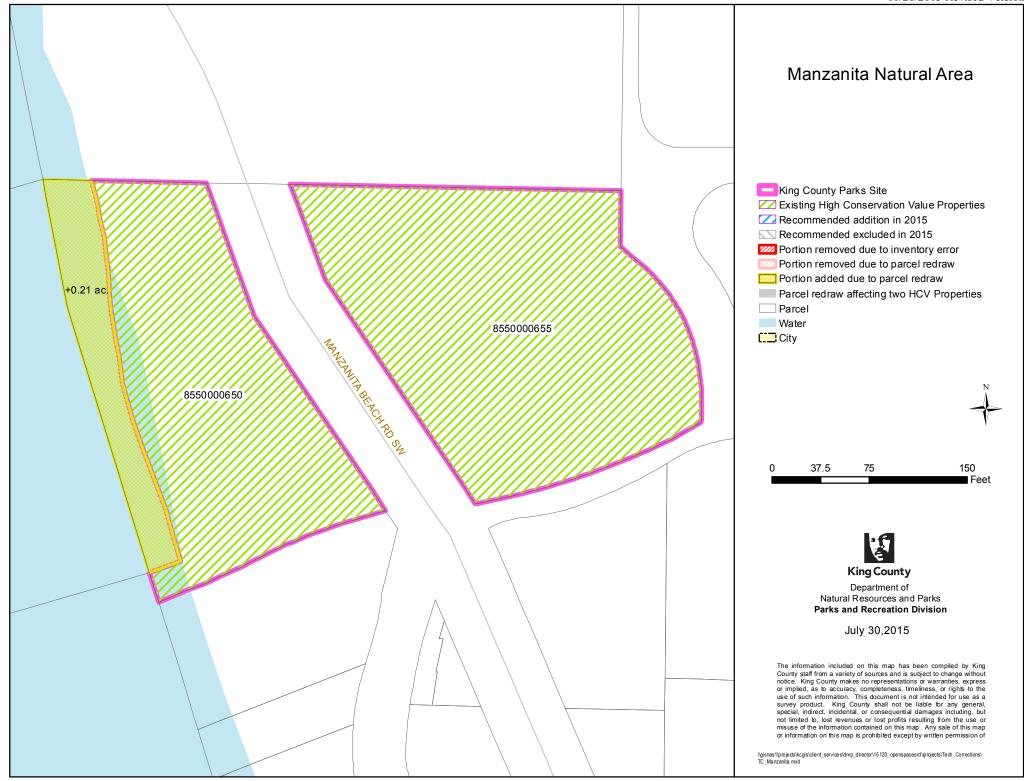


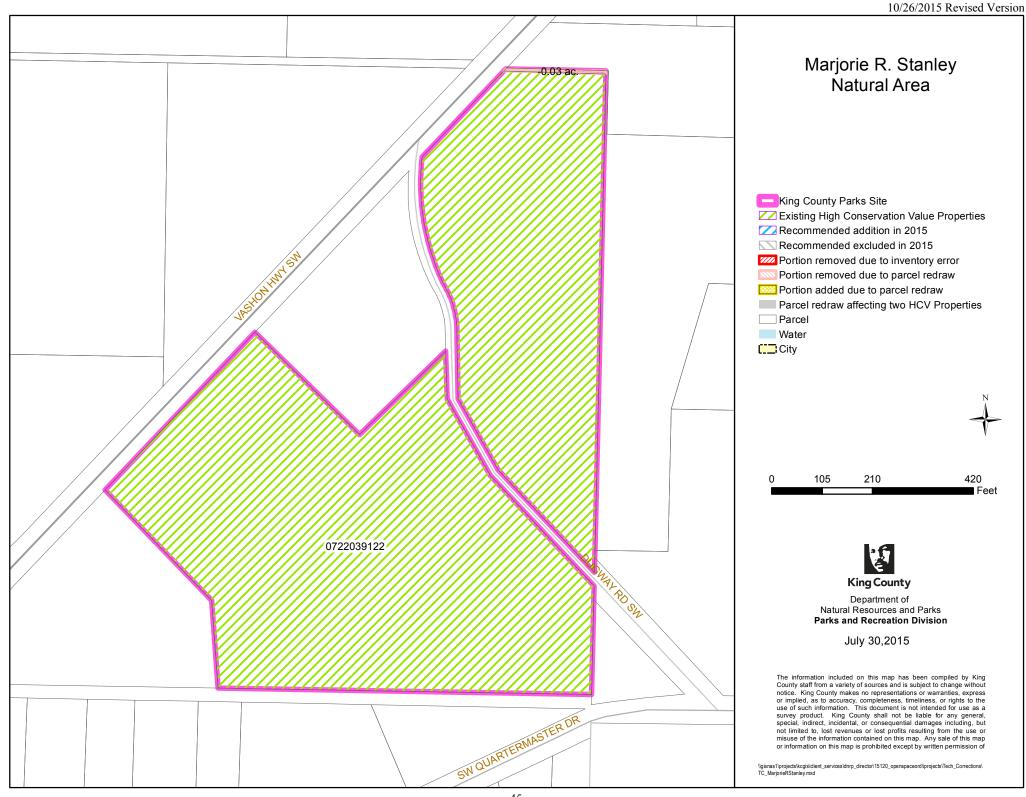


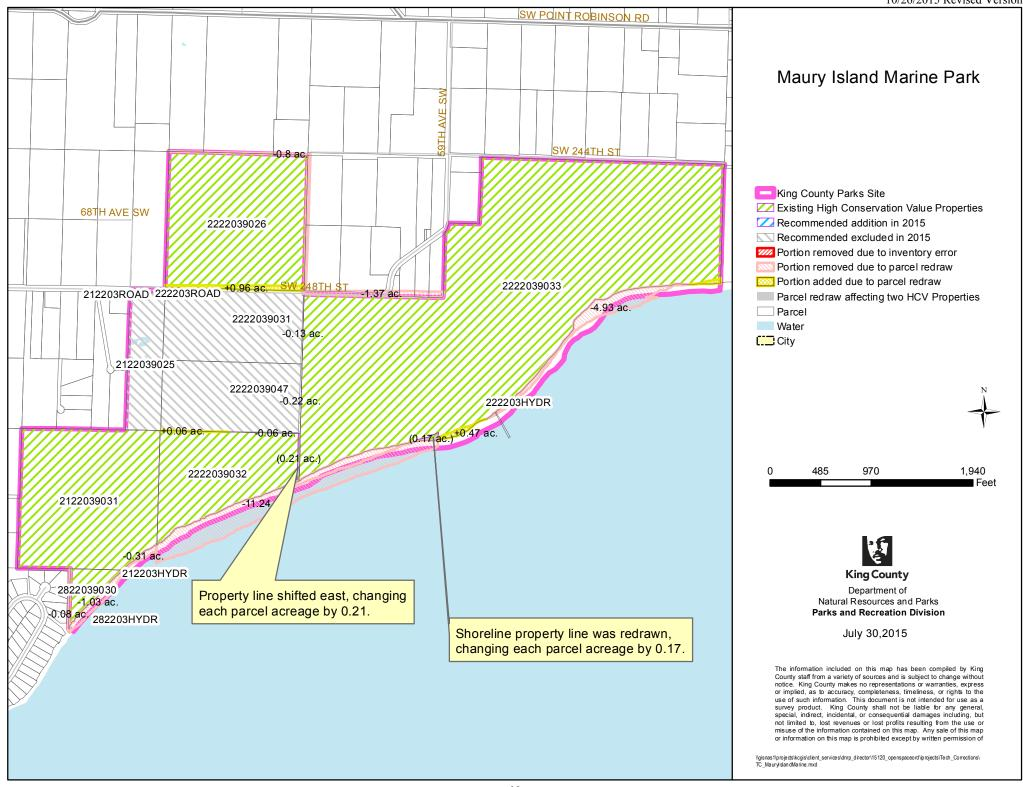


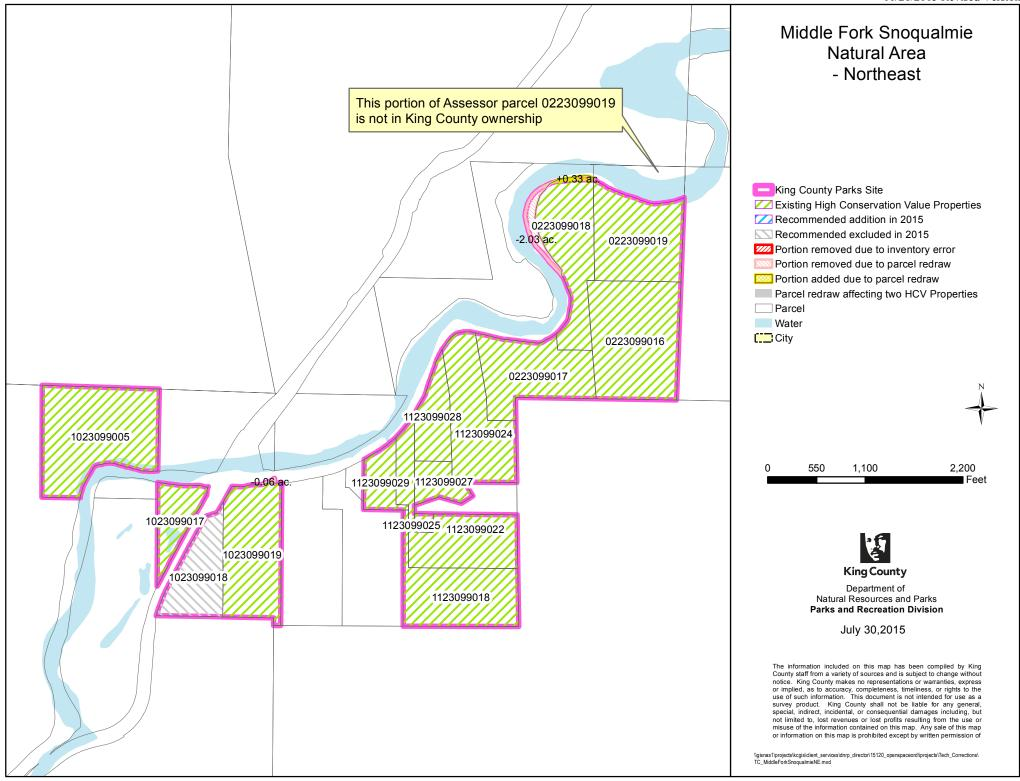


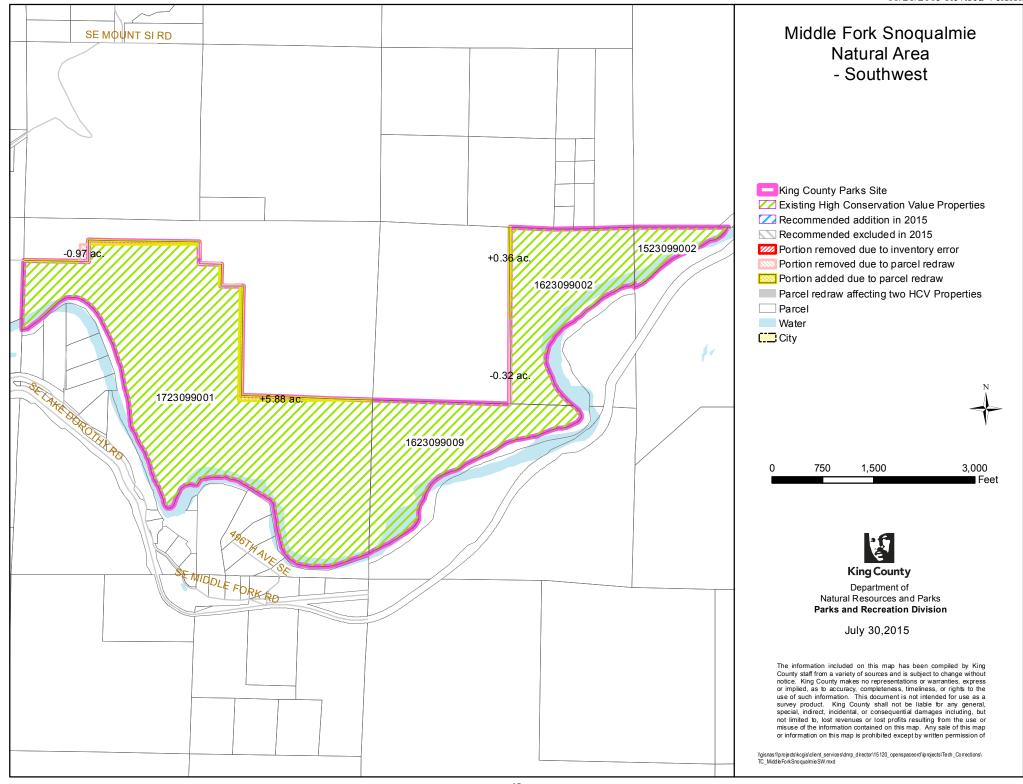


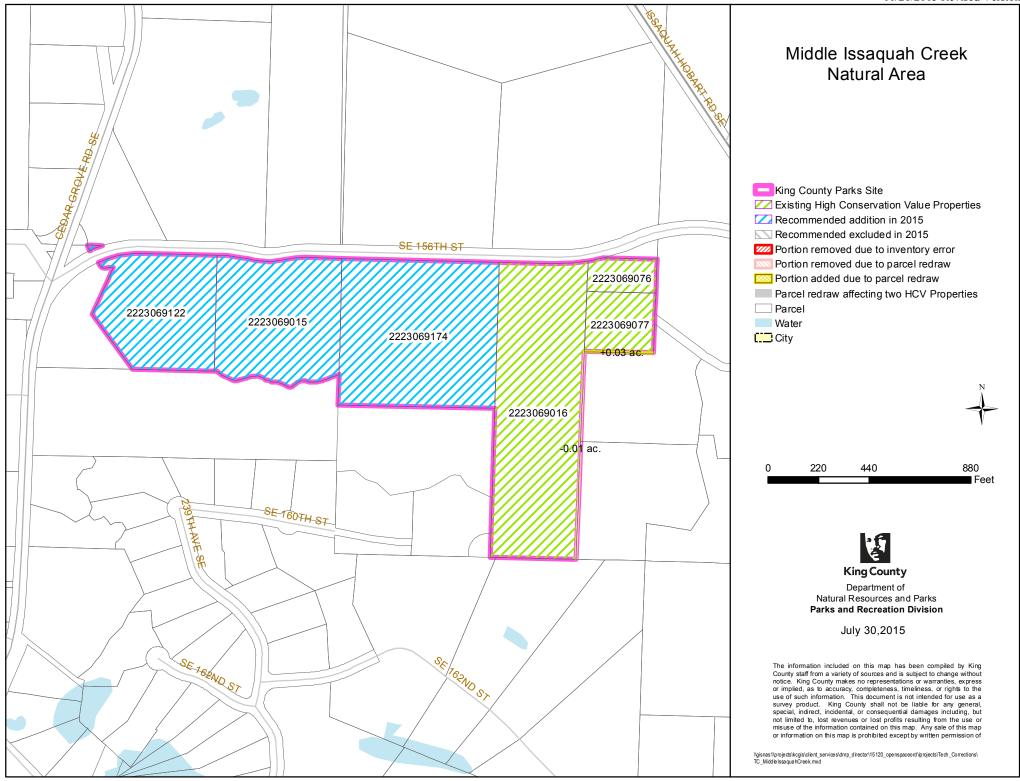


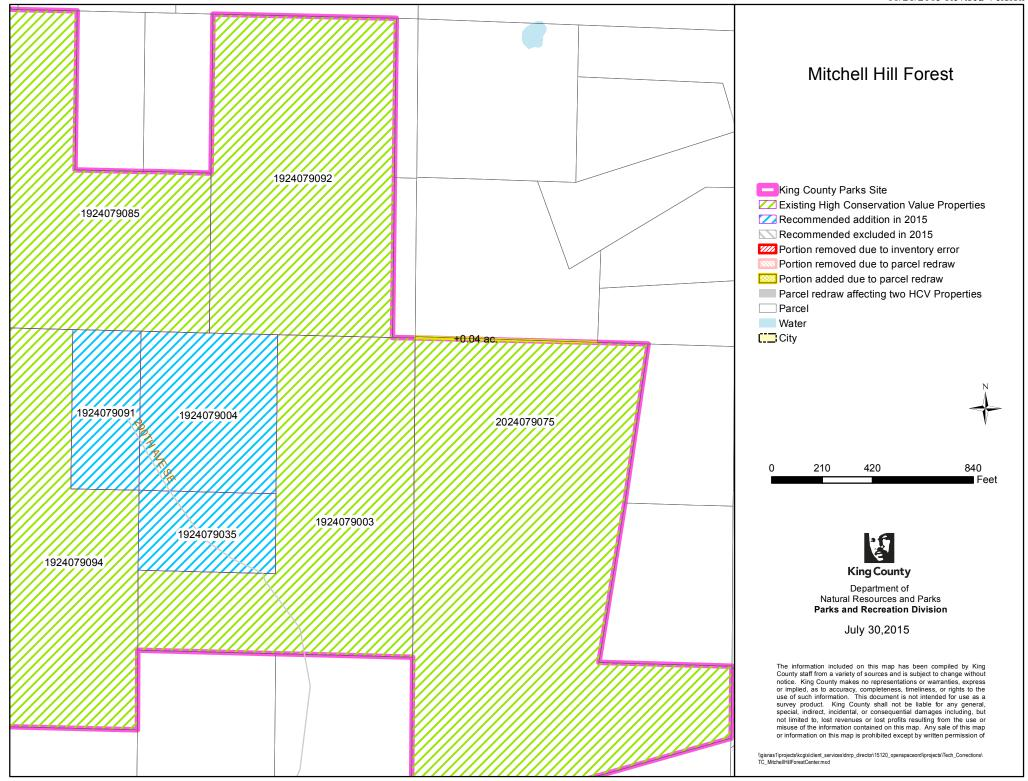


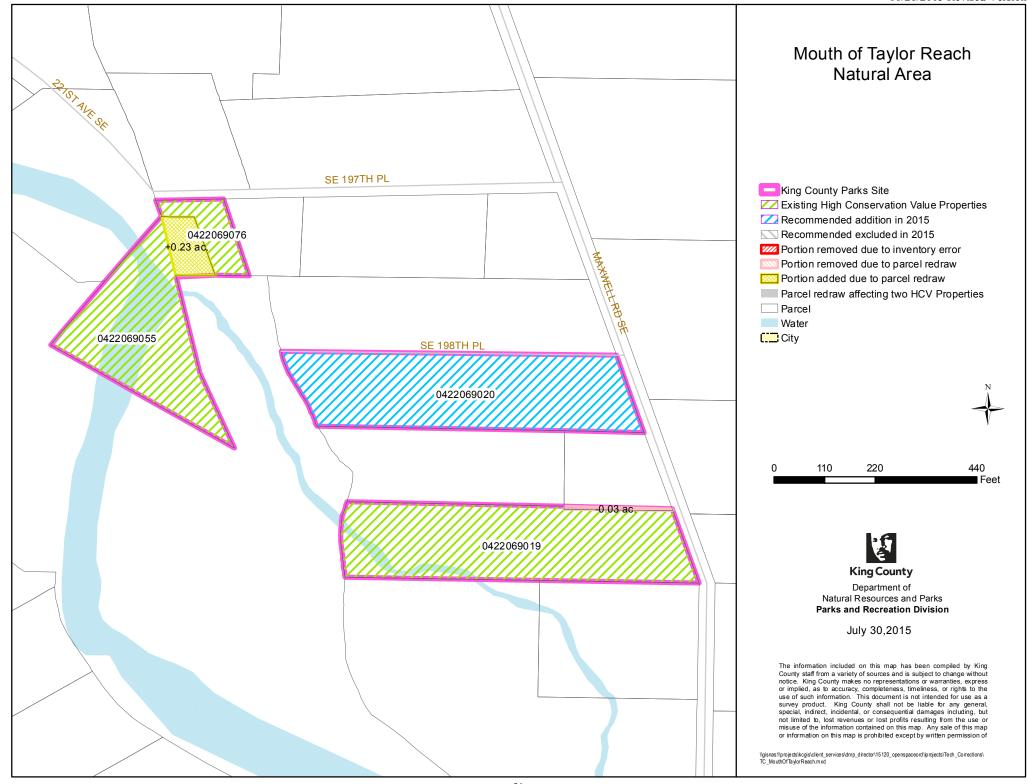


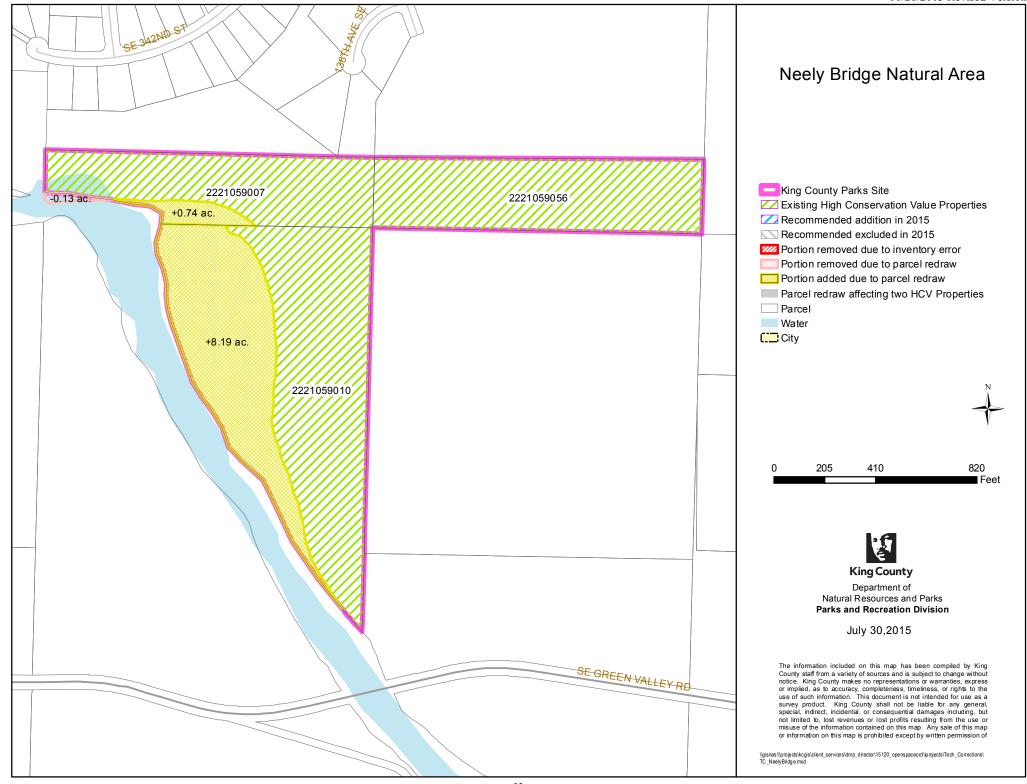


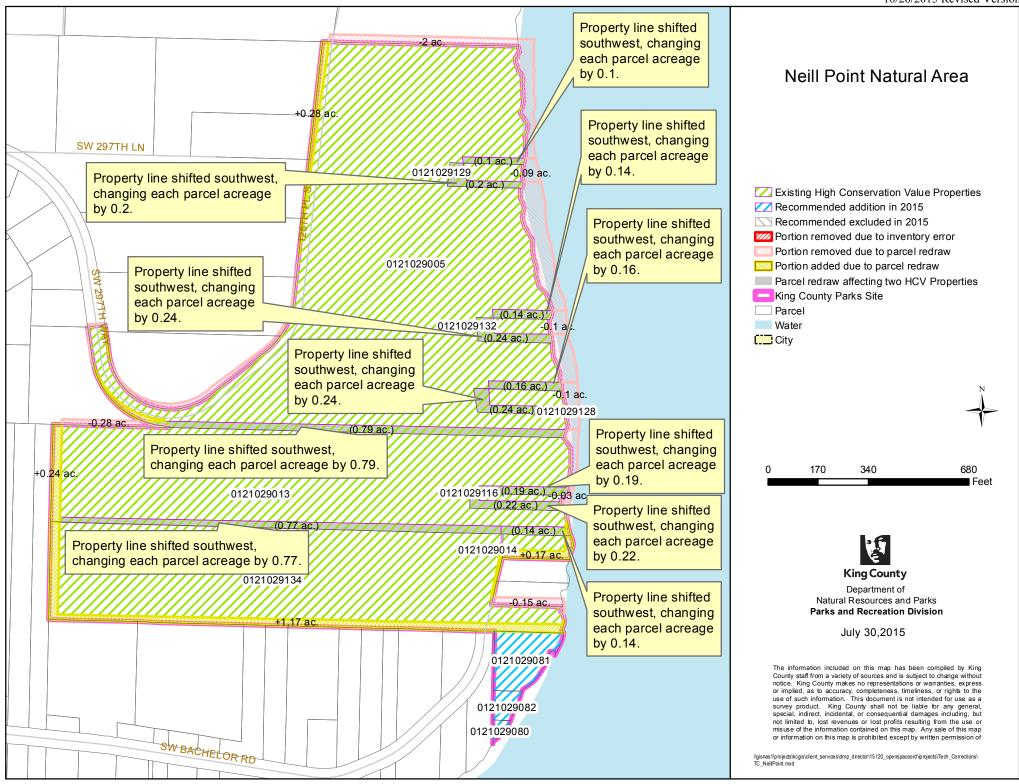


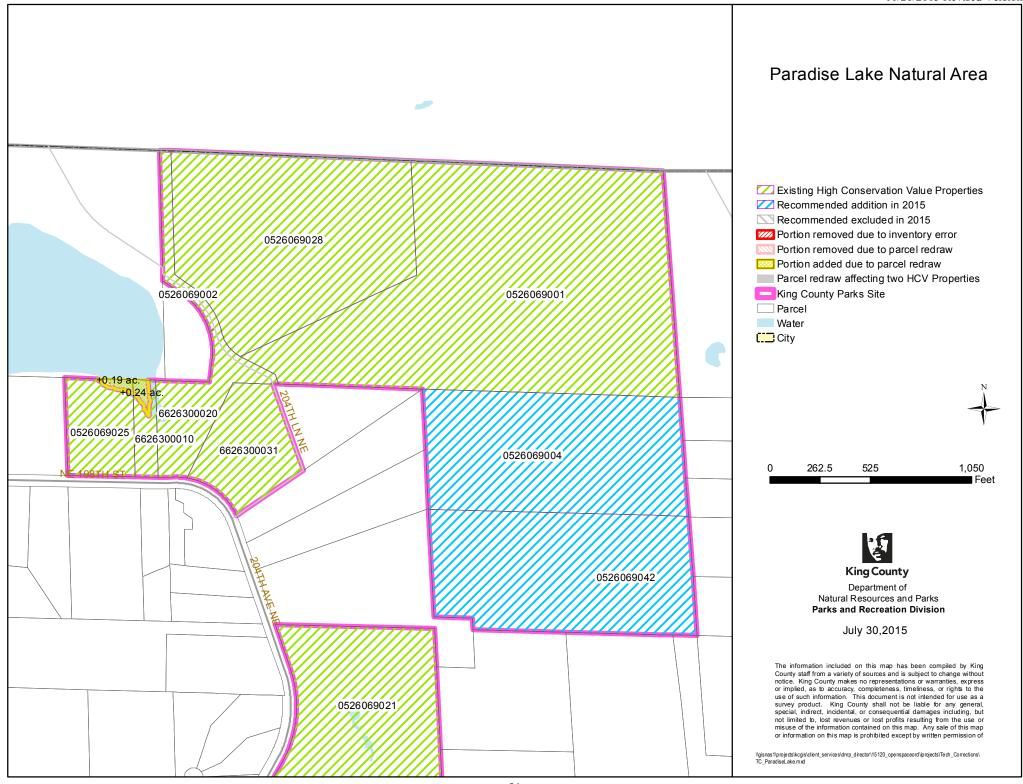


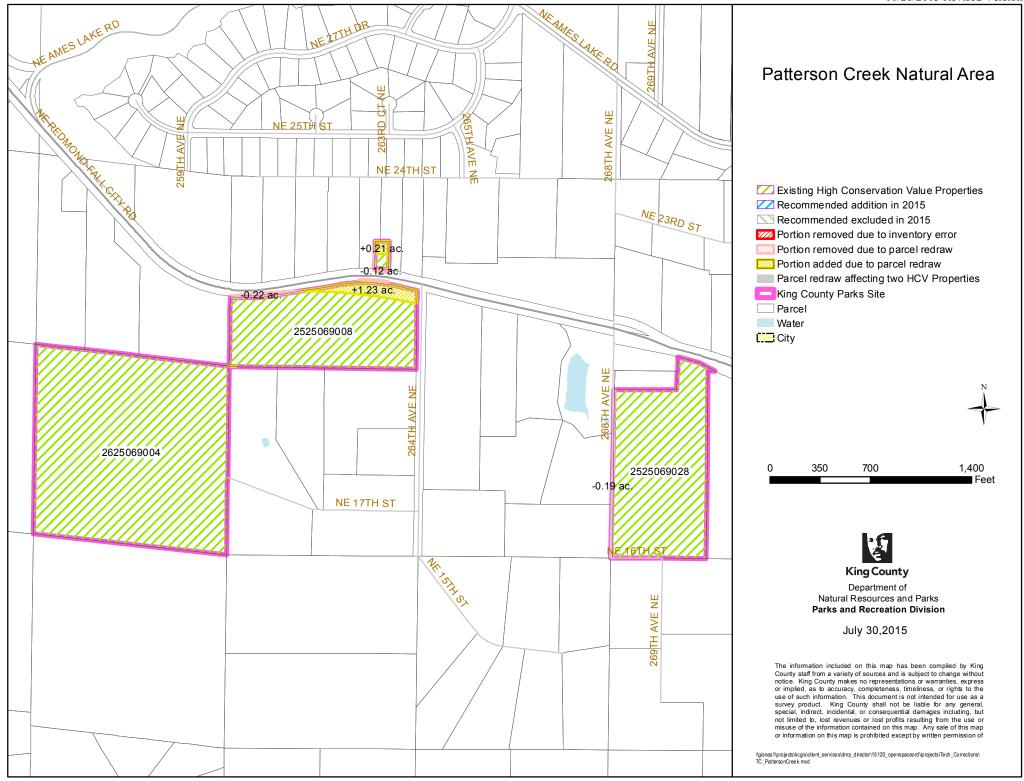


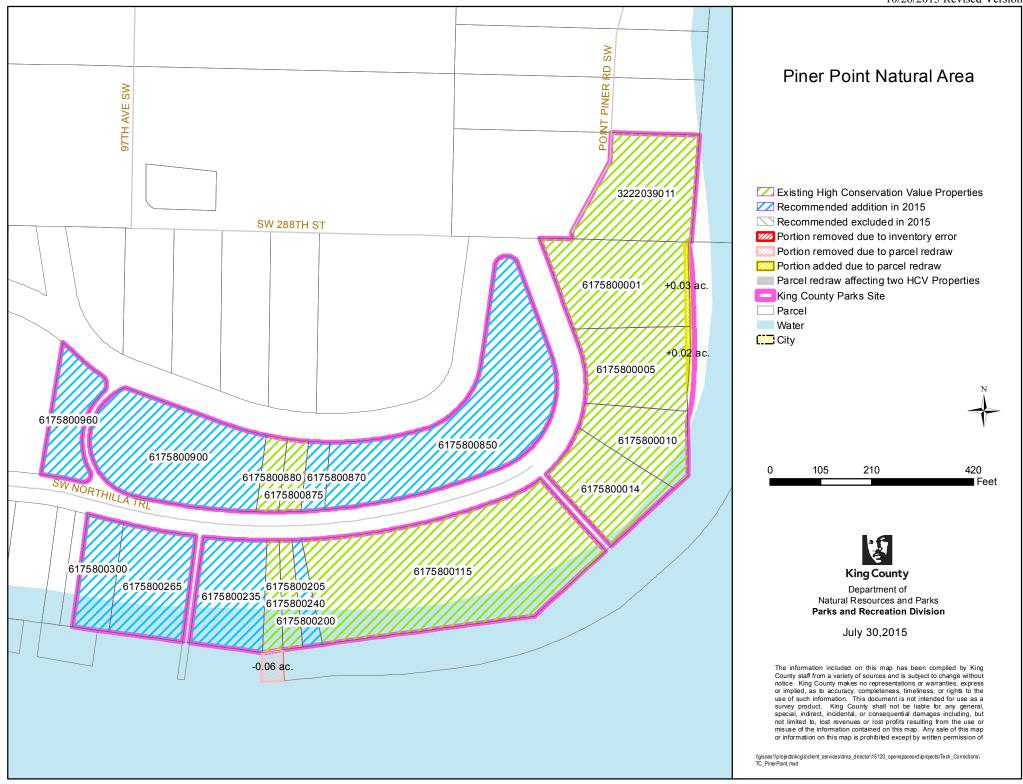


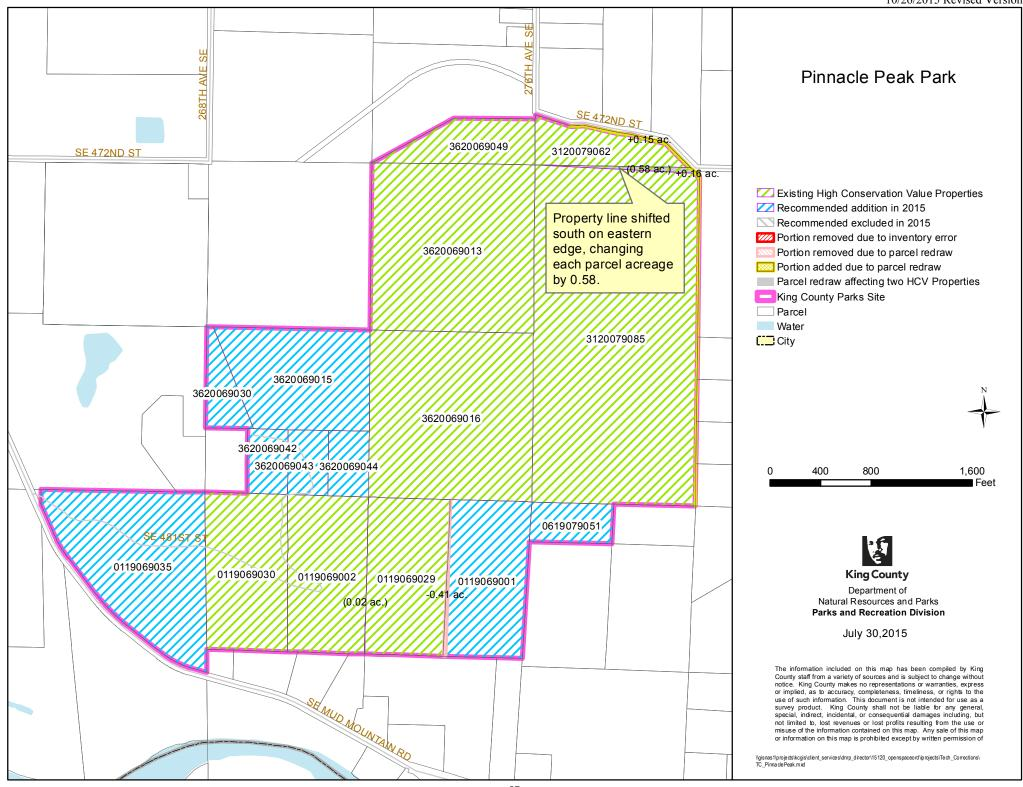


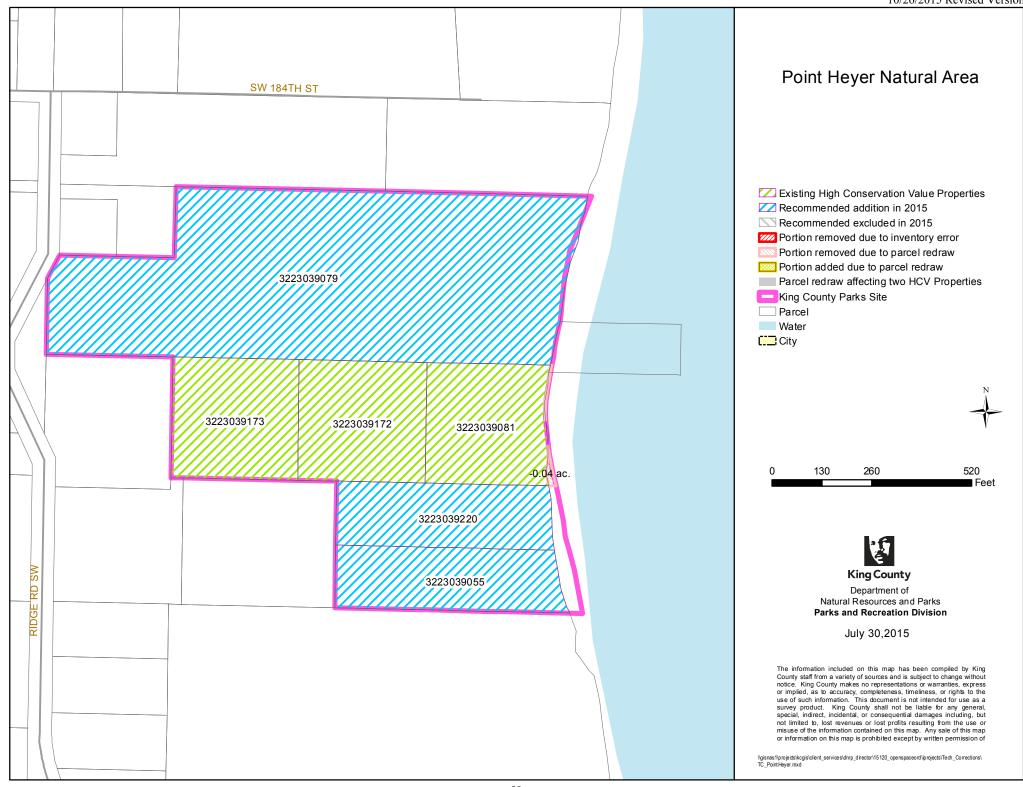


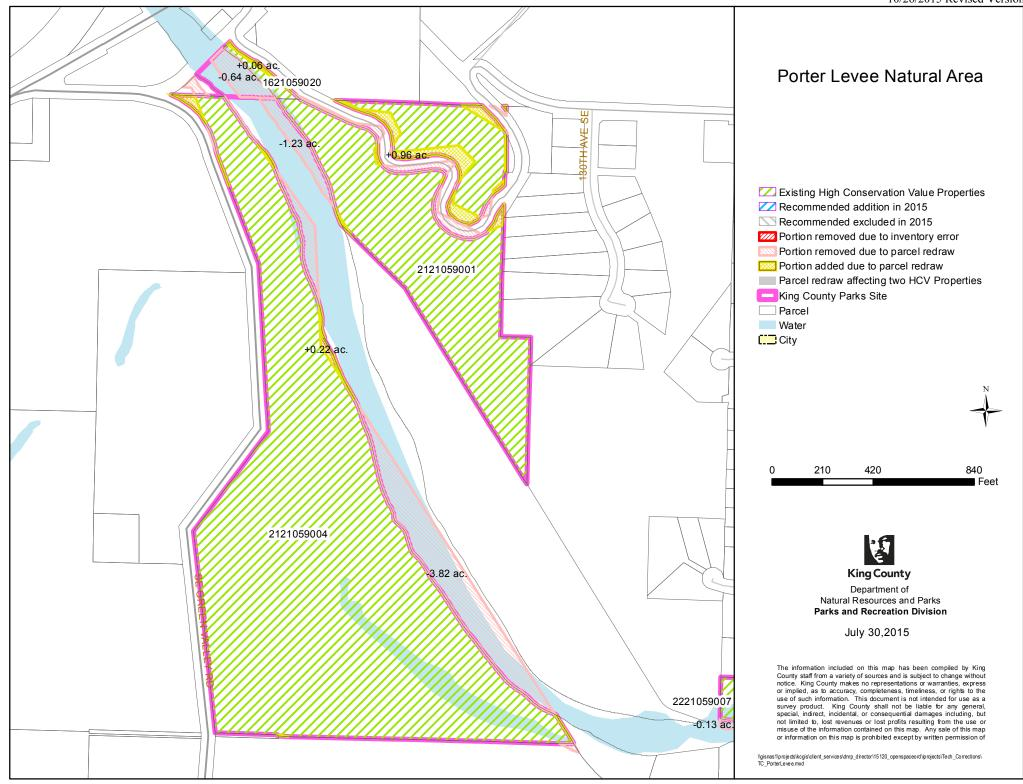


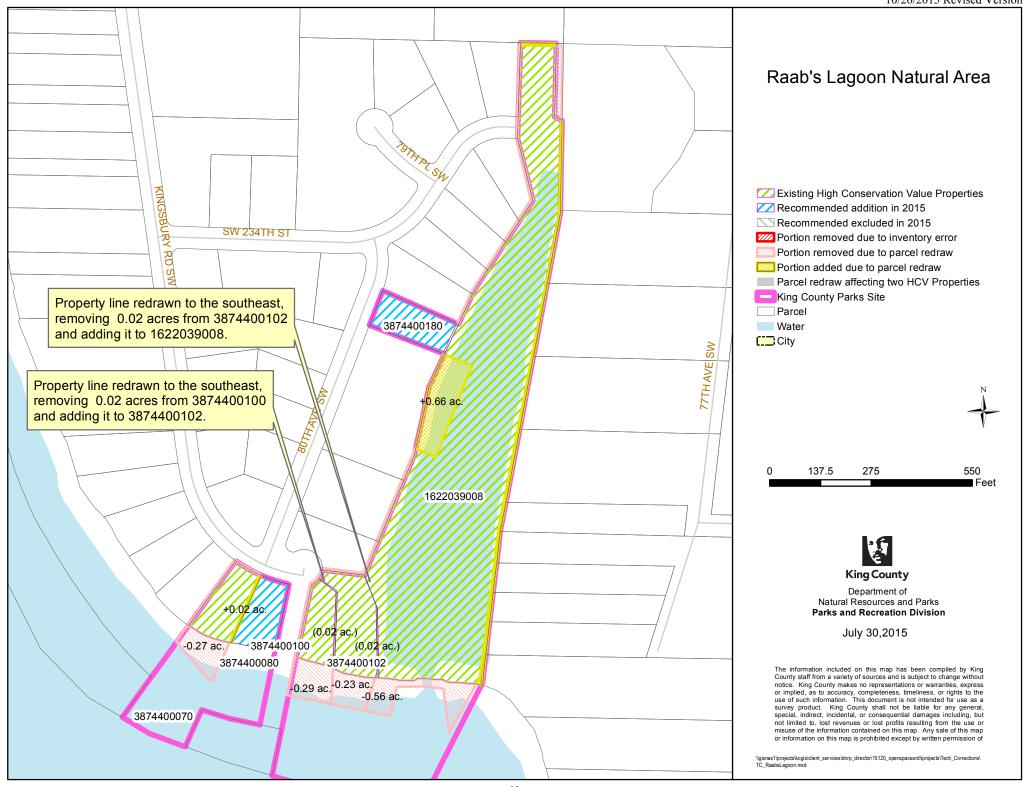


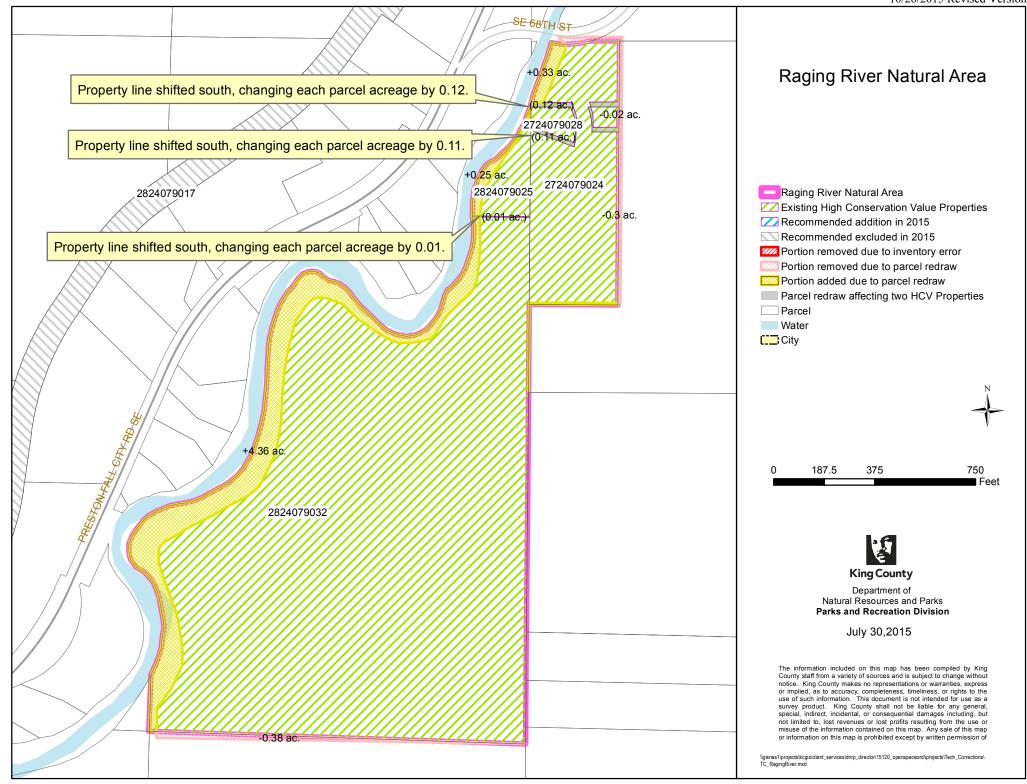


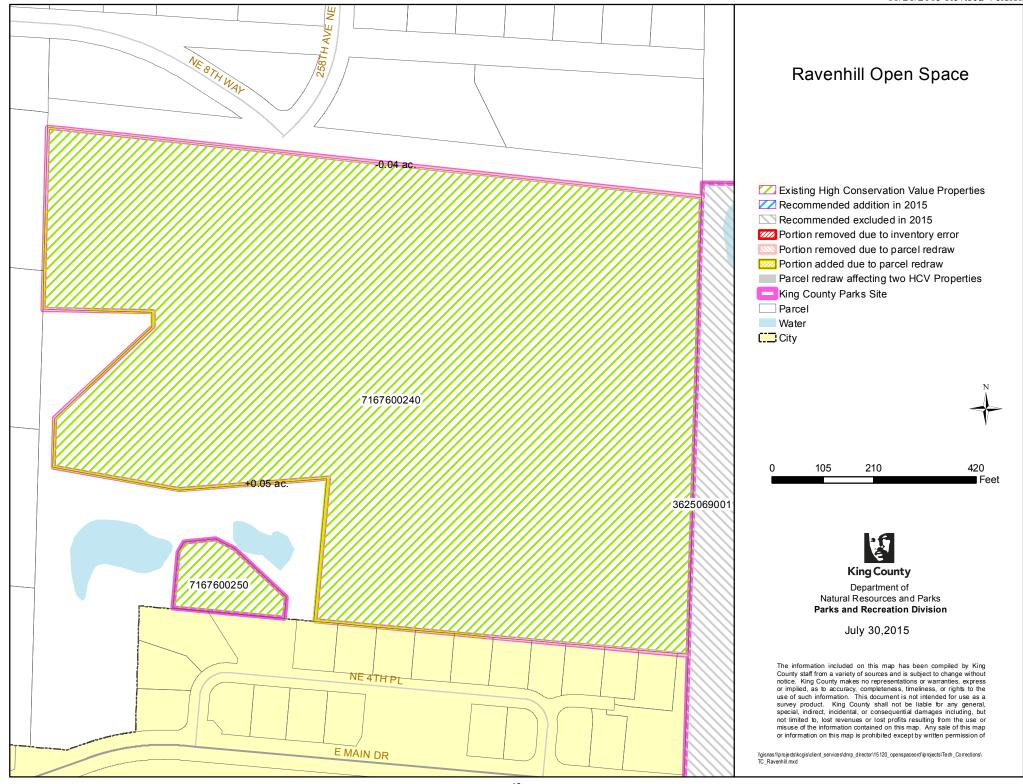


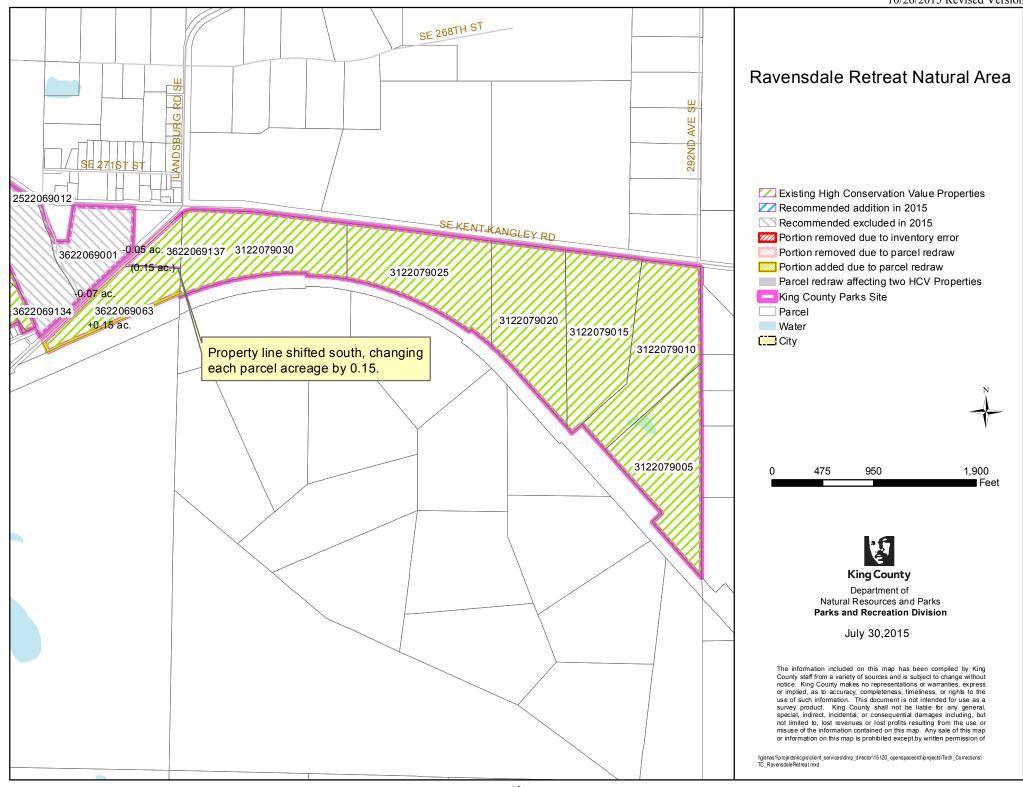


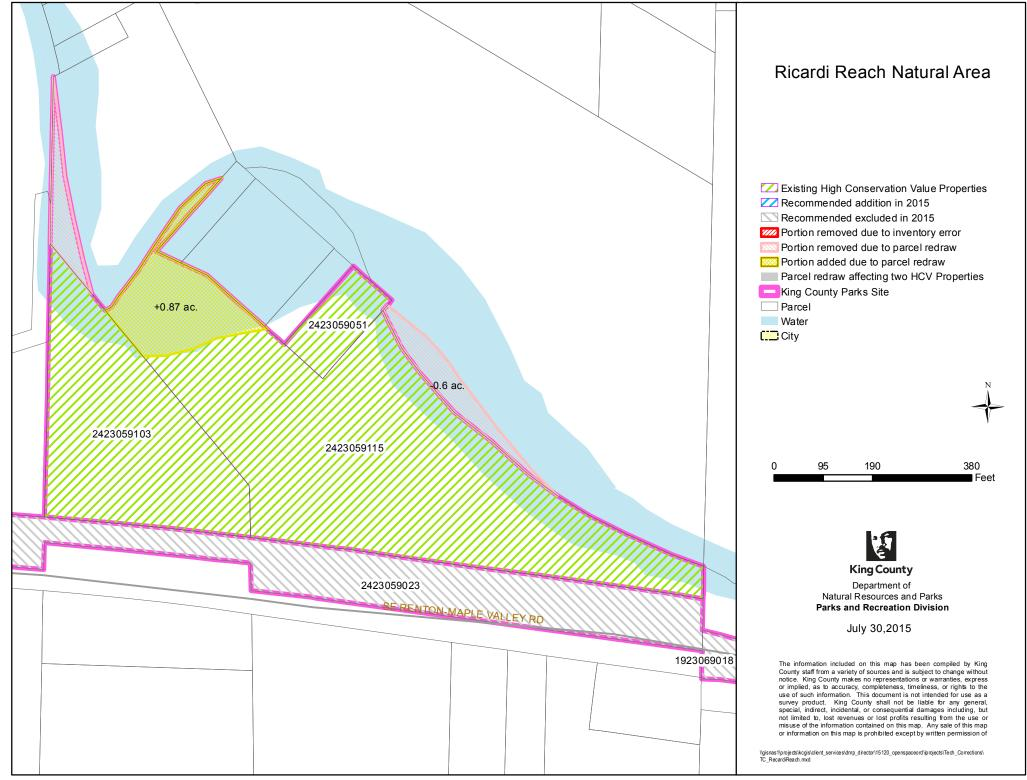


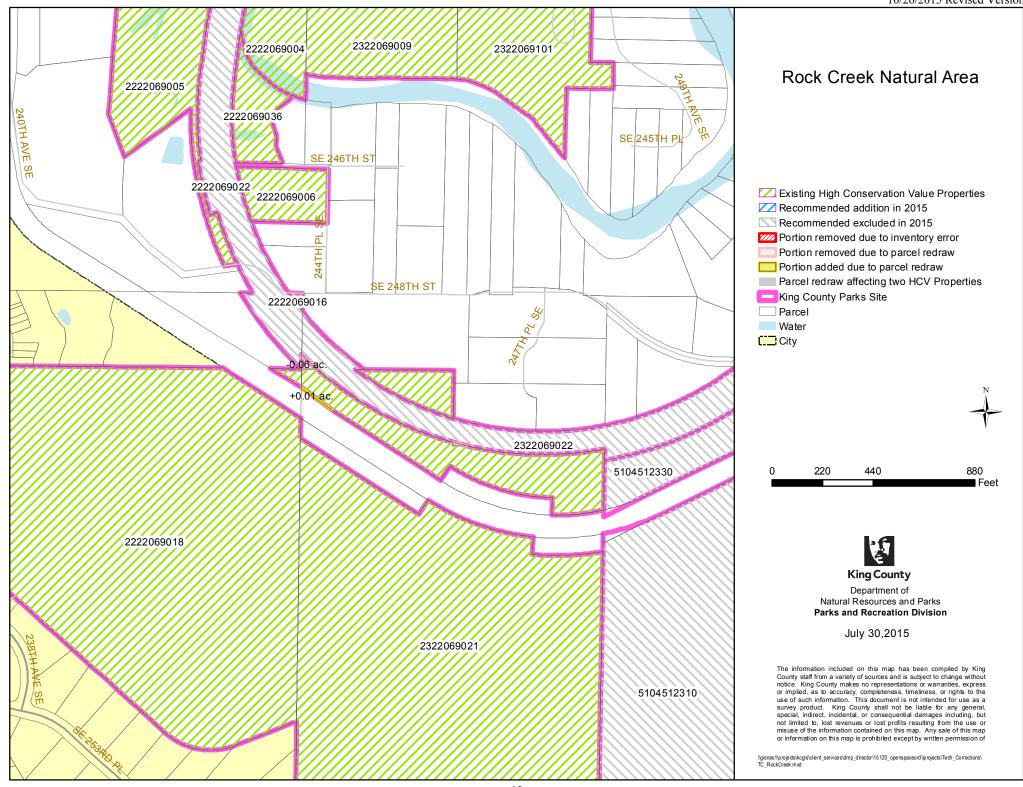


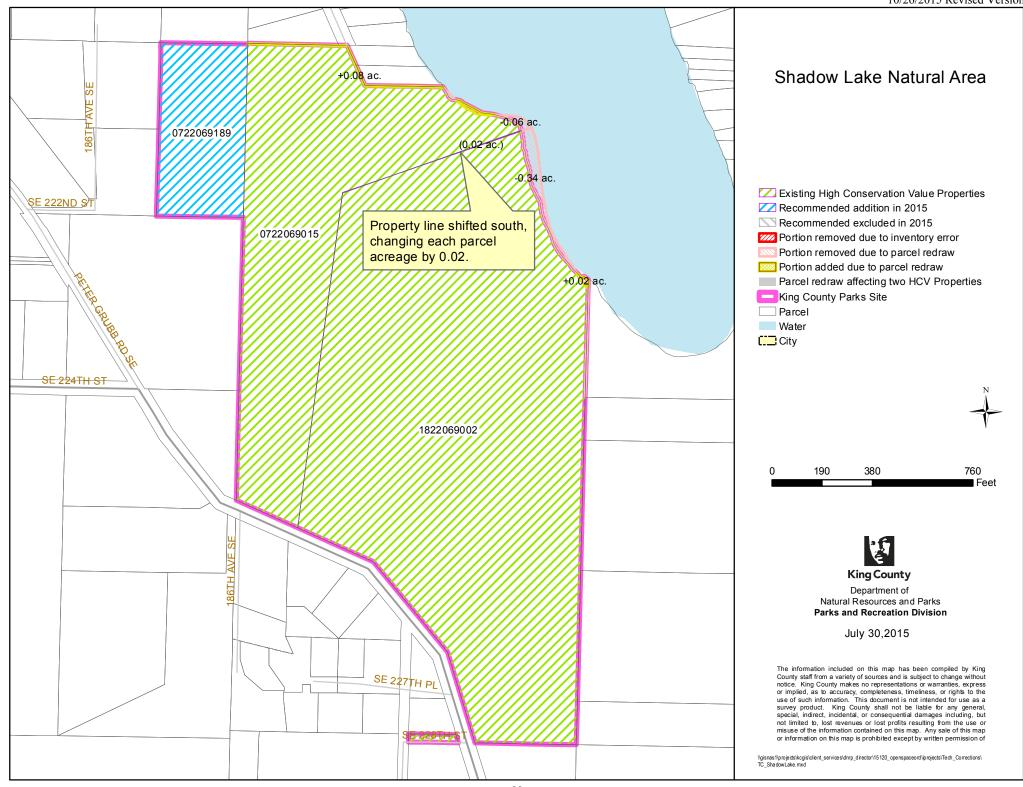


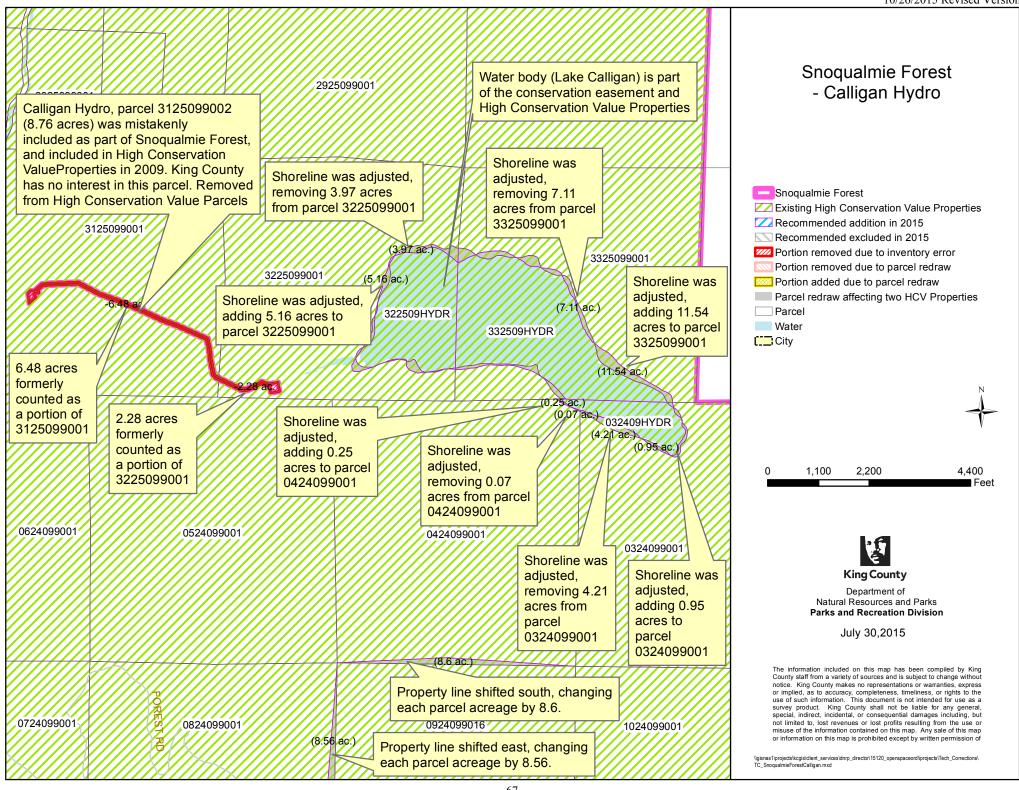


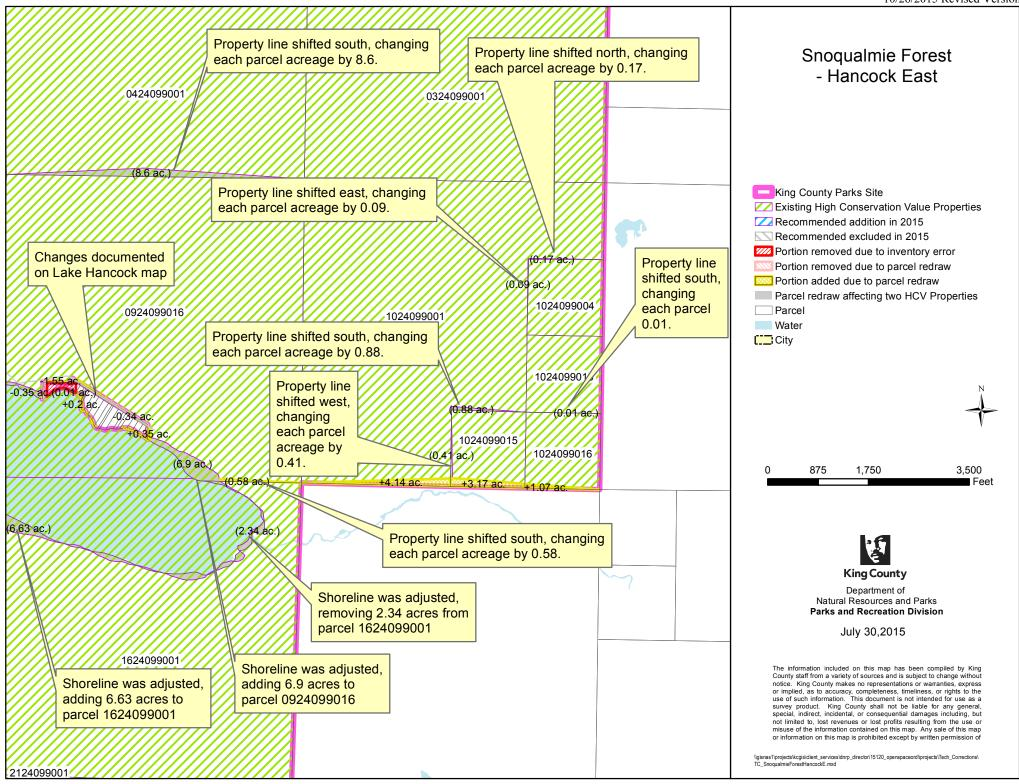


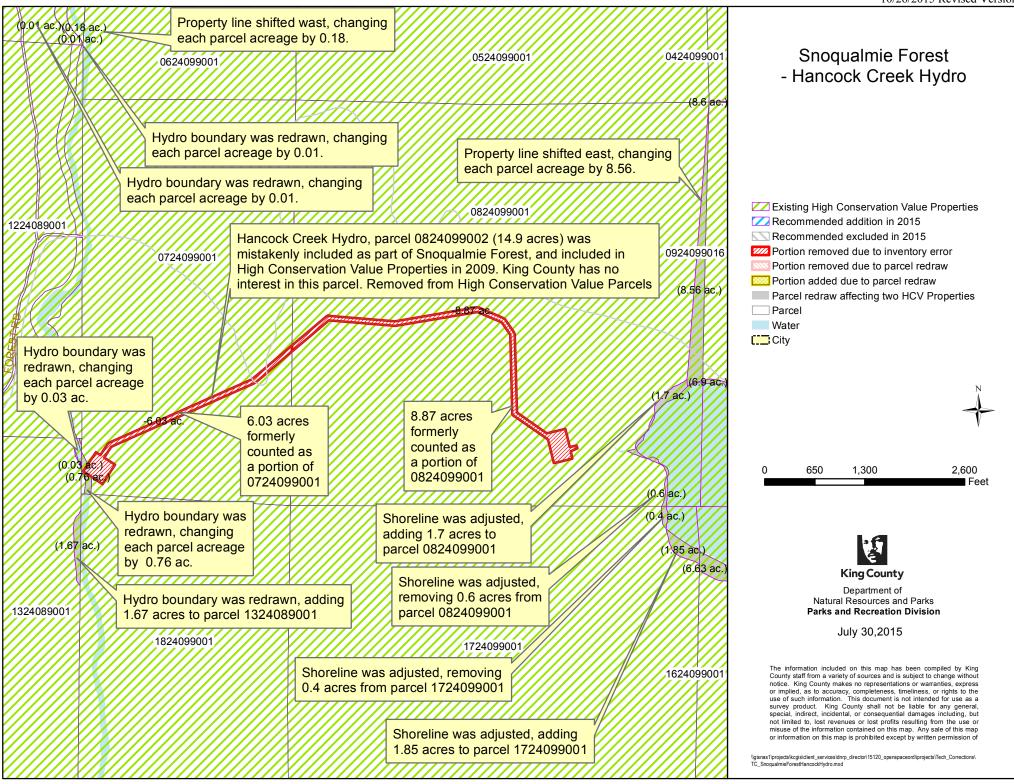


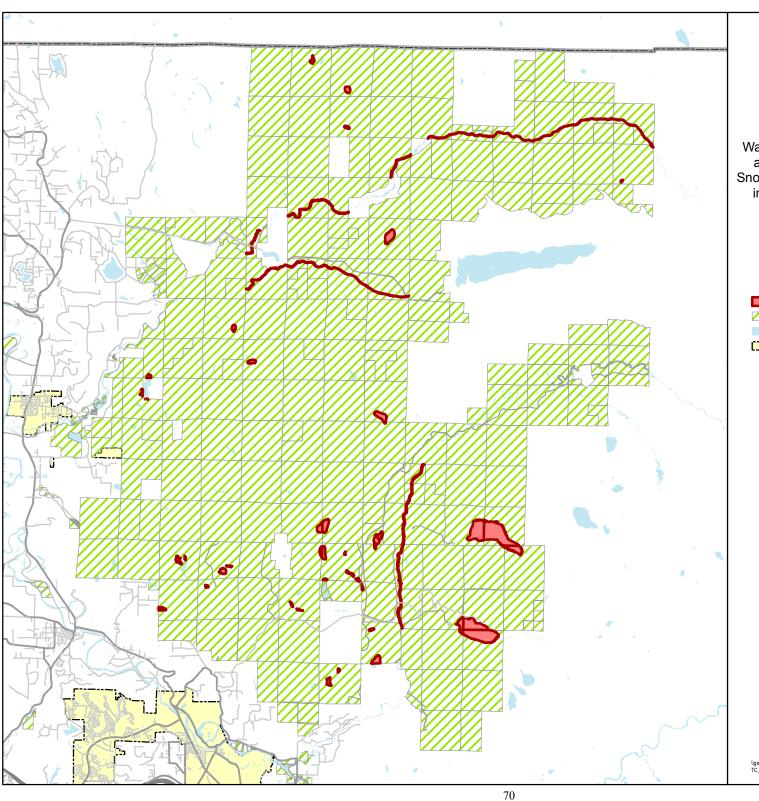












Snoqualmie Forest "HYDR" Parcels

Water features on Assessor maps, without a regular parcel number, but within the Snoqualmie Forest easement, and included in High Conservation Value Properties.

Snoqualmie Forest HYDR Parcels
Existing High Conservation Value Properties
Water





0 6,500 13,000 26,000 Fee

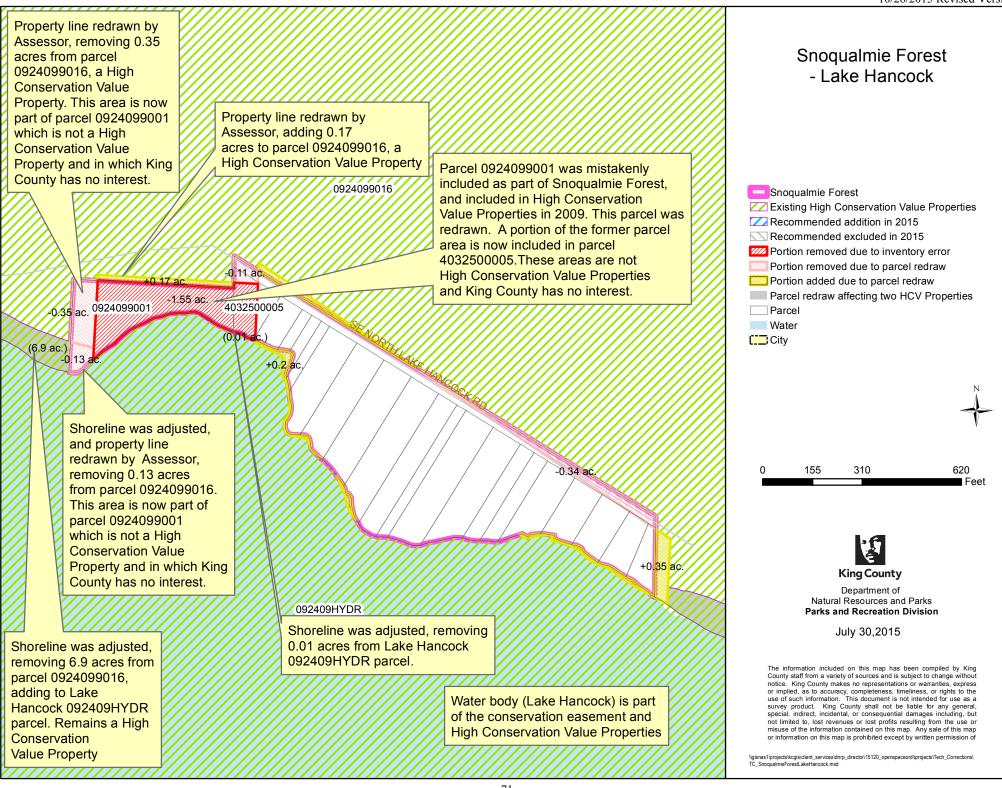


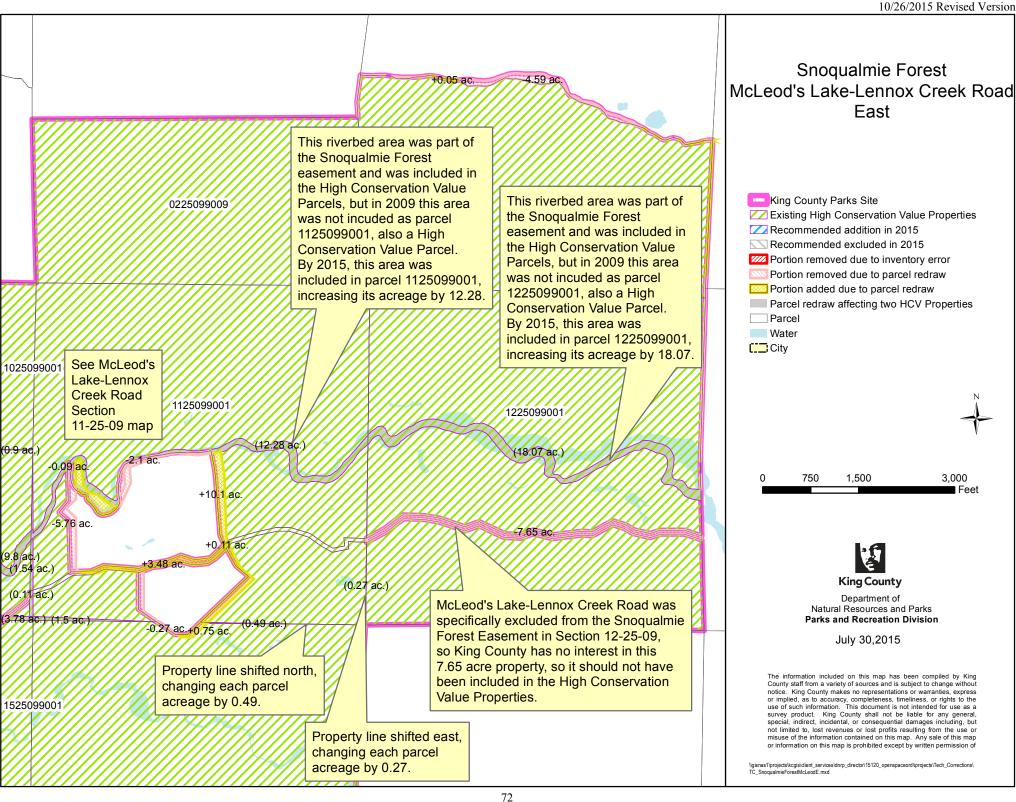
Department of Natural Resources and Parks Parks and Recreation Division

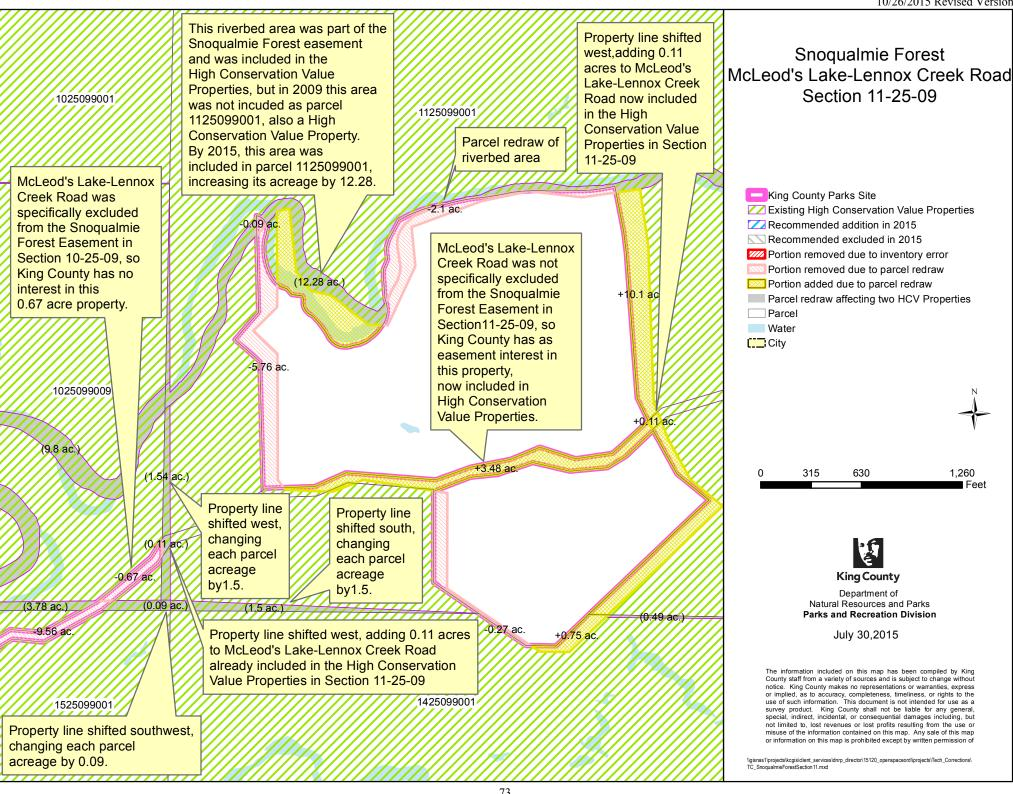
July 30,2015

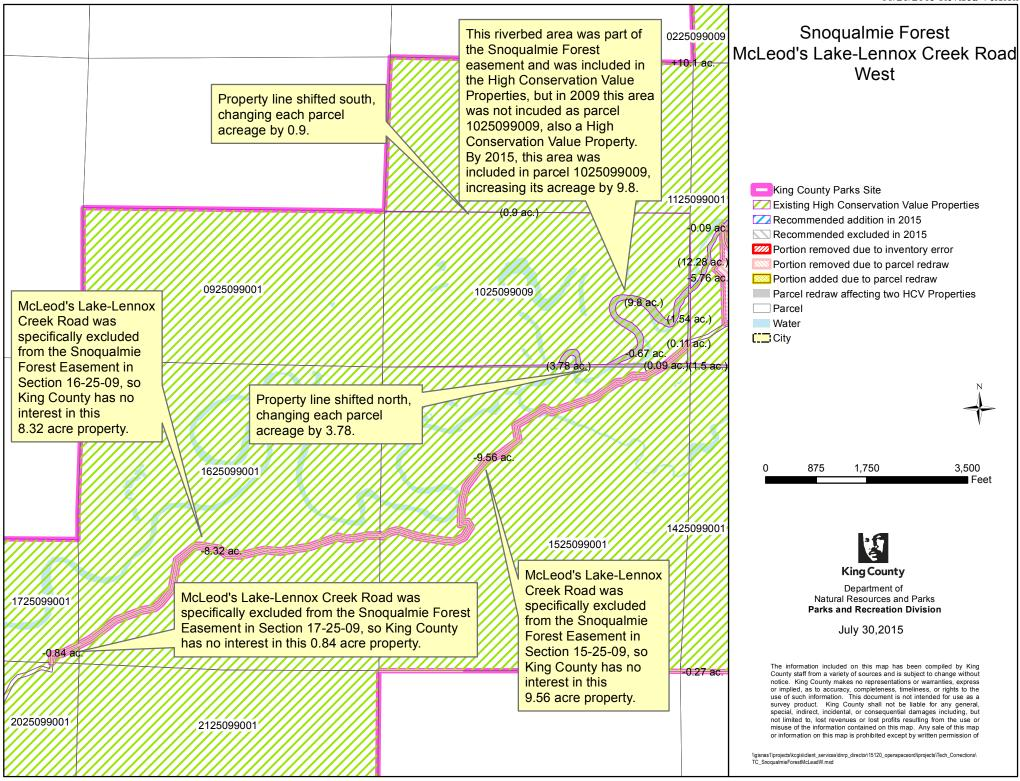
The information included on this map has been compiled by King County staff from a variety of sources and is subject to change without notice. King County makes no representations or warranties, express or implied, as to accuracy, completeness, timeliness, or rights to the use of such information. This document is not intended for use as a survey product. King County shall not be liable for any general, special, indirect, incidental, or consequential damages including, but not limited to, lost revenues or lost profits resulting from the use or misuse of the information contained on this map. Any sale of this map or information on this map is prohibited except by written permission of

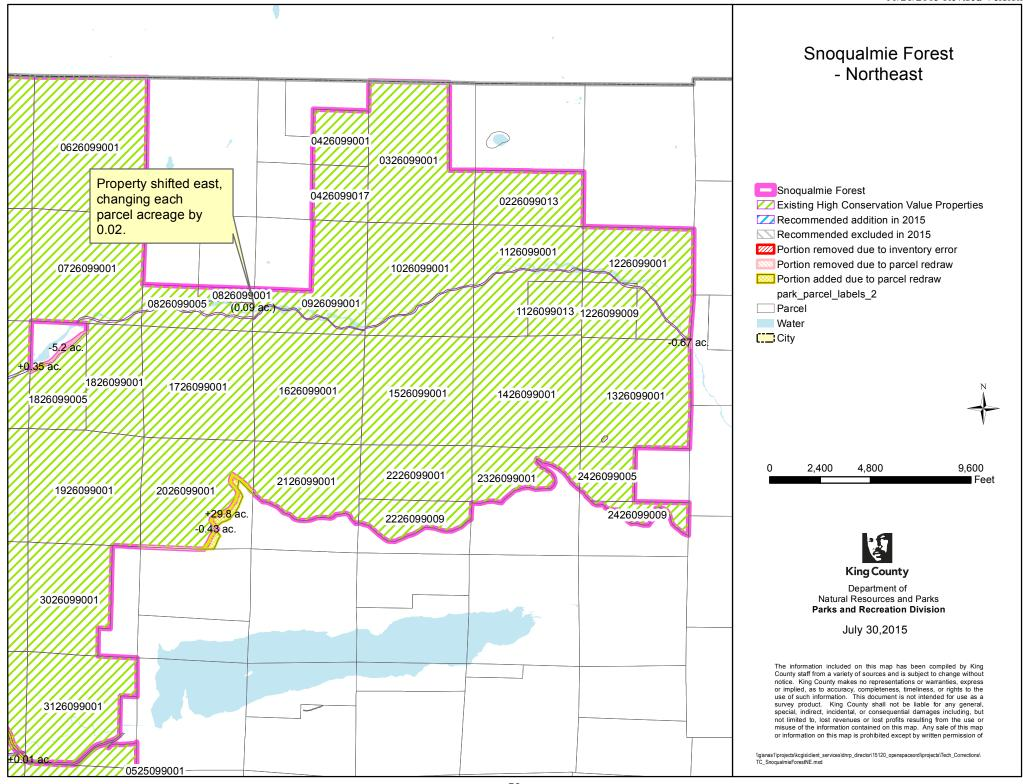
\gisnas1\projects\kcgis\client_services\dnrp_director\15120_openspaceord\projects\Tech_Corrections\TC_SnoqualmieForestHYDR.mxd

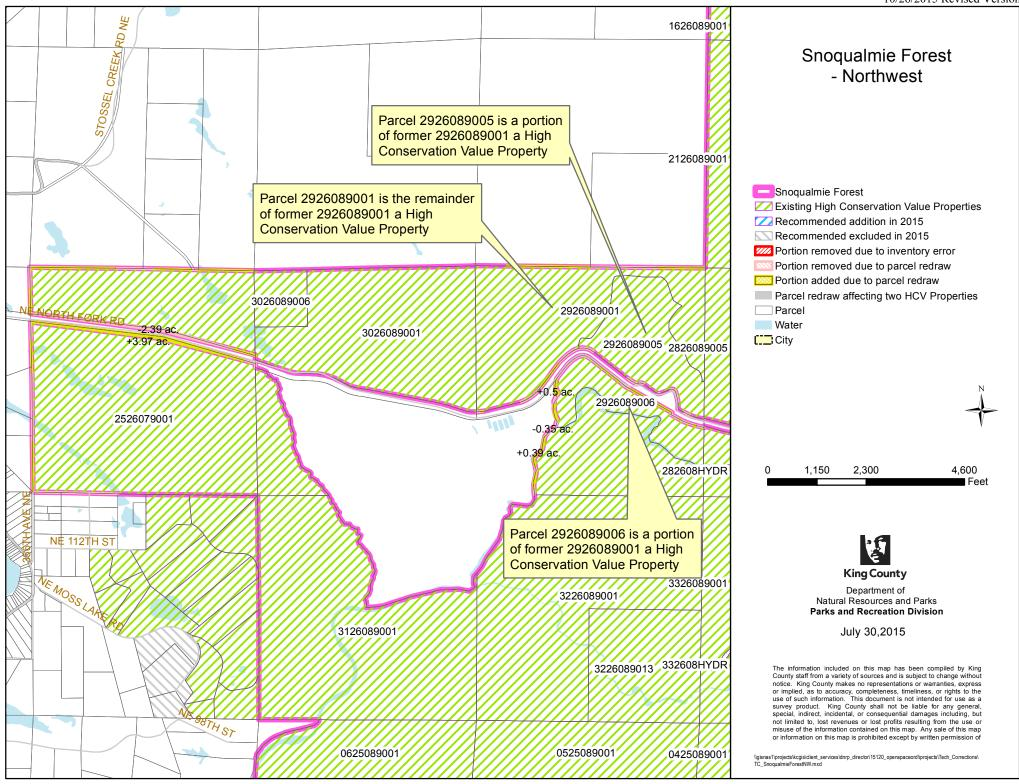












26,000

