

CONNECTIONS



Transportation, Economy and Environment Committee

April 12, 2011

Get Ready for SR 520 Tolling

- Enhanced service levels and passenger facilities
- CommunicationPlan
- Monitoring Plan





CONNECTIONS



Project Goals and Objectives

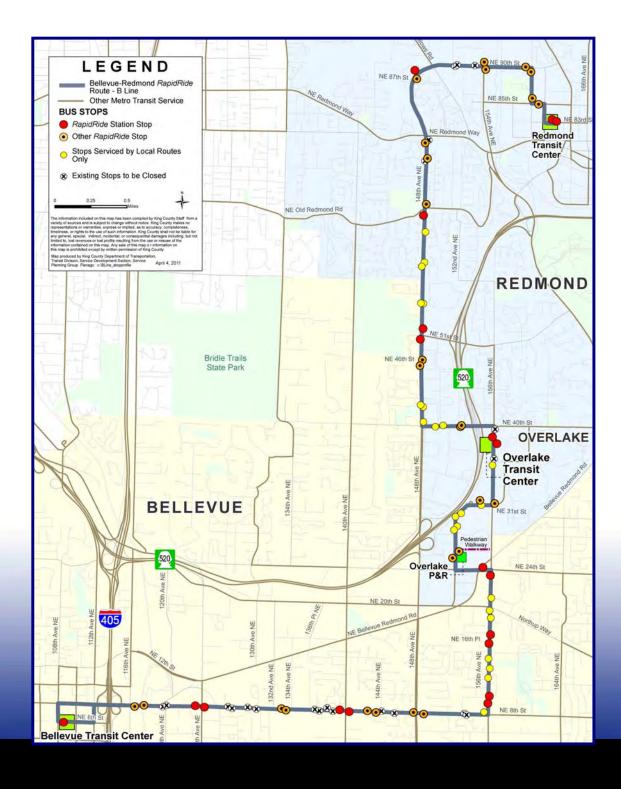
- Build on investments
- Prepare for SR 520 tolling
- Improve efficiency and effectiveness
- Invest in routes with highest ridership potential
- Improve travel opportunities
- Minimize loss of coverage

RapidRide



- Frequent, reliable, and Fast
- Enhanced RiderExperience
- 23,000 annual hours of new eastside service



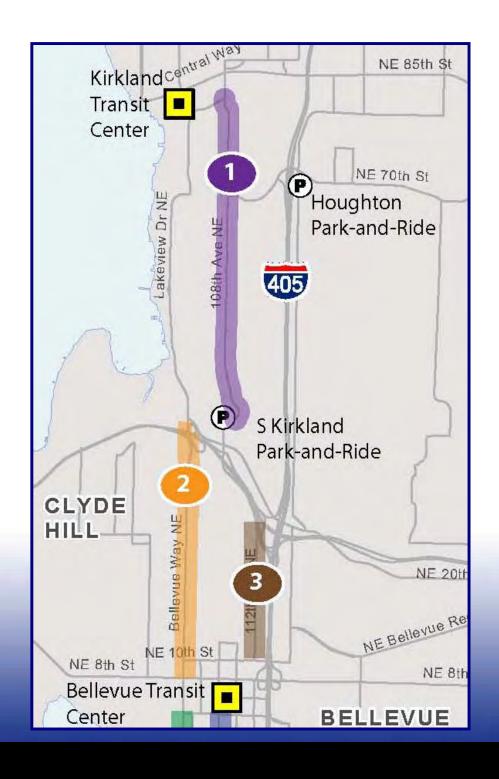


- B Line Stop Profile
 - 19 Stations
 - 26 Stops
 - 20% faster than current local routes

Eastside and Crosslake All-Day, Two-Way Frequent Network







Impacts to All Day Transit Network – Between Bellevue and Kirkland

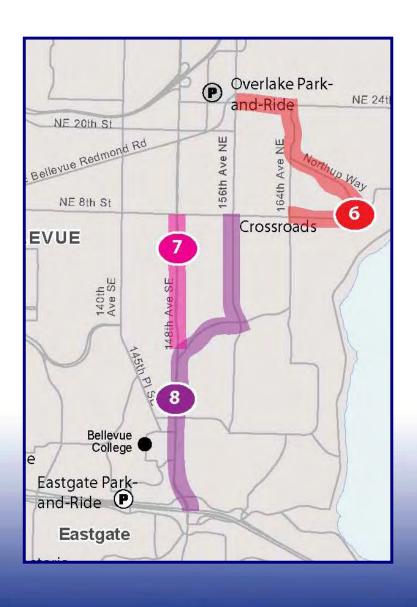
- Riders traveling to or from 108th Avenue NE/6th Street could transfer at the Kirkland Transit Center or S Kirkland Park-and-Ride
- Kirkland bound riders could transfer at S Kirkland Park-and-Ride
- 3) Hospital district bound riders could transfer

Impacts to All Day Transit Network – To Reach Factoria from South Bellevue



4-5) Riders traveling
between Bellevue and
Factoria could transfer
at S Bellevue Park-andRide

Impacts to All Day Transit Network – Between Bellevue, Crossroads, Lake Hills, and Eastgate Park-and-Ride



- 6) Riders traveling between East of Crossroads and Bellevue could transfer or take a different route
- 7) Riders traveling between
 Lake Hills and Eastgate via
 Bellevue College could take
 a different route on a
 different street
- 8) Riders traveling between Crossroads and Eastgate via Bellevue College could take a different route



Impacts to Peak Transit Services

- 1,3) Seattle bound riders could transfer
- Seattle bound riders could transfer or take a different route
- 4) Seattle bound riders could take a different route
- 5-10) Seattle bound riders could transfer



CONNECTIONS



Transportation, Economy and Environment Committee

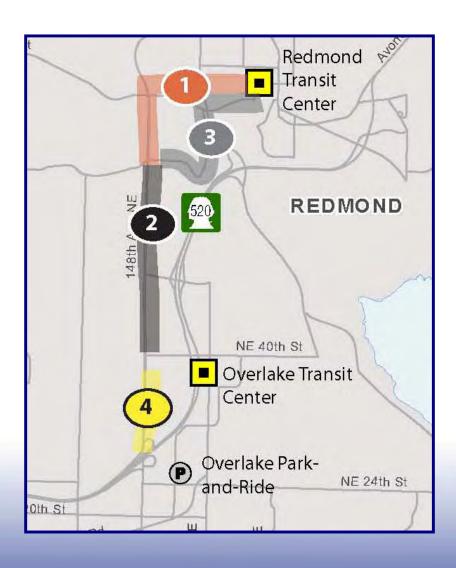
April 12, 2011



Impacts to All Day Transit Network

- Riders traveling to or from 108th Avenue NE/6th Street could transfer
- 2) Kirkland bound riders could transfer
- Hospital district bound riders could transfer
- 4-5) Riders traveling between Bellevue and Factoria could transfer
- 6) Riders traveling between East of Crossroads and Bellevue could transfer or take a different route
- 7) Riders traveling between Lake Hills and Eastgate Park-and-Ride could take a different route on a different street
- 8) Riders traveling between Eastgate and Crossroads via Bellevue College could take a different route

Impacts to Peak Service – Downtown Redmond to Downtown Seattle

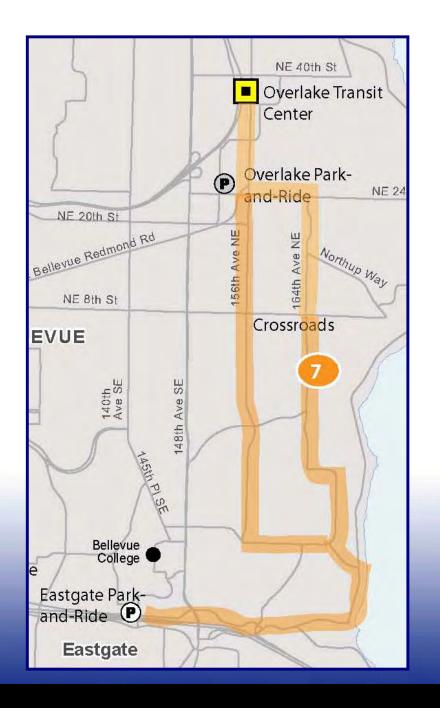


- 1,3) Seattle bound riders could transfer
- Seattle bound riders could transfer at NE 40th Street or take a different route
- 4) Seattle bound riders could take a different route

Impacts to Peak Service – Overlake to Downtown Seattle



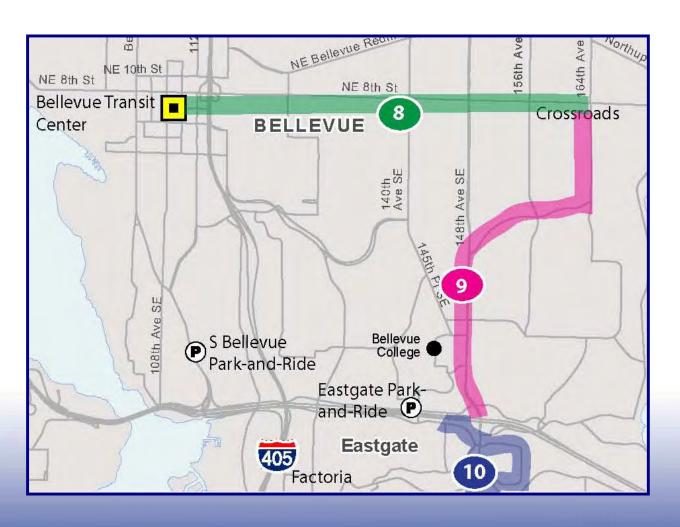
- riders could transfer at Evergreen Point freeway stop
- Seattle bound riders could transfer at Bellevue Transit Center



Impacts to Peak Service – Overlake and Eastgate to Downtown Seattle

7) Seattle bound riders could transfer at Eastgate Park-and-Ride

Impacts to the Peak Service – Southeast Bellevue to the University District



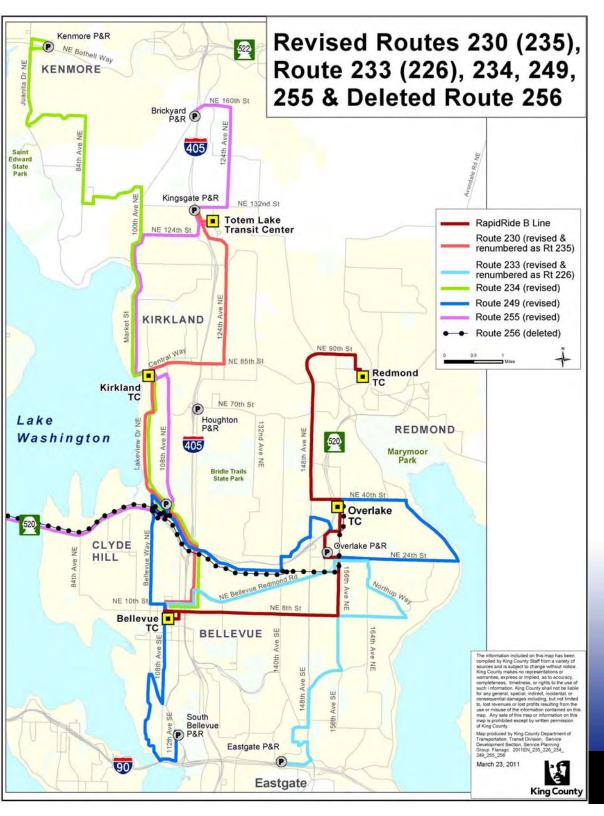
- 8) Seattle bound riders could transfer at Bellevue Transit Center
- 9,10) Seattle bound riders could transfer at Eastgate Parkand-Ride

NE 104th St 405 KIRKLAND NE 90th St Redmond TC Kirkland NE 70th St NE Old Redmond Rd Houghton P&R REDMOND Marymoor Park **Bridle Trails** State Park NE 40th St Overlake 405 Overlake P&R CLYDE HILL 4 Bellevue TC BELLEVUE X Slough Nature 0 Eastgate P&R Eastgate Mercer Island The information included on this map has been compiled by King County Staff from a variety of sources and is subject to change without notice. King County makes no representations or variantee, supress or implied, as to sourcey, visital not be liable for any general, special, indirect, incidental or consequential damages including, but not limited to, lost revenues or lost profits resulting from the use or misuse of the elonomation contained on this map. Any sexcept by within permission of King County. **Revised Routes** Route 221 Route 233 (renumbered as Rt 226) 221, 233 (226), Route 245 245 RapidRide B Line Current Metro Routes King County

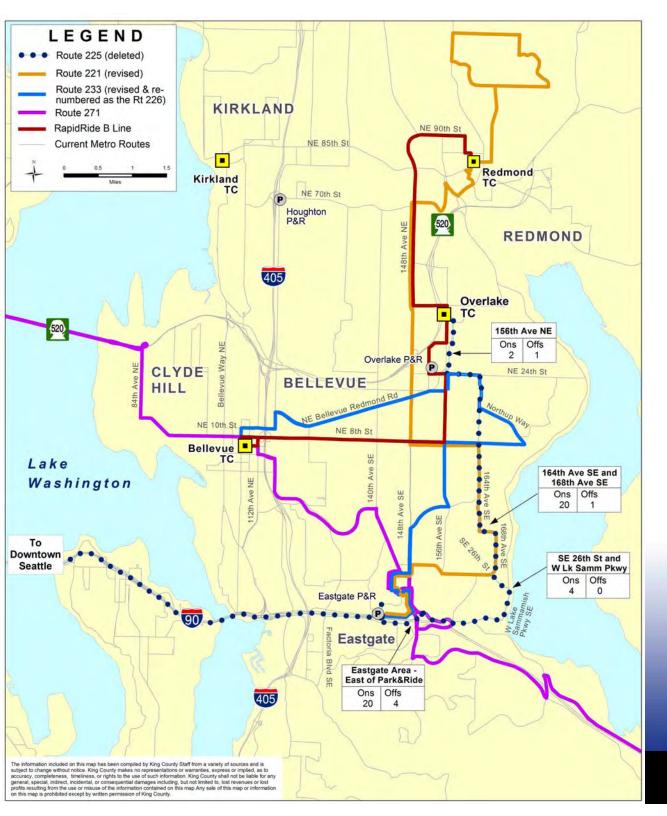
Revised All Day Network



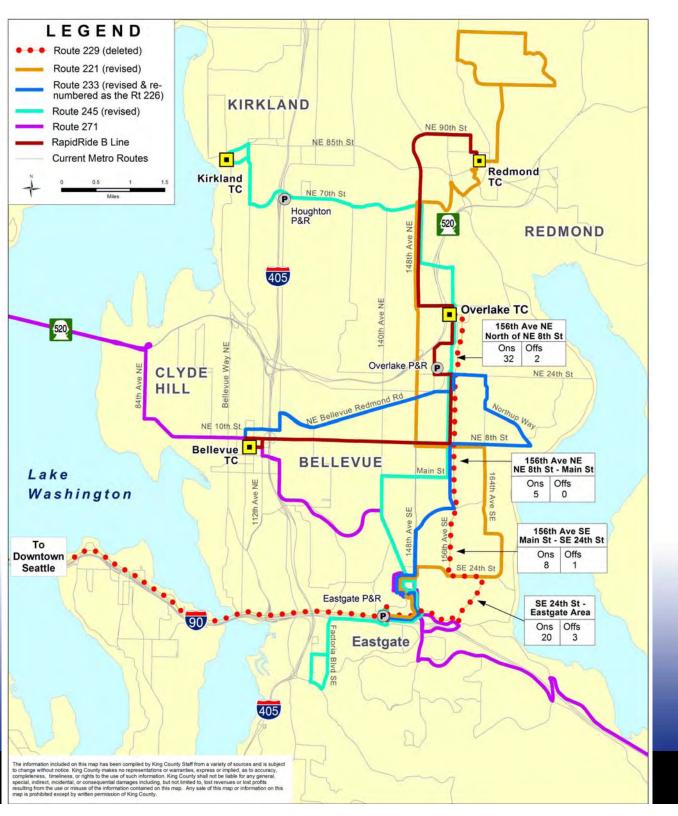
Revised All Day Network (continued)



Revised All Day Network (Continued)



Peak Route 225: Impacted Riders

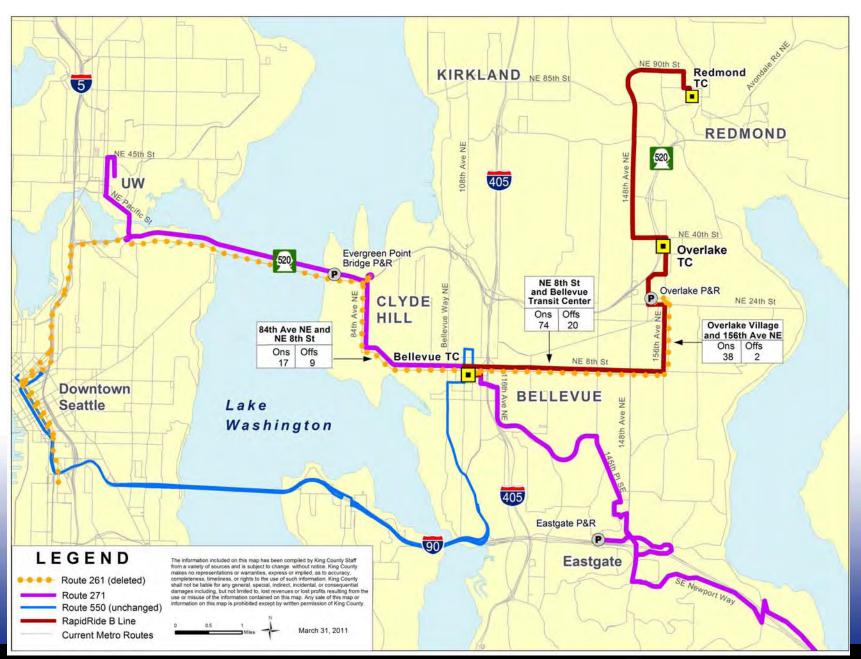


Peak Route 229: Impacted Riders



Peak Route 247: Impacted Riders

Peak Route 261: Impacted Riders





Peak Route 265: Impacted Riders

Peak Route 266: Impacted Riders



LEGEND Route 272 (deleted) Route 221 (revised) Route 233 (revised & renumbered as the Rt 226) Route 271 KIRKLAND RapidRide B Line NE 90th St NE 85th St ST Route 556 **Current Metro Routes** Redmond Kirkland NE 70th St Houghton P&R 520 REDMOND SR 520 Freeway Stops Ons Offs 405 Overlake TC Overlake P&R CLYDE NE 24th St BELLEVUE HILL Bellevue -NE 8th St 164th Ave NE and Ons Offs NE 8th St Ons Offs Lake Washington To Eastgate Area and Downtown Lake Hills Blvd Seattle Ons Offs SE 24th St 41 Eastgate P&R 90 Eastgate SE 38th St -**Newport Way** Ons Offs 14 The information included on this map has been compiled by King County Staff from a variety of sources and is subject to change without notice. King County makes no representations or warranties, express or implied, as to accuracy, completeness, trisneliness, or rights to the use of such information. King County shall not be liable for any general, special, indirect, incidental, or consequential damages including, but not limited to, lost revenues or lost profits resulting from the use or missure of the information contained on this map. Any sale of this map or information on this map is prohibited except by written permission of King County.

Peak Route 272: Impacted Riders

NE 85th St NE 85th St NE 83rd St NE Redmond Way Redmond **Transit Center** REDMOND NE Old Redmond Rd 520 The information included on this map has been compiled by King County staff from a variety of sources and is subject to change without notice. King County makes no representations or warranties, express or implied, as to accuracy, completeness, timeliness, or rights to the use of such information. to the use of such information. This document is not intended for use as a survey product. King County shall not be liable for any general, special, indirect, incidental, or consequential damages including, but not limited to, lost revenues or lost profits resulting from the use or misuse of the information contained on this map. 156th Ave NE NE 40th St Any sale of this map or information on this map is prohibited except by written permission of King County. King County March 10, 2011 Overlake Overlake **Transit Center** NE 31st St **BELLEVUE** Overlake P&R 520 NE Bellevue Redmond Rd Northup Way NE 8th St Bellevue **Transit Center**

New RapidRide B Line

South Bellevue P&R Eastgate P&R Eastgate Eastgate Eastgate Eastgate Issaquah Highlands F&R ISSAQUAH ISSAQUAH



Revised Route 211



Revised Route 211

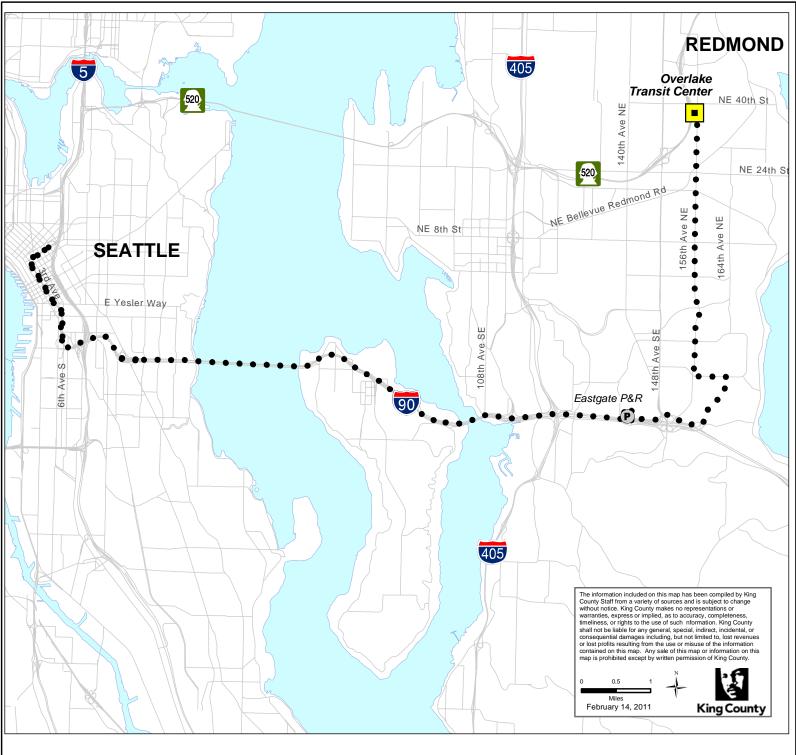
Bellevue **BELLEVUE** Main St 405 SE 32nd St • 90 **Eastgate** King County staff from a variety of sources and is subject to change without notice. King County makes no representations or warranties, express or implied, as to accuracy, completeness, timeliness, or rights to the use of such information. This document is not intended for use as a survey product. King County shall not be liable for any general, special, 405 ndigect, incidental, or consequential damages including, but not limited to, lost revenues or lost profits resulting from the use or misuse of the information contained on this map. Any sale of this map or information on this map is prohibited **Deleted Route 222** (replaced by Routes 241 & 249) King County

140th Ave N REDMOND 405 5 Overlake **Transit Center** 520 NE 40th St **P**. 520 NE 24th St NE Bellevue Redmond Rd NE 8th \$t SEATTLE E Yesler Way Eastgate P&R 405 The information included on this map has been compiled by King County Staff from a variety of sources and is subject to change without notice. King County makes no representations or warranties, express or implied, as to accuracy, completeness. timeliness, or rights to the use of such information. King County shall not be liable for any general, special, indirect, incidental, or consequential damages including, but not limited to, lost revenues or lost profits resulting from the use or misuse of the information contained on this map. Any sale of this map or information on this map is prohibited except by written permission of King County February 14, 2011 King County

Deleted Route 225

NE 40th St NE 24th St 520 NE 20th St NE 12th St NE 8th St Bellevue TC BELLEVUE Main St 405 SE 24th St Eastgate P&R 90 The information included on this map has been compiled by **Eastgate** King County staff from a variety of sources and is subject to change without notice. or implied, as to accuracy, completeness, timeliness, or rights to the use of such information. This document is not intended for use as a survey product. King County shall not be liable for any general, special, indirect, incidental, or consequential damages including, but not limited to, lost revenues or lost profits resulting from the use or misuse of the information contained on this map. Any sale of this map or information on this map is prohibited except by written permission of King County. **New Route 226** (See Deleted Route 233) King County March 10, 2011

New Route 226



Kingsgate P&R NE 132nd St The information included on this map has been compiled by King County staff from a variety of sources and is subject to change without notice. Totem Lake or implied, as to accuracy, completeness, timeliness, or rights to the use of such information. Transit Center NE 124th St ndirect, incidental, or consequential damages including, but not limited to, lost revenues or lost profits resulting from the use or misuse of the information contained on this map. King County March 10, 2011 **KIRKLAND** NE 90th St NE 85th St Redmond TC Kirkland TC REDMOND 148th Ave NE 405 NE 40th St S Kirkland P&R Overlake TC Overlake P&R CLYDE NE 24th St HILL NE Bellevue Redmond Rd NE 10th St NE 8th St Bellevue TC BELLEVUE SE 108th Ave

Deleted Route 230 (replaced by the RapidRide B Line and Routes 226 & 235)

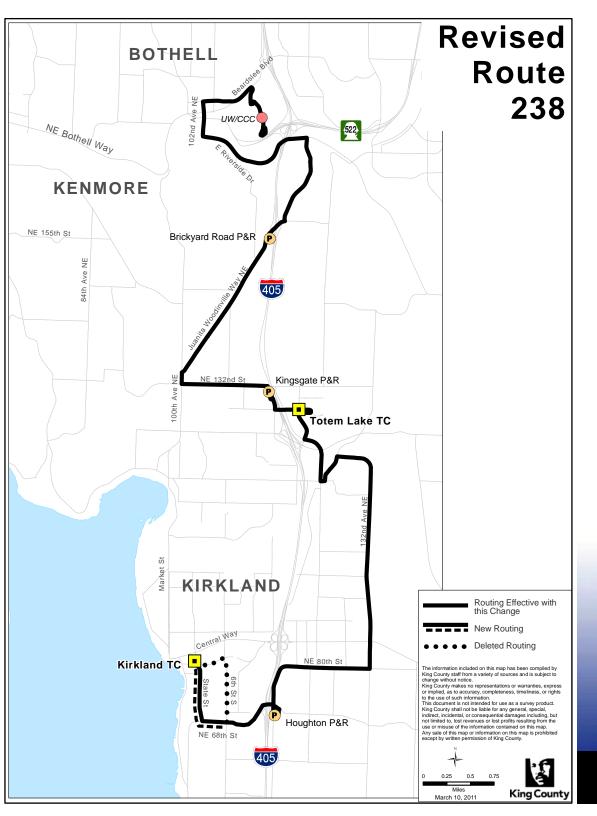
Bear Creek P&R 405 REDMOND Overlake -NE 24th St 520 Northup Way NE 8th St Bellevue TC **BELLEVUE** 405 The information included on this map has been compiled by King County staff from a variety of sources and is subject to King County makes no representations or warranties, express or implied, as to accuracy, completeness, timeliness, or rights to the use of such information. This document is not intended for use as a survey produc King County shall not be liable for any general, special, **Deleted Route 233** indirect, incidental, or consequential damages including, but not limited to, lost revenues or lost profits resulting from the use or misuse of the information contained on this map Any sale of this map or information on this map is prohibited except by written permission of King County (replaced by the RapidRide **B Line and Route 226)** King County

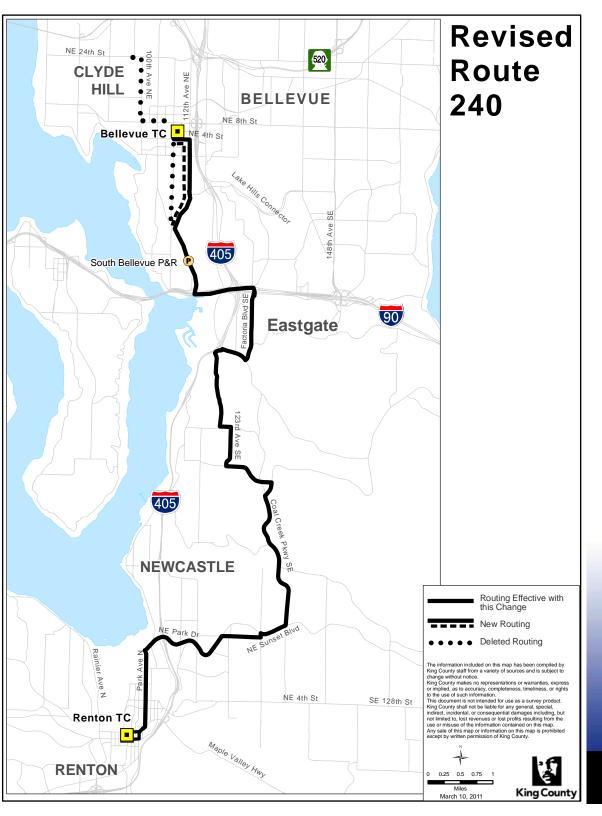


Revised Route 234

Kingsgate P&R NE 132nd St **Totem Lake Transit Center** NE 124th St **KIRKLAND** NE 90th St NE 85th St Redmond TC Kirkland TC REDMOND 32nd Ave NE 148th Ave NE 405 NE 40th St S Kirkland Overlake TC Overlake P&R CLYDE NE 24th St HILL NE Bellevue Redmond Rd NE 10th St NE 8th St Bellevue TC **BELLEVUE** SE 108th Ave SE Ave The information included on this map has been compiled by The information included on this map has been compiled by King County staff from a variety of sources and is subject to change without notice. King County makes no representations or warranties, express or implied, as to accuracy, completeness, timeliness, or rights to the use of such information. This document is not intended for use as a survey product. King County shall not be liable for any general, special, indirect, incidental, or consequential damages including, but not limited to, lost revenues or lost profils resulting from the use or misuse of the information contained on this map. Any said of this map or information on this map is ornibilitied. 148th Any sale of this map or information on this map is prohibited except by written permission of King County. **New Route 235** (See Deleted Route 230) King County March 10, 2011

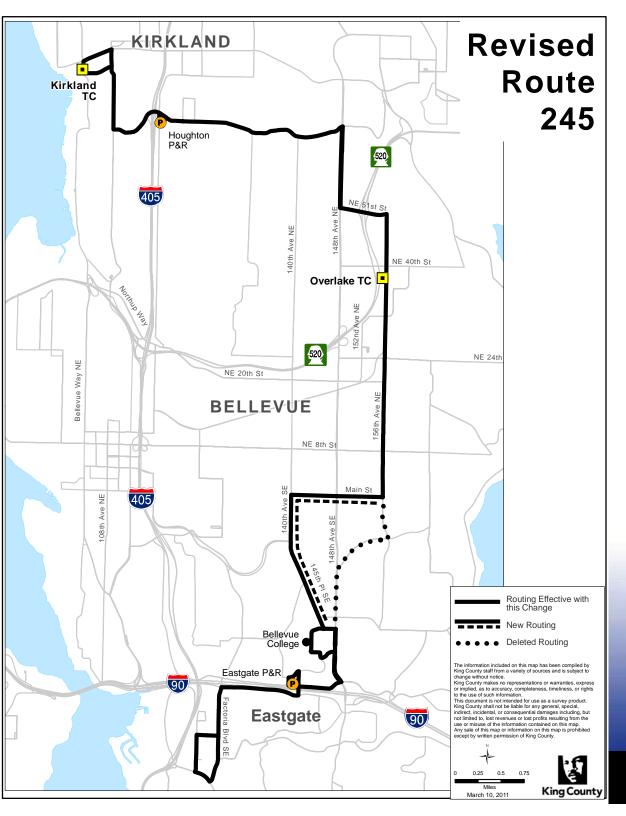
New Route 235

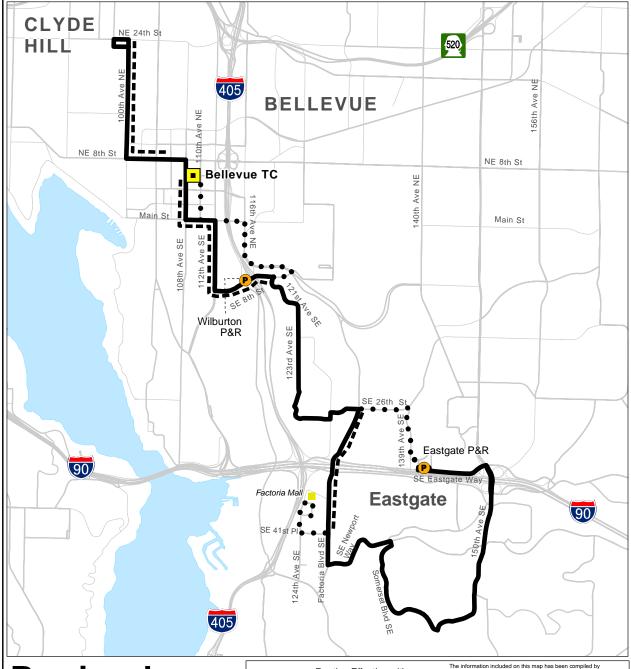


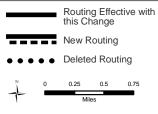


Bellevue NE 6th St **BELLEVUE** Main St 405 SE 104th Ave SE 30th St SE 34th St SE 32nd St SE Eastgate Way Eastgate P&R **Eastgate** The information included on this map has been compiled by King County staff from a variety of sources and is subject to change without notice. King County makes no representations or warranties, express or implied, as to accuracy, completeness, timeliness, or rights to the use of such information. This document is not intended for use as a survey product. King County shall not be liable for any general, special, 405 indirect, incidental, or consequential damages including, but not limited to, lost revenues or lost profits resulting from the use or misuse of the information contained on this map. Any sale of this map or information on this map is prohibited **New Route 241** (see Deleted Route 222) March 10, 2011 King County

New Route 241







The information included on this map has been compiled by King County staff from a variety of sources and is subject to change without notice.

King County makes no representations or warranties, express

King County makes no representations or warranties, express or implied, as to accuracy, completeness, timeliness, or rights to the use of such information. This document is not intended for use as a survey product.

to the use of such information.

This document is not intended for use as a survey product.

King County shall not be liable for any general, special,

indirect, incidental, or consequential damages including, but

not limited to, lost revenues or lost profits resulting from the

use or misuse of the information contained on this map.

Any sale of this map or information on

this map is prohibited except by written

permission of King County.

King County

March 10, 2011

Deleted REDMOND Overlake NE 40th St **Route** Transit Center 247 NE 24th St Overlake P&R Eastgate P&R 90 RENTON Renton Transit Center _ South Renton P&R The information included on this map has been compiled by long county Self from a variety of sources and is subject to danging without notice. King County makes no representations or warranties, express or implied, as to accuracy, completeness, timeliness, or rights to the use of such information. King County consequential damages including, but not limited to, lot consequential damages including, but not limited to, lot of revenues or lost profits resulting from the use or misuse of the information on this contained on this map. Any sale of this map or information on **KENT** Kent/Boeing King County

Marymoor Park NE 40th St South Kirkland P&R Overlake TC Overlake P&R NE 24th St NE 20th St BELLEVUE NE 8th St Bellevue TC Main St 405 SE 10th St Routing Effective with this Change **New Routing** South Bellevue P&R **Deleted Routing** The information included on this map has been compiled by King County staff from a variety of sources and is subject to 90 change without notice. King County makes no representations or warranties, express or implied, as to accuracy, completeness, timeliness, or rights This document is not intended for use as a survey product. King County shall not be liable for any general, special, 405 indirect, incidental, or consequential damages including, but not limited to, lost revenues or lost profits resulting from the use or misuse of the information contained on this map. Any sale of this map or information on this map is prohibited except by written permission of King County. **Revised Route 249** 0.25 King County March 24, 2011



Redmond Transit Center Bear Creek P&R The information included on this map has been compiled by King County Staff from a variety of sources and is subject to change without notice. King County makes no representations or warranties, express or implied, as to accuracy, completeness, REDMOND timeliness, or rights to the use of such information. King County or lost profits resulting from the use or misuse of the information contained on this map. Any sale of this map or information on this map is prohibited except by written permission of King County. 520 King County February 14, 2011 NE 24th St **BELLEVUE**

Deleted Route 253 (replaced by the RapidRide B Line)

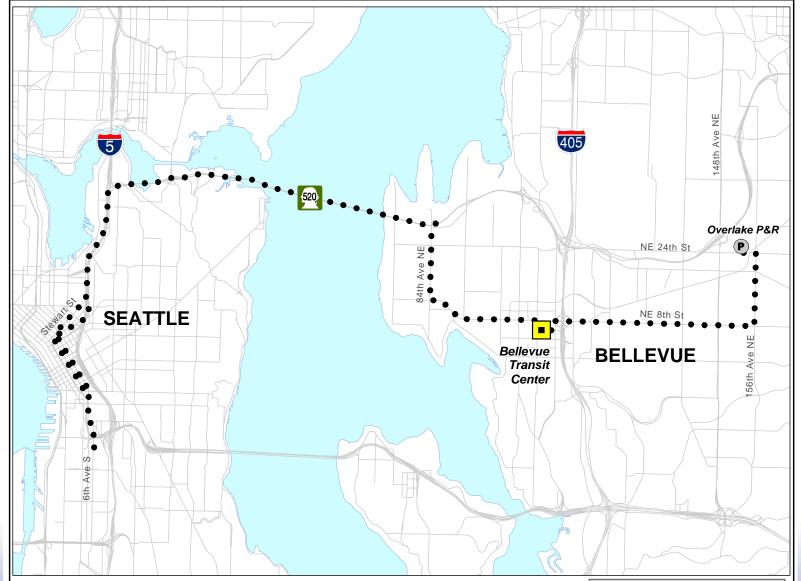


Deleted Route 256

Deleted Route 256 (replaced by Routes 249 & 255)

The information included on this map has been compiled by King County Staff from a variety of sources and is subject to change without notice. King County makes no representations or warranties, express or implied, as to accuracy, completeness, timeliness, or rights to the use of such nformation. King County shall not be liable for any general, special, Indirect, incidental, or consequential damages including, but not limited to, lost revenues or lost profits resulting from the use or misuse of the information contained on this map. Any sale of this map or information on this map is prohibited except by written permission of King County.





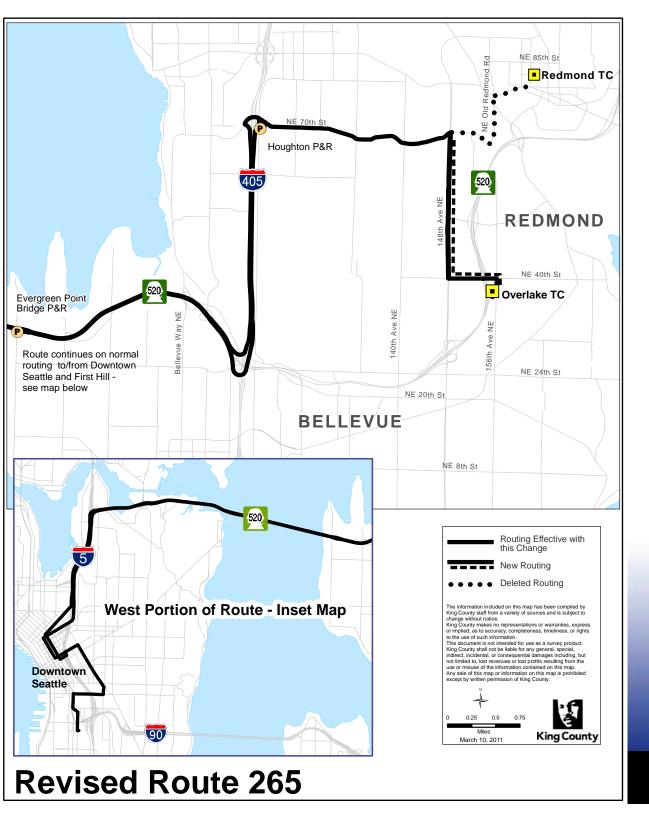
Deleted Route 261

Deleted Route 261 (replaced by the RapidRide B Line, Route 271 and ST Route 550) The information included on this map has been compiled by King County Staff from a variety of sources and is subject to change without notice. King County makes no representations or warranties, express or implied, as to accuracy, completeness, timeliness, or rights to the use of such information. King County shall not be liable for any general, special, indirect, incidental, or consequential damages including, but not limited to, lost revenues or lost profits resulting from the use or misuse of the information contained on this map. Any sale of this map or information on this map is prohibited except by written permission of King County.





ing Coun



REDMOND Redmond Transit Center 5 NE 40th St **SEATTLE** E Yesler Way The information included on this map has been compiled by King County Staff from a variety of sources and is subject to change without notice. King County makes no representations or warranties, express or implied, as to accuracy, completeness. warrannes, express or impried, as to accordacy, compreheness, timeliness, or rights to the use of such information. King County shall not be liable for any general, special, indirect, incidental, or consequential damages including, but not limited to, lost revenues or lost profits resulting from the use or misuse of the information contained on this map. Any sale of this map or information on this map is prohibited except by written permission of King County.

Deleted Route 266 (replaced by Routes 250 & 265)

See Inset Map Below Evergreen Point Bridge P&R NE 24th St BELLEVUE Ave NE Eastgate P&R 90 **Eastgate** The information included on this map has been compiled by King County staff from a variety of sources and is subject to change without notice. King County makes no representations or warranties, expression implied, as to accuracy, completeness, timeliness, or right to the use of such information. This document is not intended for use as a survey product Inis document is not intended for use as a survey product, King County shall not be liable for any general, special, indirect, incidental, or consequential damages including, but not limited to, lost revenues or lost profits resulting from the use or misuse of the information contained on this map. Any sale of this map or information on this map is prohibited except by written permission of King County. West Portion of Deleted Route - Inset Map **Deleted Route 272** King County March 10, 2011

S 204th St Kent Boeing AcRd ► PM Direction **AM Direction** W Smith St Routing Effective with this Change **New Routing** Deleted Routing 167 Sounder Commuter Rail and Station King County staff from a variety of sources and is subject to change without notice. King County shall not be liable for any general, special, indirect, incidental, or consequential damages including, but not limited to, lost revenues or lost profits resulting from the use or misuse of the information contained on this map. Any sale of this map or information on this map is prohibited except by written permission of King County. **Revised Route 913**

King County

Crossroads NE 8th St **BELLEVUE** Main St The information included on this map has been compiled by King County Staff from a variety of sources and is subject to change without notice. King County makes no representations or warranties, express or implied, as to accuracy, completeness. timeliness, or rights to the use of such nformation. King County shall not be liable for any general, special, indirect, incidental, or consequential damages including, but not limited to, lost revenues February 14, 2011 King County SE 8th St SE 16th St SE 24th St SE 26th St 90 **Eastgate Deleted Route 926 (replaced by Route 221)**