# INTERLOCAL AGREEMENT AREA LEGAL DESCRIPTION

CITY OF BURIEN
INTERLOCAL AGREEMENT

THAT PORTION OF THE SOUTHWEST QUARTER OF THE NORTHEAST QUARTER OF SECTION 32, TOWNSHIP 23 NORTH, RANGE 4 EAST, WILLAMETTE MERIDIAN IN KING COUNTY, WASHINGTON DESCRIBED AS FOLLOWS:

COMMENCING AT THE CENTER OF SAID SECTION 32;

THENCE NORTH 04°52'54" EAST, 524.27 FEET ALONG THE WEST LINE OF SAID NORTHEAST QUARTER OF SECTION 32;

THENCE SOUTH 85°07′06" EAST, 61.44 FEET TO THE SOUTHWESTERLY RIGHT OF WAY OF DES MOINES MEMORIAL DR. AND **POINT OF BEGINNING**;

THENCE SOUTH 50°08'50" EAST, 99.18 FEET ALONG SAID RIGHT OF WAY;

THENCE NORTH 39°48'02" EAST, 20.01 FEET;


THENCE NORTH 50°11'58" WEST, 51.05 FEET TO A TANGENT CURVE TO THE LEFT;

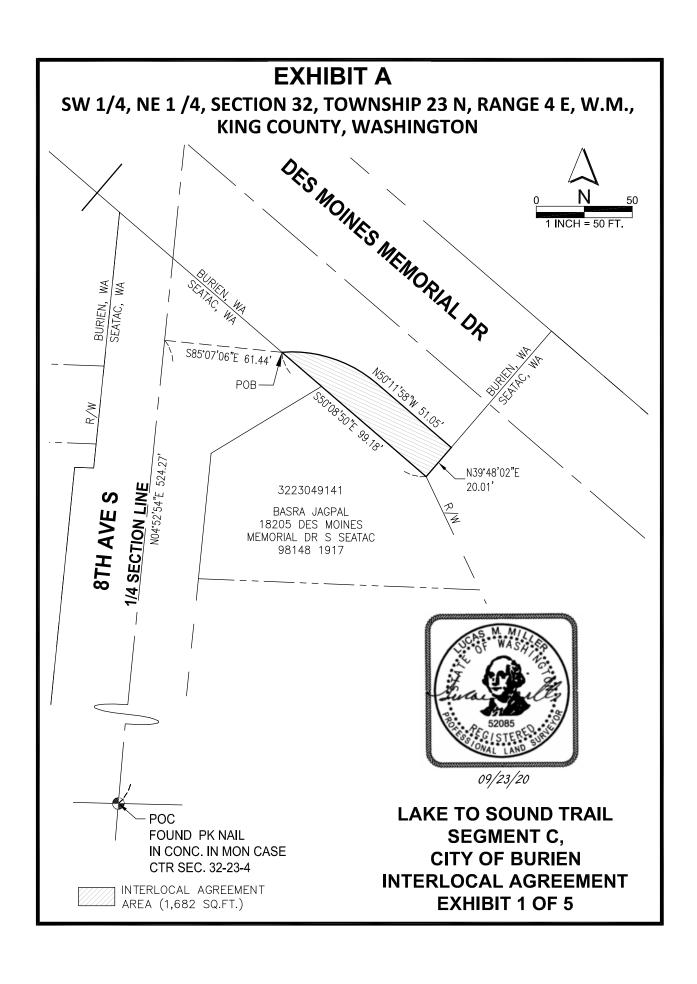
HAVING A RADIUS OF 68.11 FEET;

THENCE ALONG SAID CURVE 53.45 FEET THROUGH A CENTRAL ANGLE OF 44°57′44" TO THE **POINT OF BEGINNING**;

SITUATE IN THE COUNTY OF KING, STATE OF WASHINGTON.

CONTAINING 1,682 SQ FT MORE OR LESS OR 0.04 ACRES MORE OR LESS





# INTERLOCAL AGREEMENT AREA LEGAL DESCRIPTION

CITY OF BURIEN
INTERLOCAL AGREEMENT

THAT PORTION OF THE SOUTHEAST QUARTER OF THE NORTHWEST QUARTER OF SECTION 32, TOWNSHIP 23 NORTH, RANGE 4 EAST, WILLAMETTE MERIDIAN IN KING COUNTY, WASHINGTON DESCRIBED AS FOLLOWS:

COMMENCING AT THE CENTER OF SAID SECTION 32;

THENCE NORTH 04°52'54" EAST, 581.42 FEET ALONG THE EAST LINE OF SAID NORTHWEST QUARTER OF SECTION 32;

THENCE NORTH 85°07'06" WEST, 18.00 FEET TO THE **POINT OF BEGINNING**;

THENCE NORTH 85°07'06" WEST, 2.26 FEET;

THENCE NORTH 50°08'50" WEST, 11.88 FEET TO THE WESTERLY RIGHT OF WAY OF 8<sup>TH</sup> AVE S.;

THENCE CONTINUING ALONG SAID RIGHT OF WAY NORTH 50°08'50" WEST, 210.28 FEET;

THENCE SOUTH 01°18'48" WEST, 6.39 FEET;

THENCE NORTH 50°08'50" WEST; 310.72 FEET;

THENCE NORTH 39°51'10" EAST; 5.00 FEET TO THE SOUTHWESTERLY RIGHT OF WAY OF DES MOINES MEMORIAL DR.;

THENCE NORTH 50°08'50" WEST; 43.27 FEET ALONG SAID RIGHT OF WAY;

THENCE NORTH 88°42'17" WEST, 4.81 FEET;

THENCE NORTH 50°08'50" WEST; 80.62;

THENCE NORTH 39°51'10" EAST; 3.00 FEET TO SAID RIGHT OF WAY;

THENCE NORTH 50°08'50" WEST; 69.62 FEET ALONG SAID RIGHT OF WAY;

THENCE SOUTH 39°51'10" WEST; 10.00 FEET;

THENCE NORTH 50°08'50" WEST; 179.42 FEET;

THENCE SOUTH 88°42'17" EAST; 16.04 FEET TO SAID RIGHT OF WAY;

THENCE NORTH 39°47'30" EAST; 24.34 FEET;

THENCE SOUTH 50°12'30" EAST; 56.01 FEET;

THENCE SOUTH 49°08'11" EAST; 324.45 FEET;

THENCE SOUTH 50°13'14" EAST; 330.42 FEET;

THENCE SOUTH 50°19'26" EAST; 154.79 FEET TO A TANGENT CURVE TO THE RIGHT HAVING A RADIUS OF 31.50 FEET;

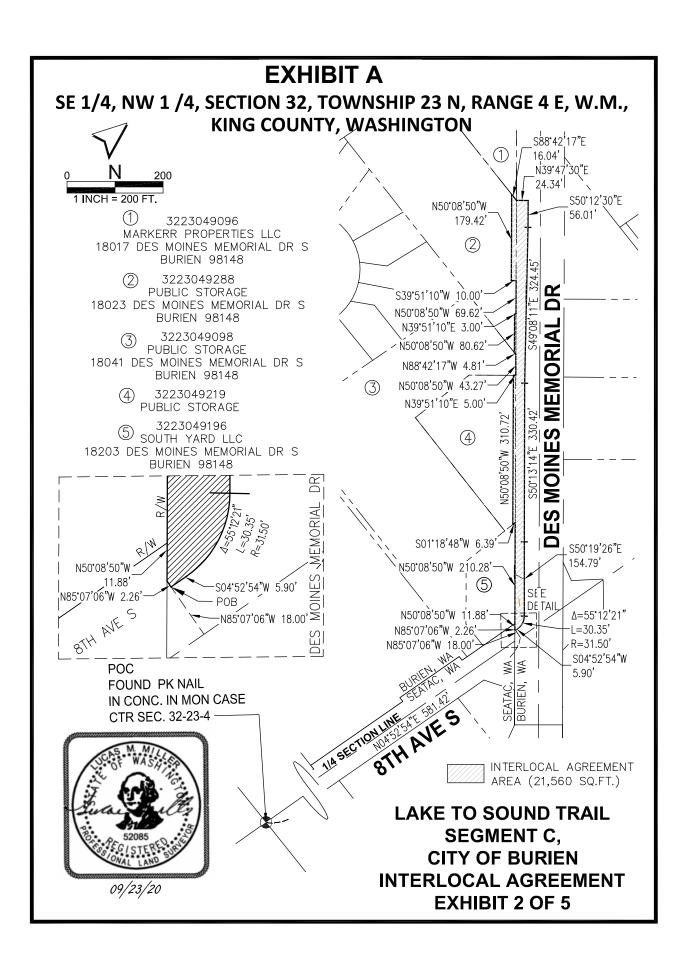
THENCE ALONG SAID CURVE 30.35 FEET THROUGH A CENTRAL ANGLE OF 55°12'20"; THENCE SOUTH 04°52'54" WEST; 5.90 FEET TO THE **POINT OF BEGINNING**;

SITUATE IN THE COUNTY OF KING, STATE OF WASHINGTON.

CONTAINING 21,560 SQ FT MORE OR LESS OR 0.49 ACRES MORE OR LESS



09/23/20



# INTERLOCAL AGREEMENT AREA LEGAL DESCRIPTION

CITY OF BURIEN
INTERLOCAL AGREEMENT

THAT PORTION OF THE NORTHWEST QUARTER OF SECTION 32, TOWNSHIP 23 NORTH, RANGE 4 EAST, WILLAMETTE MERIDIAN IN KING COUNTY, WASHINGTON DESCRIBED AS FOLLOWS:

COMMENCING AT THE CENTER OF SAID SECTION 32;

THENCE NORTH 04°52'54" EAST, 628.26 FEET ALONG THE EAST LINE OF SAID NORTHWEST QUARTER OF SECTION 32 TO THE INTERSECTION OF 8<sup>TH</sup> AVE S AND DES MOINES MEMORIAL DR;

THENCE NORTH 50°08'58" WEST ALONG THE CENTERLINE OF DES MOINES MEMORIAL DR, 882.83FEET; THENCE SOUTH 39°51'02" WEST, 25.62 FEET TO THE **POINT OF BEGINNING**;

THENCE SOUTH 39°47'30" WEST, 24.34 FEET TO THE SOUTHWESTERLY RIGHT OF WAY OF DES MOINES MEMORIAL DR AND THE SOUTH LINE OF TAX PARCEL NUMBER 3223049096;

THENCE NORTH 88°42'17" WEST ALONG SAID SOUTH LINE, 8.02 FEET;

THENCE NORTH 50°08'50" WEST, 219.75 FEET TO THE NORTH LINE OF SAID PARCEL;

THENCE SOUTH 88°46'42" EAST ALONG SAID NORTH LINE, 3.20 FEET;

THENCE NORTH 50°08'50" WEST, 61.56 FEET;

THENCE NORTH 39°51'10" EAST, 3.00 FEET TO THE SOUTHWESTERLY RIGHT OF WAY OF DES MOINES MEMORIAL DR;

THENCE NORTH 50°11'09" WEST, 73.47 FEET TO A CURVE TO THE RIGHT, HAVING A RADIUS OF 613.74 FEET:

THENCE ALONG SAID CURVE 42.85 FEET THROUGH A CENTRAL ANGLE OF 4°00'02";

THENCE SOUTH 43°46'43" WEST, 2.00 FEET TO A NON-TANGENT CURVE TO THE RIGHT, THE CENTER OF WHICH BEARS NORTH 43°45'40" EAST, HAVING A RADIUS OF 625.96 FEET;

THENCE ALONG SAID CURVE 214.65 FEET THROUGH A CENTRAL ANGLE OF 19°38′50";

THENCE SOUTH 63°23'28" WEST, 2.00 FEET;

THENCE NORTH 26°24'14" WEST, 4.50 FEET;

THENCE NORTH 63°48'03" EAST, 2.00 FEET;

THENCE NORTH 25°53'10" WEST, 6.85 FEET;

THENCE SOUTH 64°36'35" WEST, 3.00 FEET TO A NON-TANGENT CURVE TO THE RIGHT, THE CENTER OF WHICH BEARS NORTH 64°25'40" EAST, HAVING A RADIUS OF 630.06;

THENCE ALONG SAID CURVE 37.40 FEET HAVING A CENTRAL ANGLE OF 3°24'05";

THENCE SOUTH 68°00'40" WEST, 2.00 FEET TO A NON-TANGENT CURVE TO THE RIGHT, THE CENTER OF WHICH BEARS NORTH 67°49'47" EAST, HAVING A RADIUS OF 632.06;

THENCE ALONG SAID CURVE 43.08 FEET HAVING A CENTRAL ANGLE OF 3°54'19";

THENCE SOUTH 71°44'06" WEST, 2.50 FEET;

THENCE NORTH 18°03'43" WEST, 4.50 FEET;

THENCE NORTH 72°08'29" EAST, 2.50 FEET TO A NON-TANGENT CURVE TO THE RIGHT, THE CENTER OF WHICH BEARS NORTH 72°08'29" EAST, HAVING A RADIUS OF 632.06;

THENCE ALONG SAID CURVE 58.12 FEET HAVING A CENTRAL ANGLE OF 5°16'05";

THENCE SOUTH 77°24'34" WEST, 2.00 FEET;

THENCE NORTH 12°24'56" WEST, 4.50 FEET;

THENCE NORTH 77°48'58" EAST, 2.00 FEET TO A NON-TANGENT CURVE TO THE RIGHT, THE CENTER OF WHICH BEARS NORTH 77°48'58" EAST, HAVING A RADIUS OF 632.06;

THENCE ALONG SAID CURVE 53.85 FEET HAVING A CENTRAL ANGLE OF 4°52′52":

THENCE NORTH 82°41'50" EAST, 7.00 FEET TO A NON-TANGENT CURVE TO THE RIGHT, THE CENTER OF WHICH BEARS NORTH 82°41'58" EAST, HAVING A RADIUS OF 625.06;

THENCE ALONG SAID CURVE 32.88 FEET HAVING A CENTRAL ANGLE OF 3°00'52";

THENCE SOUTH 31°01'12" WEST, 12.56 FEET;

THENCE NORTH 58°58'48" WEST, 9.00 FEET;

THENCE NORTH 31°01'12" EAST, 12.75 FEET;

THENCE NORTH 59°41'45" WEST, 7.51 FEET;

THENCE NORTH 81°14'38" WEST, 9.14 FEET TO THE NORTHWESTERLY RIGHT OF WAY OF S. NORMANDY RD.:

THENCE NORTH 38°37'48" EAST ALONG SAID NORTHWESTERLY RIGHT OF WAY, 5.27 FEET;

THENCE NORTH 47°04'21" WEST, 9.04 FEET A NON-TANGENT CURVE TO THE RIGHT, THE CENTER OF WHICH BEARS SOUTH 47°04'27" EAST, HAVING A RADIUS OF 28.00;

THENCE ALONG SAID CURVE 63.76 FEET HAVING A CENTRAL ANGLE OF 130°28'30";

THENCE SOUTH 06°35'57" EAST, 69.67 FEET TO A CURVE TO THE LEFT, HAVING A RADIUS OF 356.50 FEET;

THENCE ALONG SAID CURVE 144.15 FEET THROUGH A CENTRAL ANGLE OF 23°10'02";

THENCE SOUTH 29°45'59" EAST, 74.79 FEET TO A CURVE TO THE LEFT, HAVING A RADIUS OF 492 FEET;

THENCE ALONG SAID CURVE 170.73 FEET THROUGH A CENTRAL ANGLE OF 19°52'57";

THENCE SOUTH 49°38′56" EAST, 259.10 FEET;

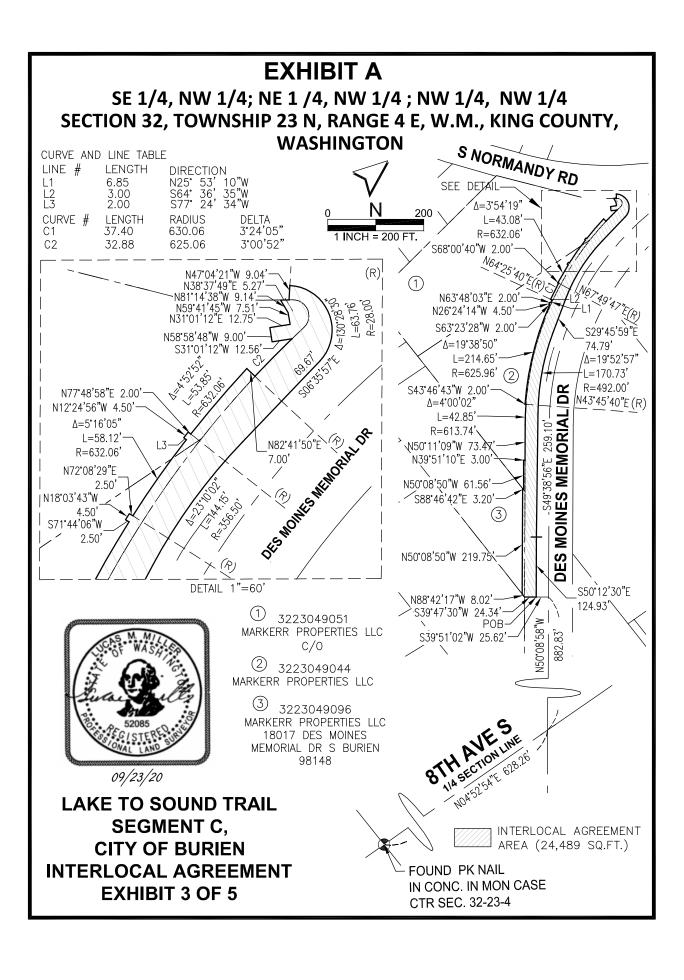
THENCE SOUTH 50°12'30" EAST 124.93 FEET TO THE POINT OF BEGINNING;

SITUATE IN THE COUNTY OF KING, STATE OF WASHINGTON.

CONTAINING 24,489 SQ FT MORE OR LESS OR 0.56 ACRES MORE OR LESS



09/23/20



# INTERLOCAL AGREEMENT AREA LEGAL DESCRIPTION

CITY OF BURIEN
INTERLOCAL AGREEMENT

THAT PORTION OF THE NORTHWEST QUARTER OF THE NORTHWEST QUARTER OF SECTION 32, TOWNSHIP 23 NORTH, RANGE 4 EAST, WILLAMETTE MERIDIAN IN KING COUNTY, WASHINGTON DESCRIBED AS FOLLOWS:

### AREA 'A'

COMMENCING AT THE NORTH QUARTER CORNER OF SAID SECTION 32;

THENCE NORTH 88°55'44" WEST, 1097.53 FEET ALONG THE NORTH LINE OF SAID SECTION 32 TO THE CENTERLINE OF S. NORMANDY RD BEING A NON-TANGENT CURVE TO THE RIGHT, THE CENTER OF WHICH BEARS NORTH 85°15'20" WEST, HAVING A RADIUS OF 1035.87 FEET;

THENCE ALONG SAID CURVE 526.37 FEET THROUGH A CENTRAL ANGLE OF 29°06'52";

THENCE ALONG SAID CENTERLINE THE FOLLOWING COARSES AND DISTANCES;

THENCE SOUTH 33°51'32" WEST, 1.12 FEET TO A TANGENT CURVE TO THE LEFT HAVING A RADIUS OF 286.49 FEET;

THENCE ALONG SAID CURVE 115.30 FEET THROUGH A CENTRAL ANGE OF 23°03'34" TO A CURVE TO THE LEFT HAVING A RADIUS OF 575.06 FEET;

THENCE ALONG SAID CURVE 43.98 FEET THROUGH A CENTRAL ANGLE OF 04°22'57"

THENCE LEAVING SAID CENTERLINE NORTH 84°28'19" WEST, 74.29 FEET TO THE **POINT OF BEGINNING**; THENCE NORTH 54°08'54" WEST, 10.34 FEET TO THE NORTHWESTERLY RIGHT OF WAY OF DES MOINES MEMORIAL DR.;

THENCE NORTH 35°26'52" EAST, 4.20 FEET ALONG SAID RIGHT WAY;

THENCE NORTH 35°26'32" EAST, 18.87 FEET ALONG SAID RIGHT WAY

TO THE WESTERLY RIGHT OF WAY OF AMBAUM BOULEVARD S.;

THENCE NORTH 07°24'46" WEST, 74.78 FEET ALONG SAID RIGHT OF WAY;

THENCE NORTH 83°47'23" EAST, 27.90 FEET;

THENCE SOUTH 06°12'37" EAST, 47.44 FEET TO A TANGENT CURVE TO THE RIGHT HAVING A RADIUS OF 36.00 FEET;

THENCE ALONG SAID CURVE 26.43 FEET THROUGH A CENTRAL ANGE OF 42°03'44";

THENCE SOUTH 35°51'06" WEST, 36.88 FEET TO THE **POINT OF BEGINNING**;

### AREA 'B'

COMMENCING AT THE NORTH QUARTER CORNER OF SAID SECTION 32;

THENCE NORTH 88°55'44" WEST, 1097.53 FEET ALONG THE NORTH LINE OF SAID SECTION 32 TO THE CENTERLINE OF S. NORMANDY RD BEING A NON-TANGENT CURVE TO THE RIGHT; THE CENTER OF WHICH BEARS NORTH 85°15'20" WEST, HAVING A RADIUS OF 1035.87 FEET;

THENCE ALONG SAID CURVE 526.37 FEET THROUGH A CENTRAL ANGLE OF 29°06'52";

THENCE ALONG SAID CENTERLINE THE FOLLOWING COARSES AND DISTANCES;

THENCE SOUTH 33°51'32" WEST, 1.12 FEET TO A TANGENT CURVE TO THE LEFT HAVING A RADIUS OF 286.49 FEET;

THENCE ALONG SAID CURVE 67.85 FEET THROUGH A CENTRAL ANGE OF 13°34'15"

THENCE LEAVING SAID CENTERLINE SOUTH 69°42'38" EAST, 13.77 FEET TO THE EASTERLY RIGHT OF WAY OF DES MOINES MEMORIAL ALSO BEING THE **POINT OF BEGINNING**;

THENCE SOUTH 69°42'38" EAST, 36.23 FEET TO A NON-TANGENT CURVE TO THE LEFT, THE CENTER OF WHICH BEARS SOUTH 69°42'38" EAST, HAVING A RADIUS OF 236.48 FEET;

THENCE ALONG SAID CURVE 39.16 FEET THROUGH A CENTRAL ANGLE OF 9°29'19" TO A NON-TANGENT CURVE TO THE LEFT, THE CENTER OF WHICH BEARS SOUTH 79°11'57" EAST, HAVING A RADIUS OF 525.06;

THENCE ALONG SAID CURVE 32.65 FEET THROUGH A CENTRAL ANGLE OF 3°33'47";

THENCE LEAVING SAID RIGHT OF WAY NORTH 69°42'38" WEST, 26.79 FEET TO A NON-TANGENT CURVE TO THE RIGHT, THE CENTER OF WHICH BEARS NORTH 42°46'36" EAST, HAVING A RADIUS OF 30.00; THENCE ALONG SAID CURVE 32.14 FEET THROUGH A CENTRAL ANGLE OF 61°23'10" TO A NON-TANGENT CURVE TO THE RIGHT, THE CENTER OF WHICH BEARS SOUTH 75°50'15" EAST, HAVING A RADIUS OF 346.47 FEET:

THENCE ALONG SAID CURVE 13.65 FEET THROUGH A CENTRAL ANGLE OF 2°15'27"; THENCE NORTH 21°08'10" EAST, 32.89 FEET TO THE **POINT OF BEGINNING**;

SITUATE IN THE COUNTY OF KING, STATE OF WASHINGTON.

CONTAINING 4,759 SQ FT MORE OR LESS OR 0.11 ACRES MORE OR LESS

