TECHNICAL CORRECTIONS OVERVIEW

This package documents technical corrections needed to update the 2009 High Conservation Value Property Inventory, as amended in 2015, to reflect current and accurate information.

These changes are already incorporated into the updated inventory list and maps for the High Conservation Value Properties presented in Attachment A.

This package consists of:

- Technical Corrections Overview
- Technical Corrections Summary Table (alphabetical by site)
- Technical Corrections Maps (alphabetical by site)

TECHNICAL CORRECTIONS CATEGORIES

The changes fall into the following two main categories "Map Corrections" and "Inventory Error Corrections." The following pages describe the technical corrections in detail by site; there are corresponding maps documenting the changes (except for site name changes).

1. MAP CORRECTIONS

a. Parcel Redraws

Parcel boundaries were redrawn during GIS shapefile updates by Assessor's Office, affecting spatial depiction of a parcel in GIS but not changing legal description. The redrawn parcels better depict river shoreline, road edge, or correct a past error in parcel depiction. Only changes that resulted in >0.01 acre have been documented.

b. Parcel Number Changes

Parcel number was changed by the Assessor's Office.

c. Ownership Interest Changes

Easement was listed on an earlier High Conservation Value Property Inventory; King County subsequently acquired fee title to the property.

d. Site Name Changes

Site name was changed by King County Parks.

e. Inventory List Errors

Inventory map contained parcels that were accidentally omitted from previous inventory update.

2. INVENTORY ERROR CORRECTIONS

Correcting the inventory to remove a property interest that was included in by error; we did not hold title to that property interest at the time of the last inventory adoption.

"PARCEL REDRAW" DETAILS

The acreage changes due to "Parcel Redraws" are indicated on the maps as follows:

Map Legend		Description	Guide to Acreage
			Listed on Map
777	Portion removed due	Depicts land that was removed	- X.XX e.g0.04
	to parcel redraw	from the edges of an HCV (High	The number indicates the total
		Conservation Value) Inventory	acreage removed from that parcel
		parcel due to parcel boundary	(totaling the changes along all
		redraw by Assessor's Office.	edges)
5333	Portion added due to	Depicts land that was added to	+ X.XX e.g. +0.04
	parcel redraw	the edges of an HCV Inventory	The number indicates the total
		parcel due to parcel boundary	acreage added to that parcel
		redraw by the Assessor's Office	(totaling the changes along all
		•	edges)
	Parcel redraw	Acreage change affects two HCV	(X.XX) e.g. (0.04)
	affecting two HCV parcels (HCV=High Conservation Value Inventory)	Inventory parcels – typically an	The number indicates the change
		internal change by which the	affecting the two adjacent parcels
		acreage lost from one parcel is	(representing the amount lost
		gained by the other.	from one parcel and gained by
			adjacent parcel)

TECHNICAL CORRECTIONS SUMMARY TABLE

		1. MAP CORRECTIONS				2. INVENTORY ERROR CORRECTIONS		
Count	2000	a. Parcel Redraws	b. Parcel Number Changes	c. Ownership Interest Changes	d. Site Name Changes	e. Inventory List Errors	Inventory Error Corrections	
1	Big Bend Natural Area	Assessor's Maps more accurately redrawn with current information (see map).						
2		Natural Area - technical correcti	ions are listed below by map name	e				
2a	Big Spring/Newaukum Creek Natural Area - 236th Ave SE and SE 424th St			King County acquired fee simple interests in portions of former parcel 1520069029 (9/23/2019). Reassigned to parcel 1520069100 in 2019 and recommended for inclusion in HCVP inventory. Remaining Conservation Easement interest retained as parcel 1520069100.				
	Big Spring/Newaukum Creek Natural Area - East	Assessor's Maps more accurately redrawn with current information (see map).		Portion of parcel 1420069014 Conservation Easement interest acquired by King County 11/12/2003. Fee Simple interest acquired by King County 2/8/2019. Area included in HCVP inventory under parcel 1420069014 in 2015.				
		 technical corrections are listed b 	pelow by map name					
3a	Black Diamond Open Space - SE 288th St	Assessor's Maps more accurately redrawn with current information (see map)						
3b	Black Diamond Open Space - East	Assessor's Maps more accurately redrawn with current information (see map)						
4	BN Peninsula Natural Area and Wetland 79 Natural Area	Assessor's Maps more accurately redrawn with current information (see map)						
5	Boxley Creek Site	Assessor's Maps more accurately redrawn with current information (see map)						
6	Camp River Ranch	Assessor's Maps more accurately redrawn with current information (see map)			Name changed from "Girl Scouts Totem Council" to "Camp River Ranch"			
7	Carey Creek Natural Area	Assessor's Maps more accurately redrawn with current information (see map)						
8	Cedar Creek Park	Assessor's Maps more accurately redrawn with current information (see map)			Name changed from "Cedar Downs Site" to "Cedar Creek Park"			
9	Cold Creek Natural Area	Assessor's Maps more accurately redrawn with current information (see map)						
10	Cougar Mountain Regional V	Wildland Park - technical corrections are listed below by map name						
10a	Cougar Mountain Regional Wildland Park - 166th Way SE	Assessor's Maps more accurately redrawn with current information (see map)						
10b	Cougar Mountain Regional Wildland Park - 172nd Ave SE	Assessor's Maps more accurately redrawn with current information (see map)						

April 2022

TECHNICAL CORRECTIONS SUMMARY TABLE

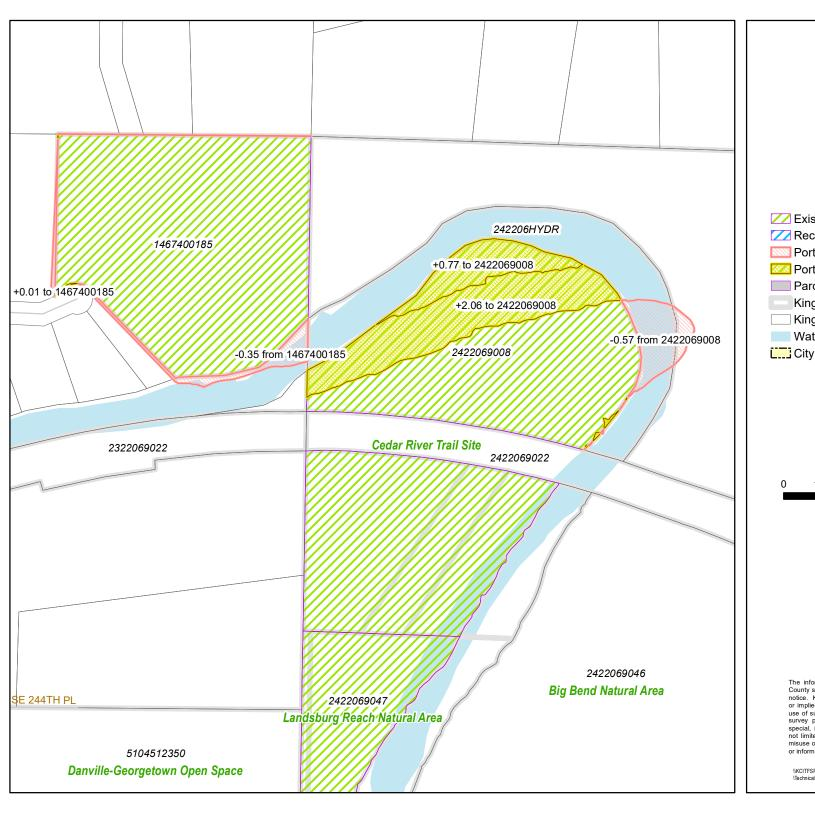
		1				ı		
10c	Cougar Mountain Regional	Assessor's Maps more						
	Wildland Park - Sky Country	accurately redrawn with current						
	Trailhead	information (see map)						
11	Crow Marsh Natural Area	Assessor's Maps more						
		accurately redrawn with current						
		information (see map)						
10	D D D 131 14	\ 1/	11 1 1					
		ea - technical corrections are listed	below by map name					
12a	Dorre Don Reach Natural	Assessor's Maps more						
	Area - East Parcel	accurately redrawn with current						
		information (see map)						
12b	Dorre Don Reach Natural	Assessor's Maps more						
120	Area - North Parcels	accurately redrawn with current						
	rica rotal raiceis	information (see map)						
		, ,,						
12c	Dorre Don Reach Natural	Assessor's Maps more						
	Area - South Parcels	accurately redrawn with current						
		information (see map)						
12d	Dorre Don Reach Natural	Assessor's Maps more						
	Area - West Parcels	accurately redrawn with current						
	rica west rareers	information (see map)						
		, ,,						
13	Fall City Natural Area	Assessor's Maps more						
		accurately redrawn with current						
		information (see map)						
14	Grand Ridge Park - technical	corrections are listed below by ma	ap name					
	Grand Ridge Park - Grand	Assessor's Maps more	1					
174	Ridge Drive	accurately redrawn with current						
	Ridge Drive							
		information (see map)						
14b	Grand Ridge Park - Water	Assessor's Maps more						
	Tower Parcel	accurately redrawn with current						
		information (see map)						
1.5	G 7: 37 11	1 1 1 2 1 1 1						
15		echnical corrections are listed below	w by map name					
15a	Green River Natural Area -	Assessor's Maps more						
	Center East	accurately redrawn with current						
		information (see map)						
15b	Green River Natural Area -	Assessor's Maps more						
	Center West	accurately redrawn with current						
	Center West	information (see map)						
15c	Green River Natural Area -	Assessor's Maps more						
	Southwest	accurately redrawn with current						
		information (see map)						
15d	Green River Natural Area -	Assessor's Maps more						
	West	accurately redrawn with current						
		information (see map)						
	X 47							
16		technical corrections are listed belo	ow by map name					
16a	Griffin Creek Natural Area -	Assessor's Maps more						
	East	accurately redrawn with current						
		information (see map)						
16b	Griffin Creek Natural Area -	Assessor's Maps more				+		
100								
	West	accurately redrawn with current						
		information (see map)						
		information (see map)						
17	Lower Peterson Creek	(1/						
17		Assessor's Maps more						
17	Lower Peterson Creek Corridor Natural Area	Assessor's Maps more accurately redrawn with current						
	Corridor Natural Area	Assessor's Maps more accurately redrawn with current information (see map)						
17	Corridor Natural Area Middle Evans Creek Natural	Assessor's Maps more accurately redrawn with current information (see map) Assessor's Maps more						
	Corridor Natural Area	Assessor's Maps more accurately redrawn with current information (see map) Assessor's Maps more accurately redrawn with current						
	Corridor Natural Area Middle Evans Creek Natural	Assessor's Maps more accurately redrawn with current information (see map) Assessor's Maps more						
18	Corridor Natural Area Middle Evans Creek Natural Area	Assessor's Maps more accurately redrawn with current information (see map) Assessor's Maps more accurately redrawn with current	re listed below by map name					

April 2022

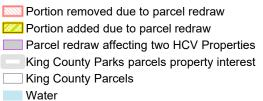
TECHNICAL CORRECTIONS SUMMARY TABLE

19a	NEIT FIG 1:	1.36				1
19a	Middle Fork Snoqualmie Natural Area - East	Assessor's Maps more accurately redrawn with current				
	Naturai Area - East					
		information (see map)				
19b	Middle Fork Snoqualmie	Assessor's Maps more				
	Natural Area - West	accurately redrawn with current information (see map)				
20	Month of Tools a National Aus		11 1			
	·	a - technical corrections are listed	below by map name			
20a	Mouth of Taylor Natural	Assessor's Maps more				
		accurately redrawn with current				
	197th Pl	information (see map)				
20b	Mouth of Taylor Natural	Assessor's Maps more				
	Area - North	accurately redrawn with current				
		information (see map)				
20c	Mouth of Taylor Natural	Assessor's Maps more				
	Area - South	accurately redrawn with current				
		information (see map)				
21	Patterson Creek Natural	Assessor's Maps more				
	Area	accurately redrawn with current				
		information (see map)				
22	Peterson Lake Natural Area					According to the deed, Petrovitsky Road right of way was
		accurately redrawn with current				never part of KC ownership, so this area that crosses parcel
		information (see map)				0522069009 should not have been part of the HCVP.
						0322009009 should not have been part of the fie vi .
23	Rock Creek Natural Area	Assessor's Maps more				
		accurately redrawn with current				
		information (see map)				
24	Shadow Lake Natural Area			King County acquired fee		
				simple interest of parcel		
				1822069002 (2/7/2015), which		
				had previously been shown as		
				easement interest in HCVP		
				inventory.		
25	Shinglemill Creek Natural					In 2016, a portion of parcel 1923039026 that had formerly
	Area					been shown as part of the parcel was changed to a road
						right of way. Assessor maps of the area now reference
						County Ordinance 18723 (recording number
						20180511000364), vacating this area as a road right of
						way. The deed for the County conservation easement does
						not appear to reference this area, so its inclusion in the
2.	0 1 1 7 7 7					2015 HCVP inventory was in error.
26	Snoqualmie Forest - Section					
	5-25-9	accurately redrawn with current				
		information (see map)				
27	Three Forks Park	Assessor's Maps more				
		accurately redrawn with current				
		information (see map)				
28	Tokul Creek Forest	Assessor's Maps more				
		accurately redrawn with current				
		information (see map)				
29	Tokul Creek Forest and	Assessor's Maps more				
	Snoqualmie Forest	accurately redrawn with current				
		information (see map)				
			1		1	

Page 3 April 2022



Big Bend Natural Area



ZZ Existing High Conservation Value Properties

Recommended 2020 addition



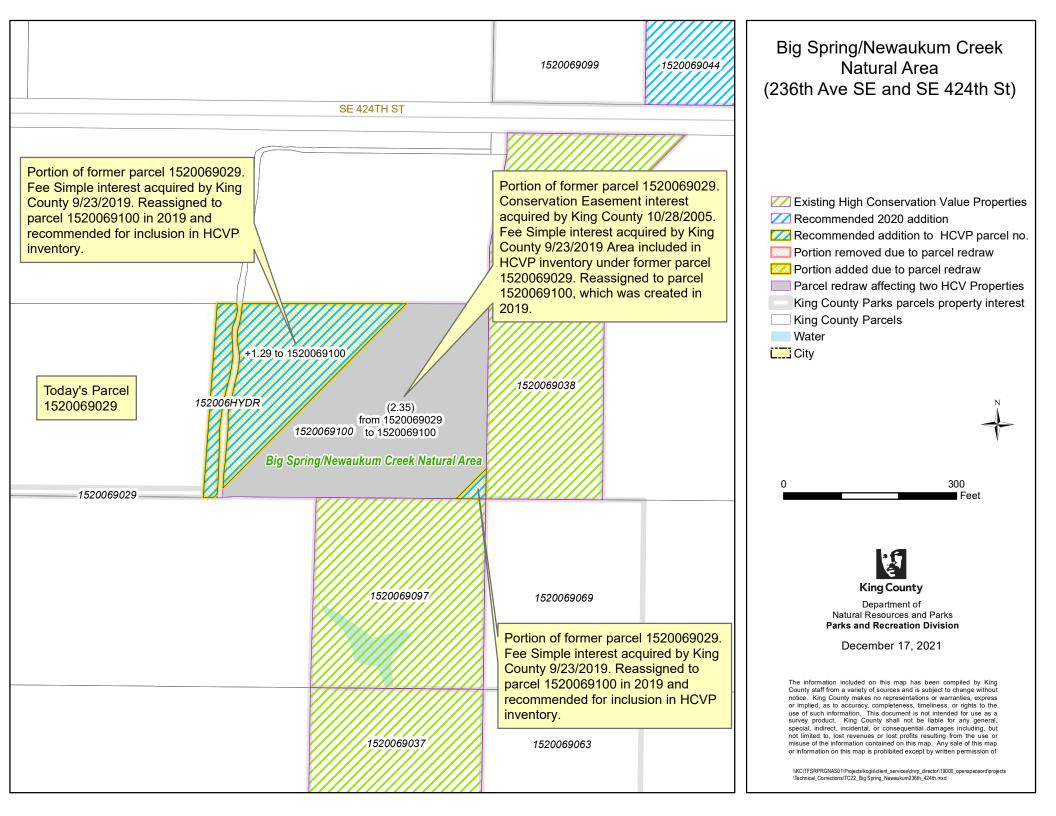


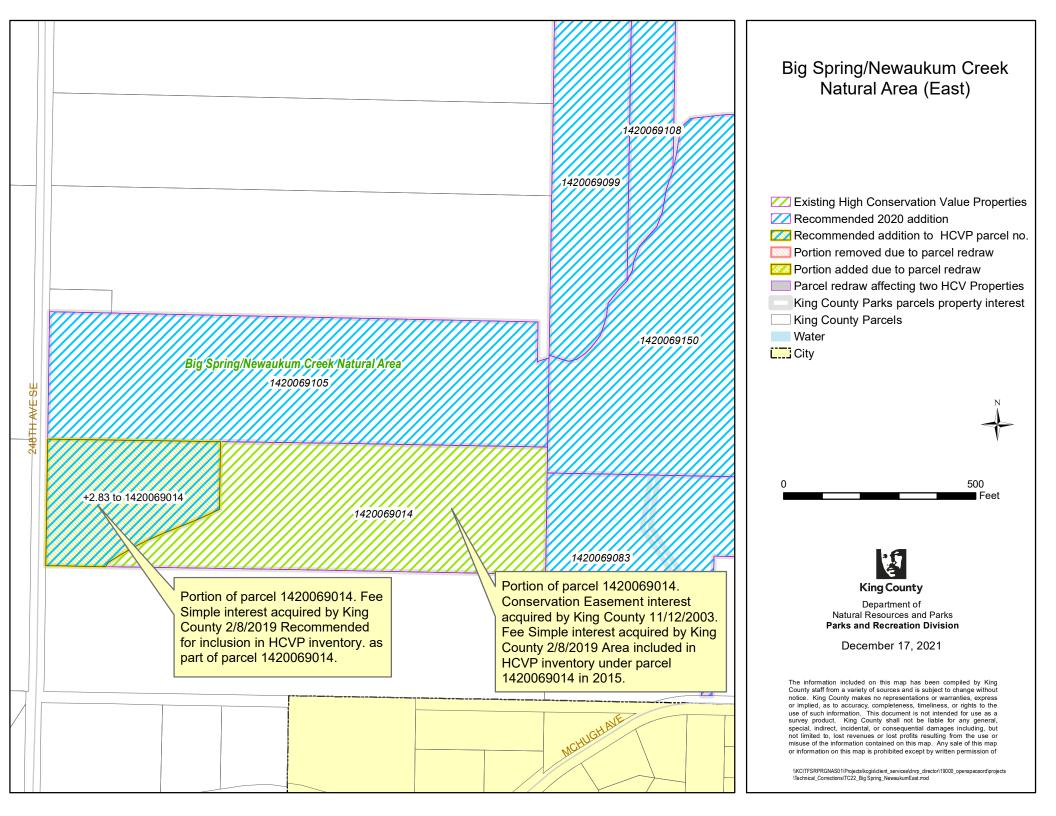
Department of Natural Resources and Parks Parks and Recreation Division

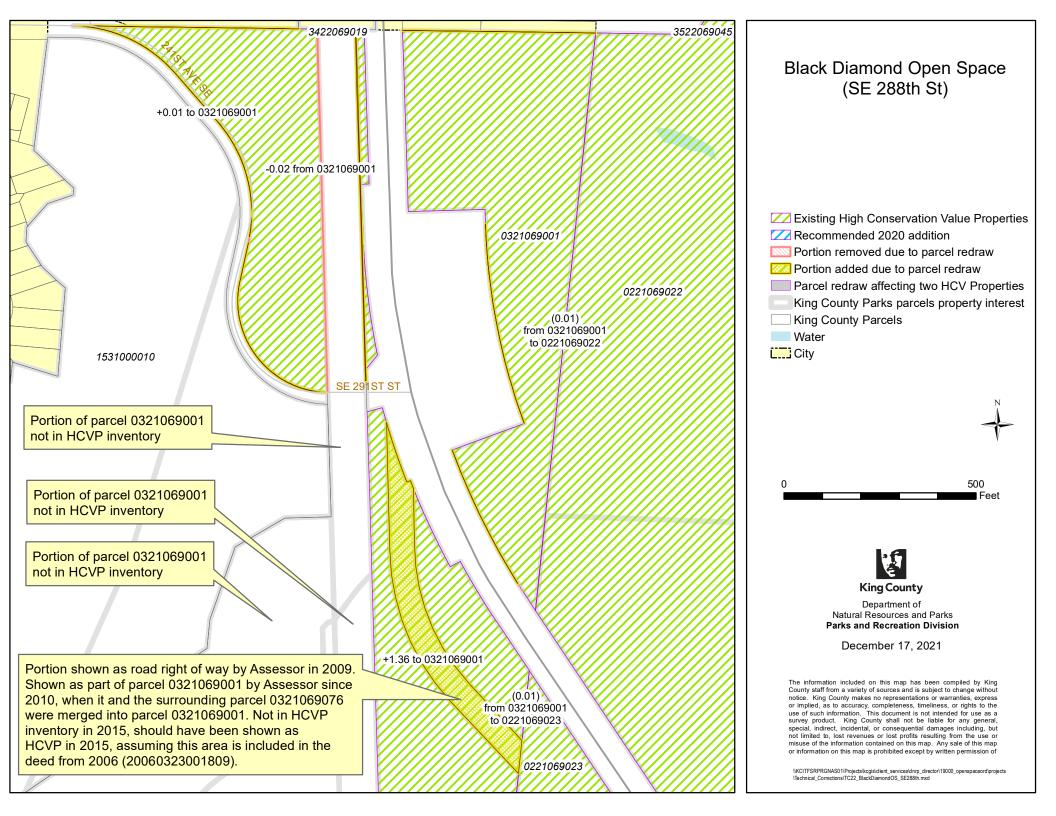
December 17, 2021

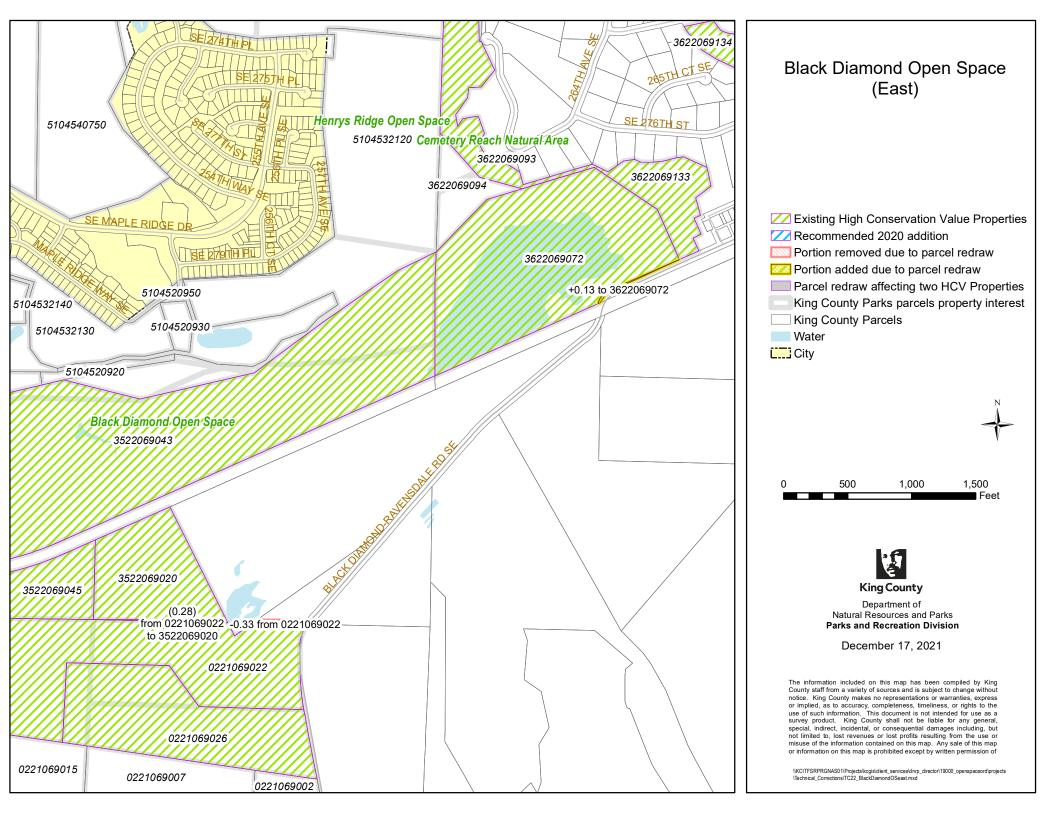
The information included on this map has been compiled by King County staff from a variety of sources and is subject to change without notice. King County makes no representations or warranties, express or implied, as to accuracy, completeness, timeliness, or rights to the use of such information. This document is not intended for use as a survey product. King County shall not be liable for any general, special, indirect, incidental, or consequential damages including, but not limited to, lost revenues or lost profits resulting from the use or misuse of the information contained on this map. Any sale of this map or information on this map is prohibited except by written permission of

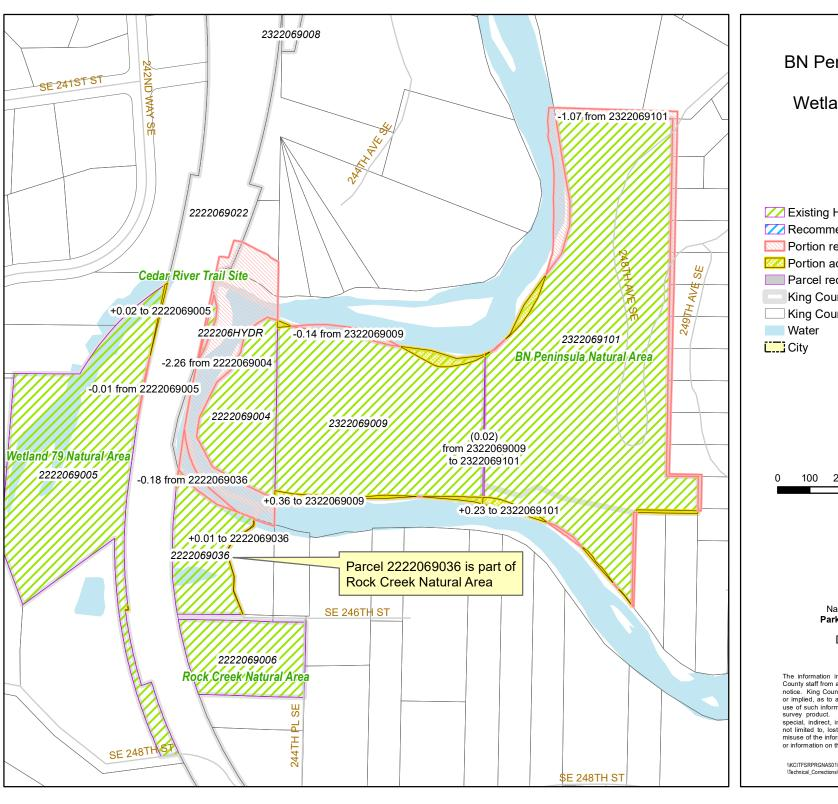
\KCITFSRPRGNAS01\Projects\kcgis\client_services\dnrp_director\19000_openspaceord\projects \Technical_Corrections\TC22_BigBendNA.mxd











BN Peninsula Natural Area and Wetland 79 Natural Area

Existing High Conservation Value Properties

Recommended 2020 addition

Portion removed due to parcel redraw


Portion added due to parcel redraw

Parcel redraw affecting two HCV Properties

King County Parks parcels property interest

☐ King County Parcels



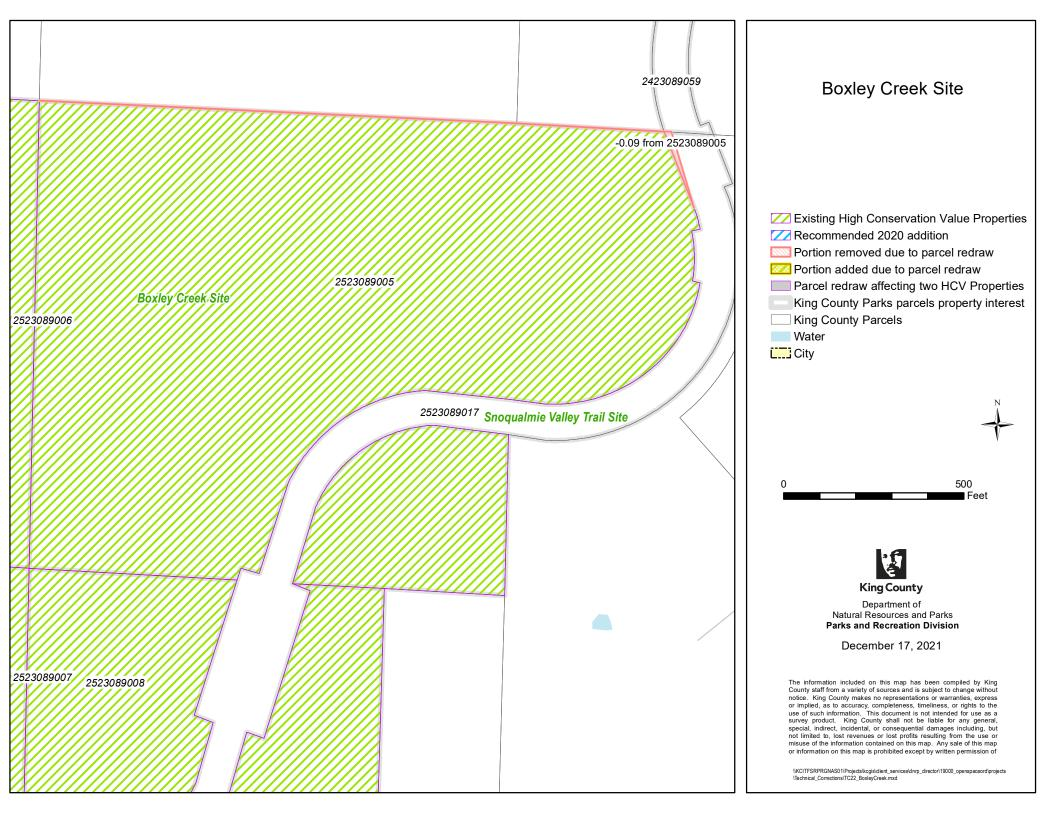


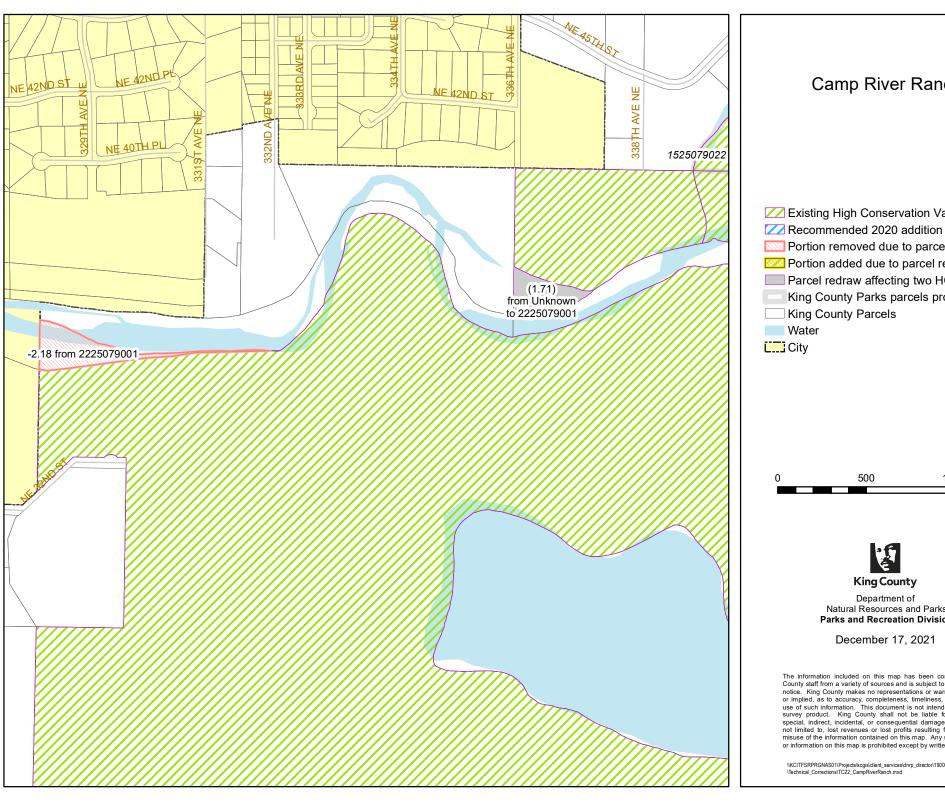


Department of Natural Resources and Parks Parks and Recreation Division

December 17, 2021

The information included on this map has been compiled by King County staff from a variety of sources and is subject to change without notice. King County makes no representations or warranties, express or implied, as to accuracy, completeness, timeliness, or rights to the use of such information. This document is not intended for use as a survey product. King County shall not be liable for any general, special, indirect, incidental, or consequential damages including, but not limited to, lost revenues or lost profits resulting from the use or misuse of the information contained on this map. Any sale of this map or information on this map is prohibited except by written permission of





Camp River Ranch

ZZ Existing High Conservation Value Properties

Portion removed due to parcel redraw

Portion added due to parcel redraw

Parcel redraw affecting two HCV Properties

King County Parks parcels property interest



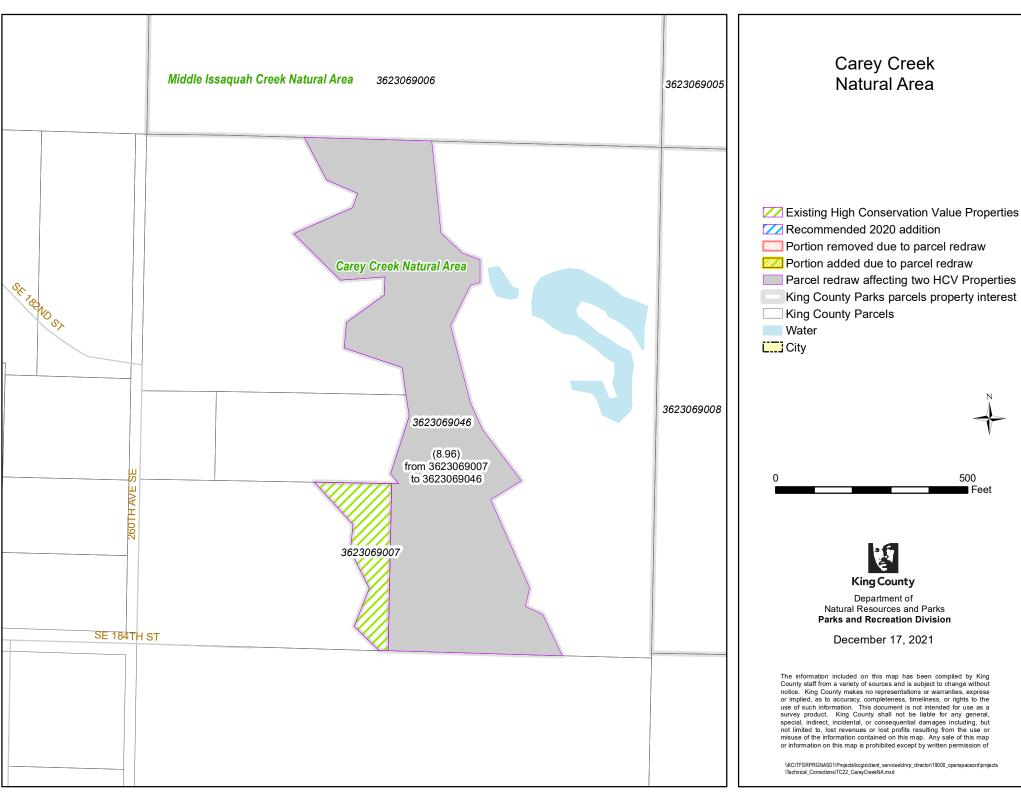




Natural Resources and Parks **Parks and Recreation Division**

The information included on this map has been compiled by King County staff from a variety of sources and is subject to change without notice. King County makes no representations or warranties, express or implied, as to accuracy, completeness, timeliness, or rights to the use of such information. This document is not intended for use as a survey product. King County shall not be liable for any general, special, indirect, incidental, or consequential damages including, but not limited to, lost revenues or lost profits resulting from the use or misuse of the information contained on this map. Any sale of this map or information on this map is prohibited except by written permission of

\KCITFSRPRGNAS01\Projects\kcgis\dient_services\dnrp_director\19000_openspaceord\projects



Carey Creek Natural Area

Recommended 2020 addition Portion removed due to parcel redraw

Portion added due to parcel redraw

King County Parks parcels property interest

☐ King County Parcels





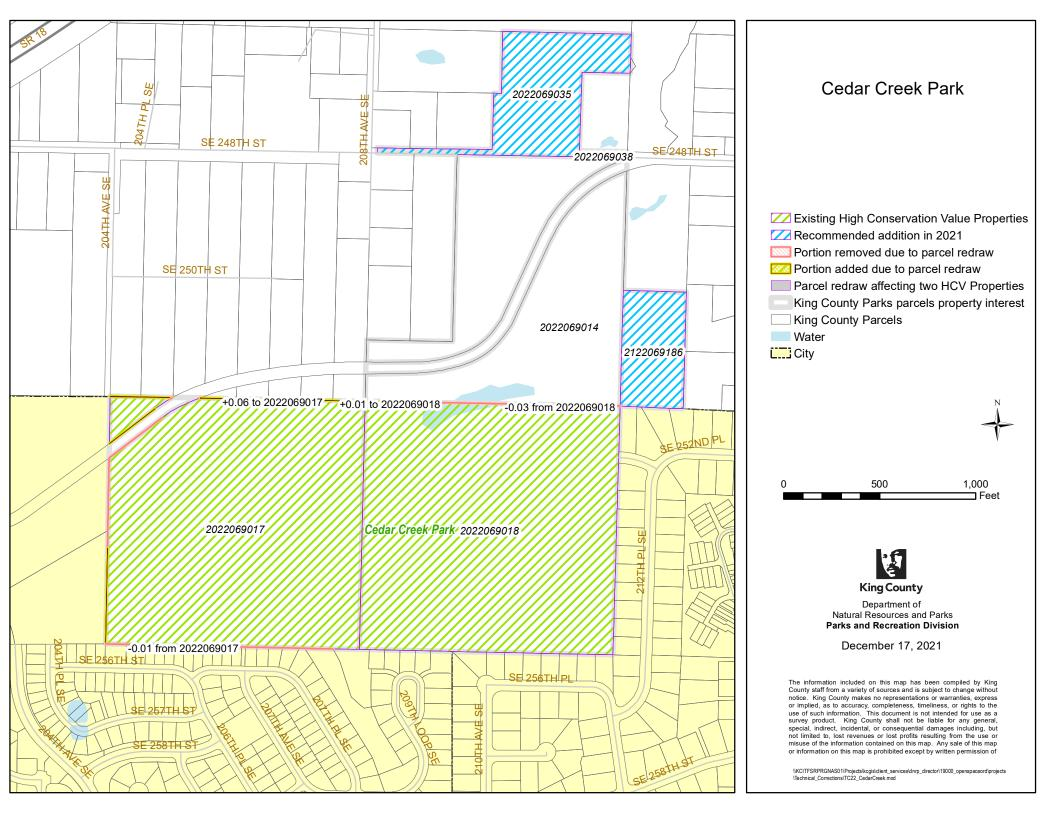


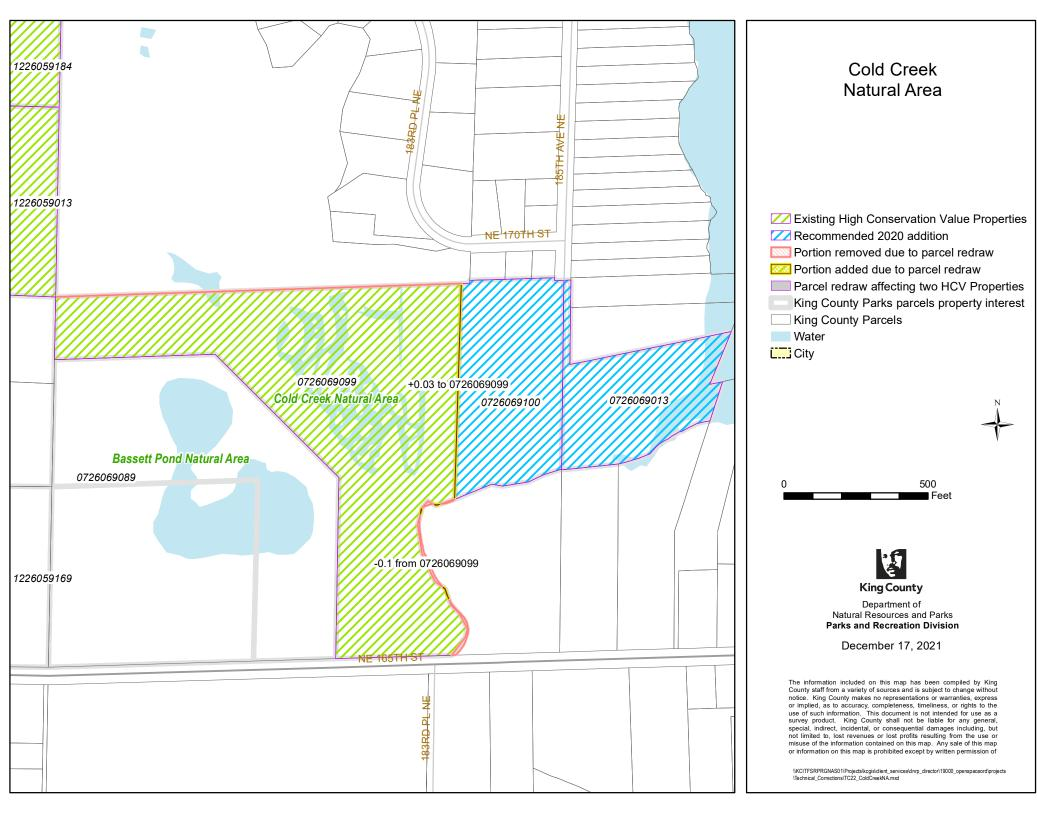
Department of Natural Resources and Parks Parks and Recreation Division

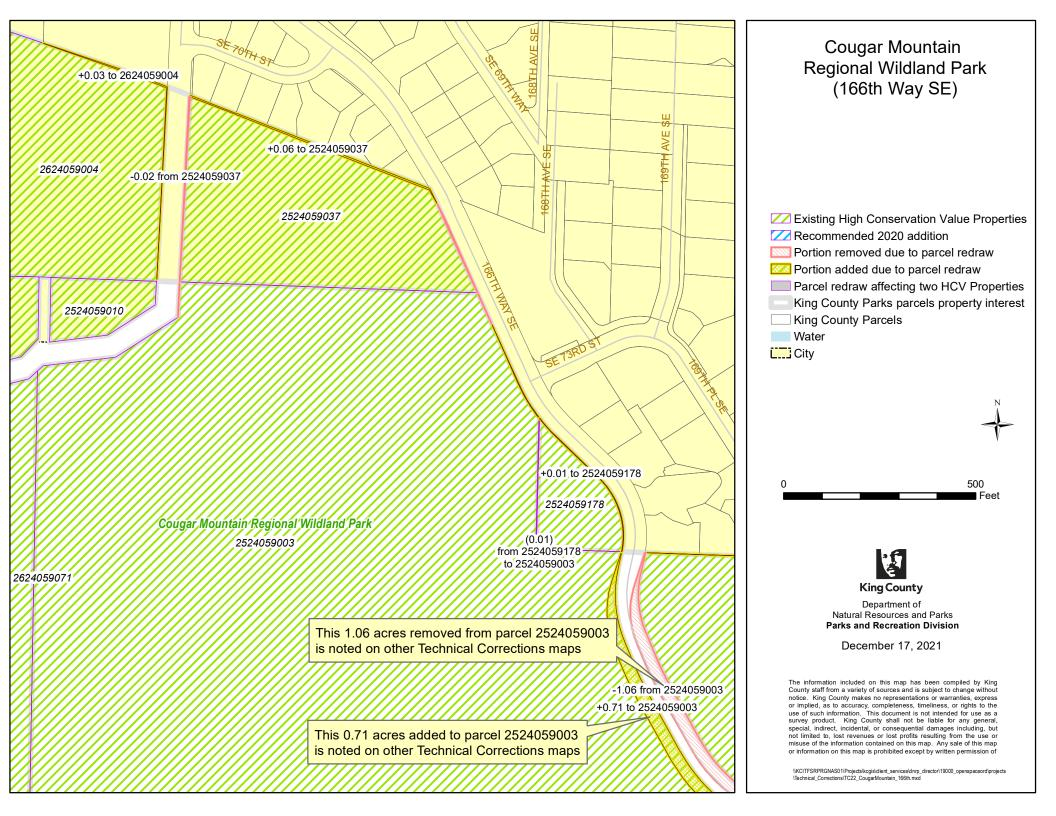
December 17, 2021

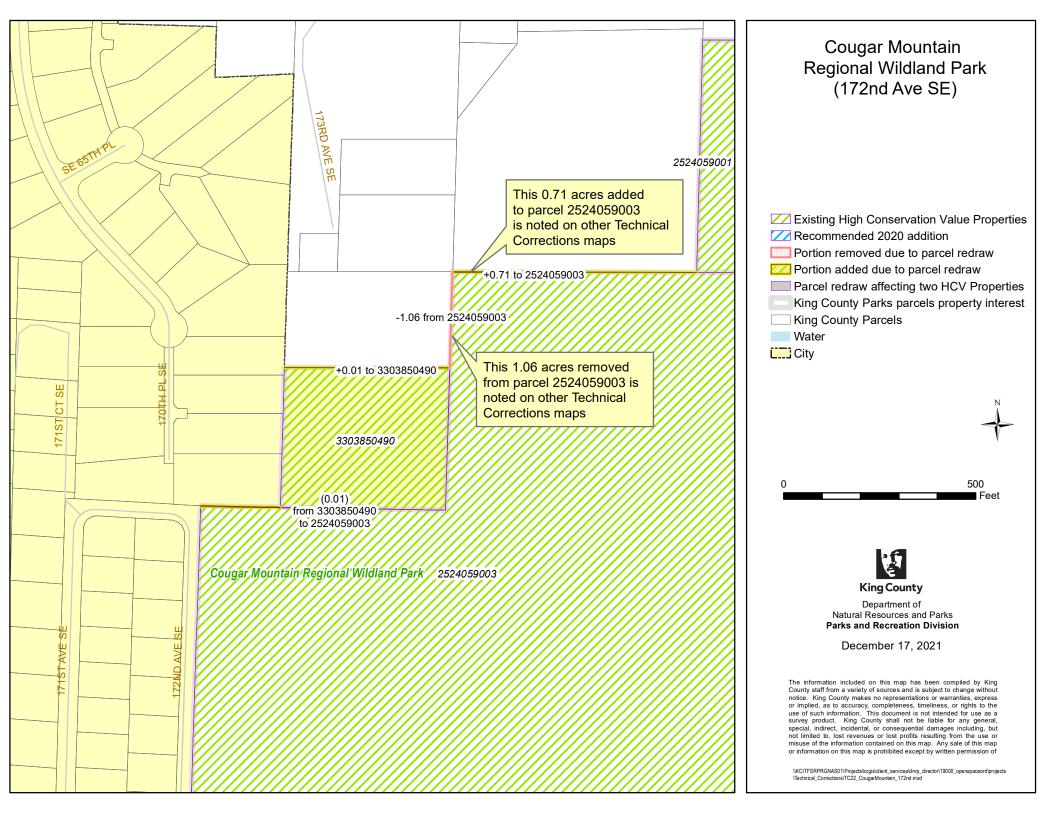
The information included on this map has been compiled by King County staff from a variety of sources and is subject to change without notice. King County makes no representations or warranties, express or implied, as to accuracy, completeness, timeliness, or rights to the use of such information. This document is not intended for use as a survey product. King County shall not be liable for any general, special, indirect, incidental, or consequential damages including, but not limited to, lost revenues or lost profits resulting from the use or misuse of the information contained on this map. Any sale of this map or information on this map is prohibited except by written permission of

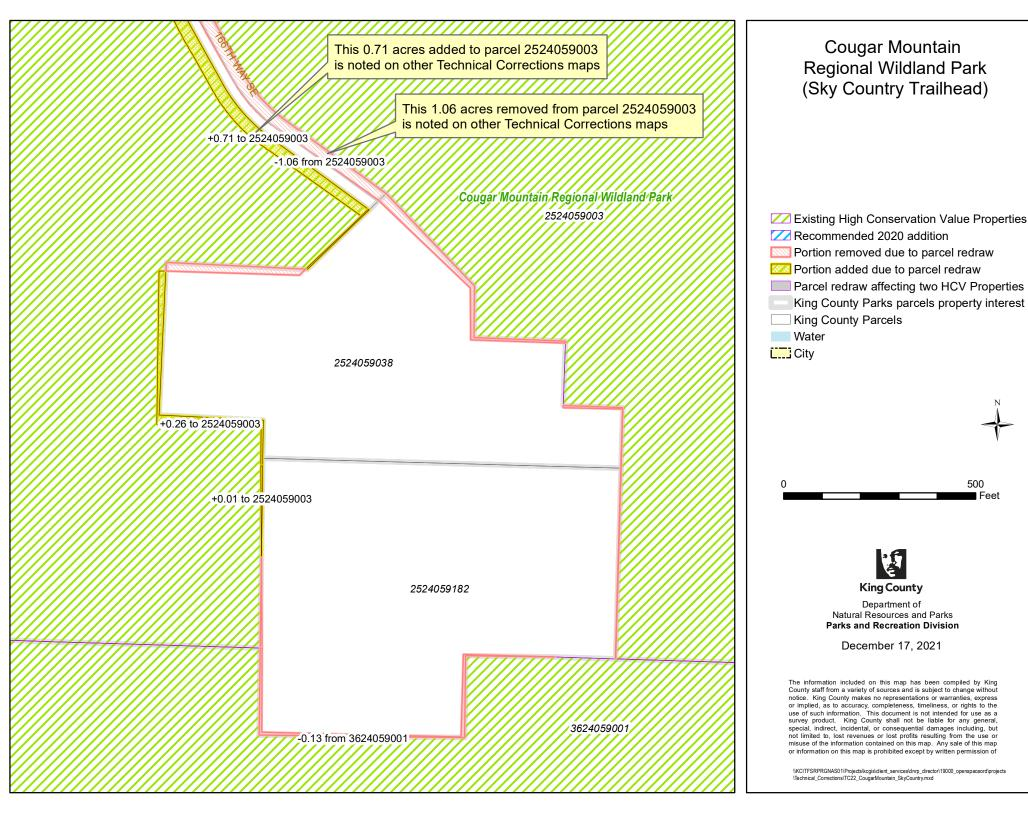
\KCITFSRPRGNAS01\Projects\kcgis\dient_services\dnrp_director\19000_openspaceord\projects \Technical_Corrections\TC22_CareyCreekNA.mxd













Crow Marsh Natural Area

Existing High Conservation Value Properties
 Recommended 2020 addition
 Portion removed due to parcel redraw
 Portion added due to parcel redraw
 Parcel redraw affecting two HCV Properties
 King County Parks parcels property interest
 King County Parcels
 Water



0 100 200 300 400 500 Feet

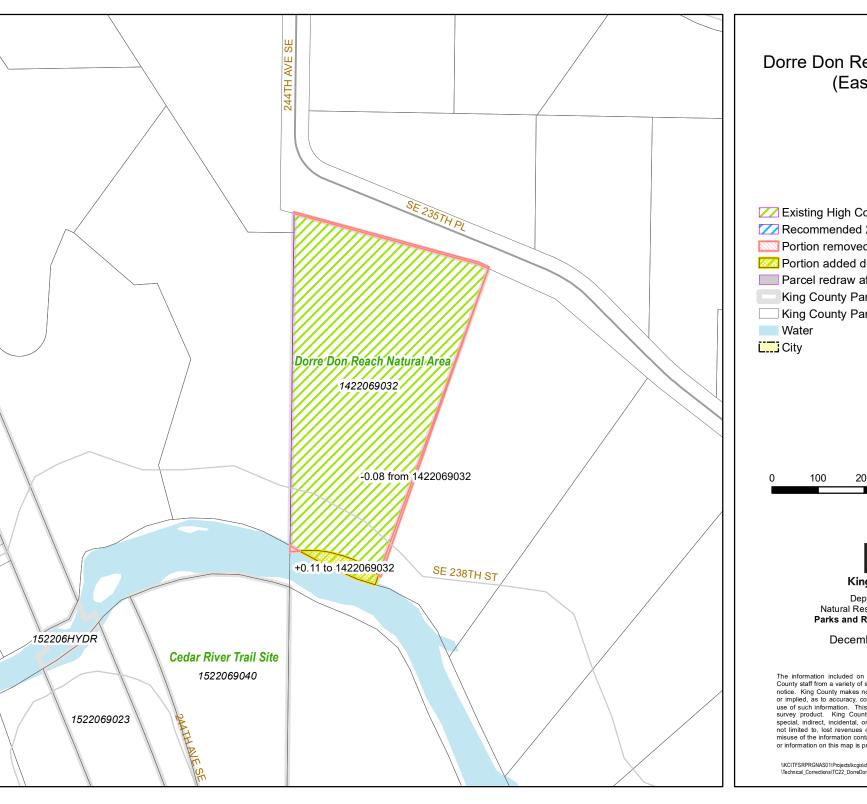


Department of Natural Resources and Parks Parks and Recreation Division

December 17, 2021

The information included on this map has been compiled by King County staff from a variety of sources and is subject to change without notice. King County makes no representations or warranties, express or implied, as to accuracy, completeness, timeliness, or rights to the use of such information. This document is not intended for use as a survey product. King County shall not be liable for any general, special, indirect, incidental, or consequential damages including, but not limited to, lost revenues or lost profits resulting from the use or misuse of the information contained on this map. Any sale of this map or information on this map is prohibited except by written permission of

\KCITFSRPRGNAS01\Projects\cgis\client_services\dnrp_director\19000_openspaceord\projects \Technical_Corrections\TC22_CrowMarshNA.mxd



Dorre Don Reach Natural Area (East Parcel)

ZZ Existing High Conservation Value Properties

Recommended 2020 addition

Portion removed due to parcel redraw

Portion added due to parcel redraw

Parcel redraw affecting two HCV Properties

King County Parks parcels property interest

☐ King County Parcels





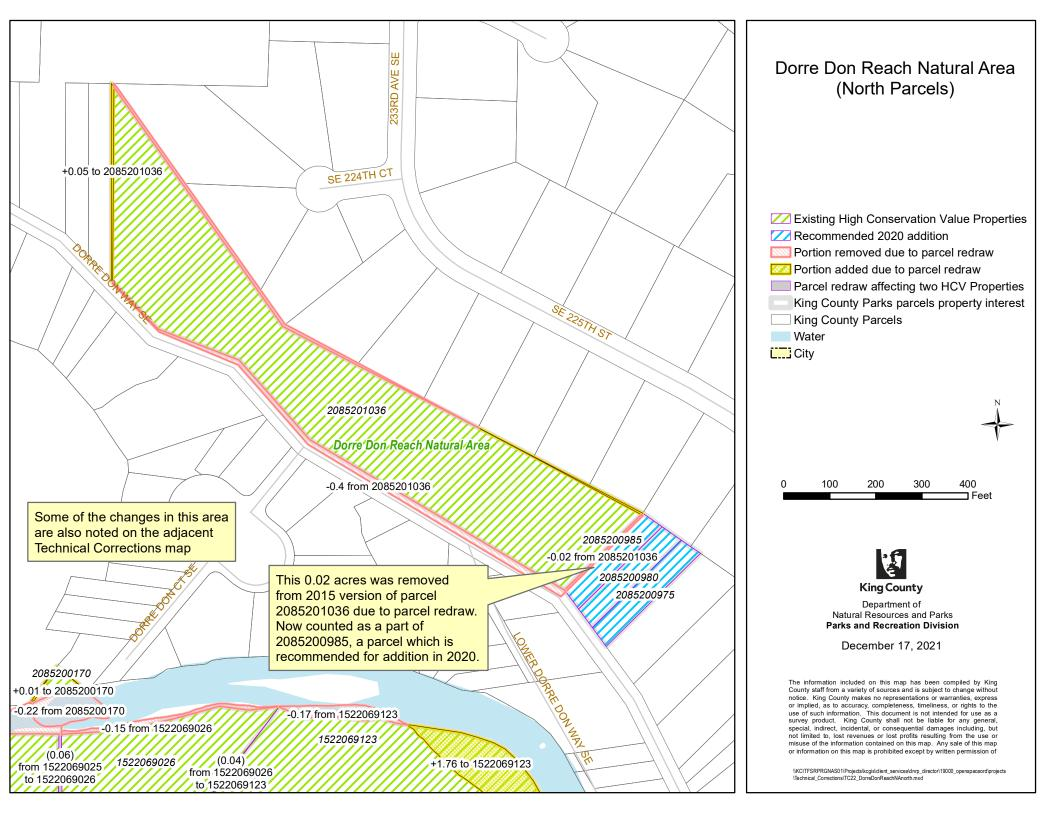


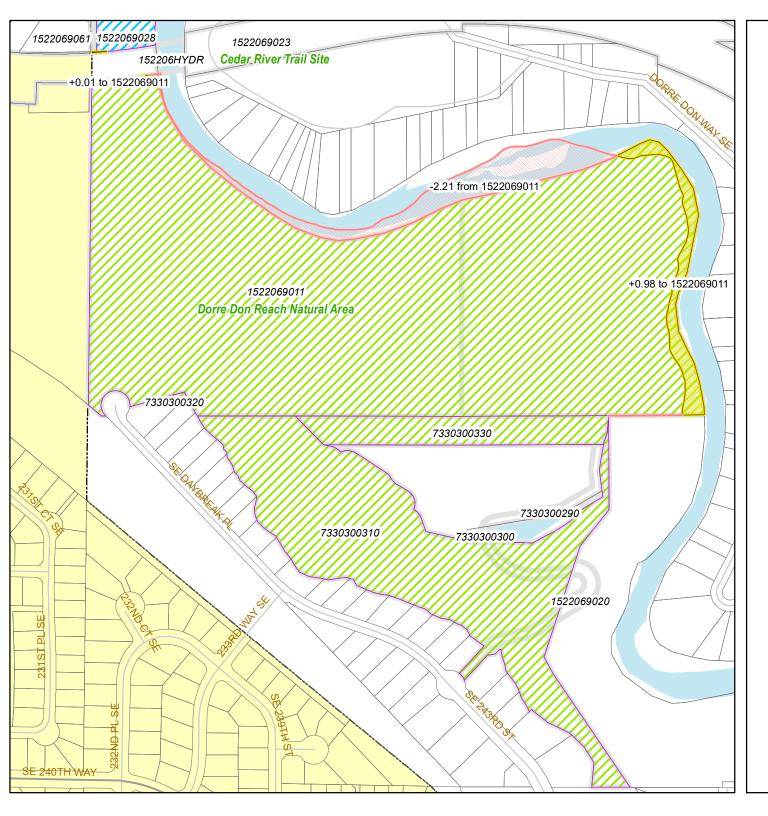
Department of Natural Resources and Parks Parks and Recreation Division

December 17, 2021

The information included on this map has been compiled by King County staff from a variety of sources and is subject to change without notice. King County makes no representations or warranties, express or implied, as to accuracy, completeness, timeliness, or rights to the use of such information. This document is not intended for use as a survey product. King County shall not be liable for any general, special, indirect, incidental, or consequential damages including, but not limited to, lost revenues or lost profits resulting from the use or misuse of the information contained on this map. Any sale of this map or information on this map is prohibited except by written permission of

\KCITFSRPRGNAS01\Projects\kcgis\dient_services\dnrp_director\19000_openspaceord\projects \Technical_Corrections\TC22_DorreDonReachNAeast.mxd





Dorre Don Reach Natural Area (South Parcels)

Existing High Conservation Value Properties

Recommended 2020 addition

Portion removed due to parcel redraw

Portion added due to parcel redraw

Parcel redraw affecting two HCV Properties

King County Parks parcels property interest

King County Parcels

Water

City



0 100 200 300 400 500 Feet

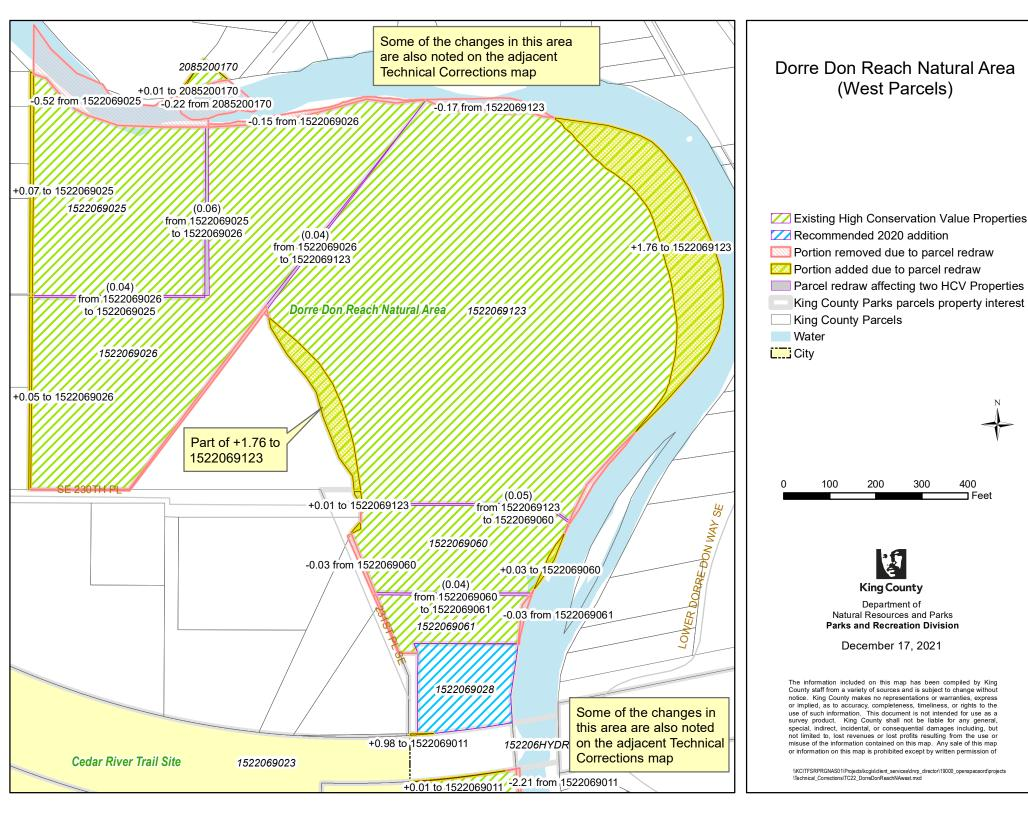


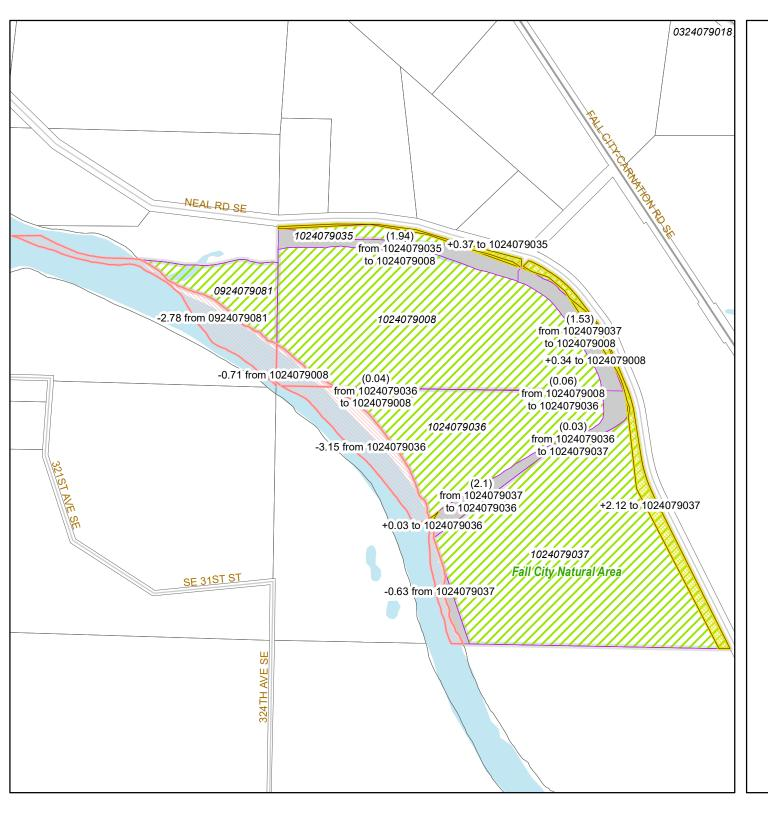
Department of Natural Resources and Parks Parks and Recreation Division

December 17, 2021

The information included on this map has been compiled by King County staff from a variety of sources and is subject to change without notice. King County makes no representations or warranties, express or implied, as to accuracy, completeness, timeliness, or rights to the use of such information. This document is not intended for use as a survey product. King County shall not be liable for any general, special, indirect, incidental, or consequential damages including, but not limited to, lost revenues or lost profits resulting from the use or misuse of the information contained on this map. Any sale of this map or information on this map is prohibited except by written permission of

\KCITFSRPRGNAS01\Projects\kcgis\client_services\drup_director\19000_openspaceord\projects \Technical_Corrections\TC22_DorreDonReachNAsouth.mxd





Fall City Natural Area

ZZ Existing High Conservation Value Properties Recommended 2020 addition

Portion removed due to parcel redraw

Portion added due to parcel redraw

Parcel redraw affecting two HCV Properties

King County Parks parcels property interest

King County Parcels

Water

City







Department of Natural Resources and Parks Parks and Recreation Division

December 17, 2021

The information included on this map has been compiled by King County staff from a variety of sources and is subject to change without notice. King County makes no representations or warranties, express or implied, as to accuracy, completeness, timeliness, or rights to the use of such information. This document is not intended for use as a survey product. King County shall not be liable for any general, special, indirect, incidental, or consequential damages including, but not limited to, lost revenues or lost profits resulting from the use or misuse of the information contained on this map. Any sale of this map or information on this map is prohibited except by written permission of

\KCITFSRPRGNAS01\Projects\kcgis\dient_services\dnrp_director\19000_openspaceord\projects \Technical_Corrections\TC22_FallCityNA.mxd



Grand Ridge Park (Grand Ridge Drive)

- **Z** Existing High Conservation Value Properties
- Recommended 2020 addition
- Portion removed due to parcel redraw
- Portion added due to parcel redraw
 - Parcel redraw affecting two HCV Properties
- King County Parks parcels property interest
- ☐ King County Parcels
- Water
- City



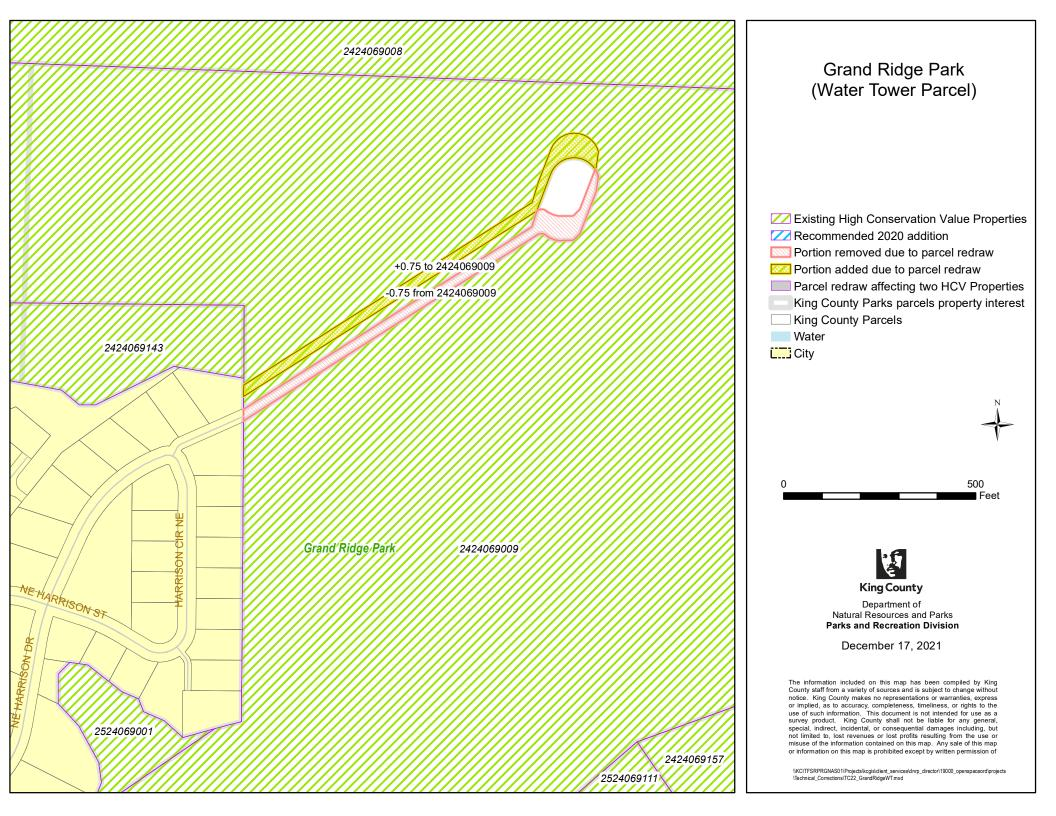


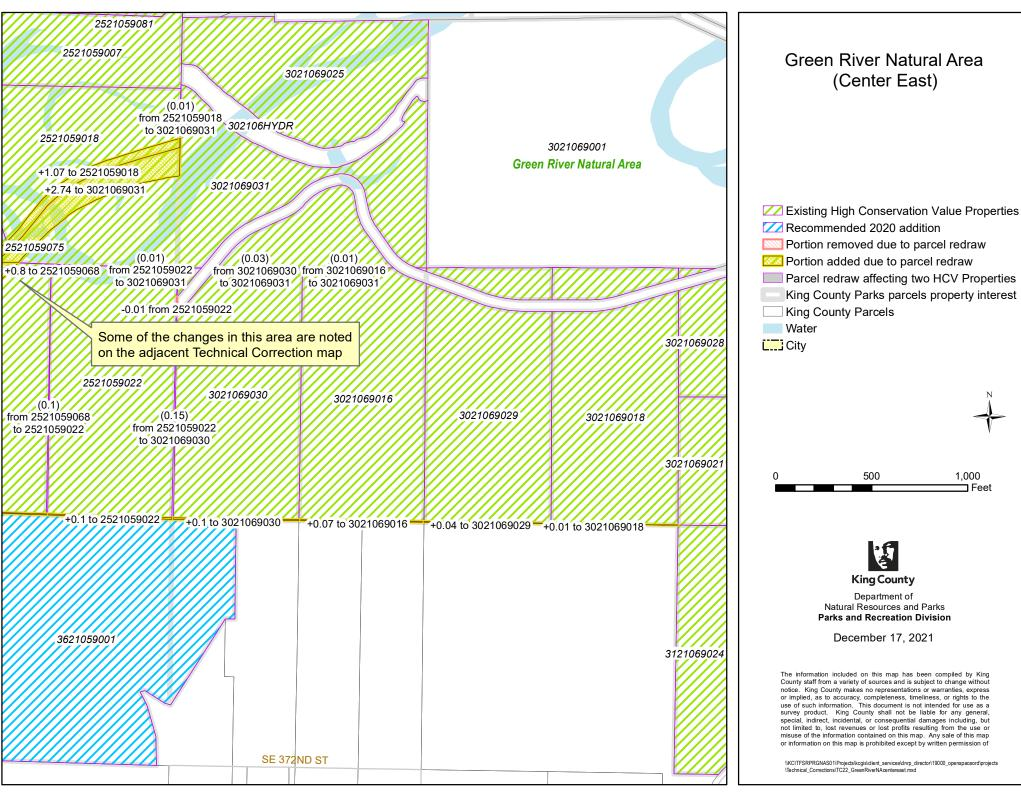


Department of Natural Resources and Parks Parks and Recreation Division

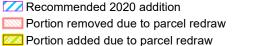
December 17, 2021

The information included on this map has been compiled by King County staff from a variety of sources and is subject to change without notice. King County makes no representations or warranties, express or implied, as to accuracy, completeness, timeliness, or rights to the use of such information. This document is not intended for use as a survey product. King County shall not be liable for any general, special, indirect, incidental, or consequential damages including, but not limited to, lost revenues or lost profits resulting from the use or misuse of the information contained on this map. Any sale of this map or information on this map is prohibited except by written permission of



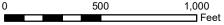


Green River Natural Area (Center East)



- Parcel redraw affecting two HCV Properties
- King County Parks parcels property interest
- King County Parcels





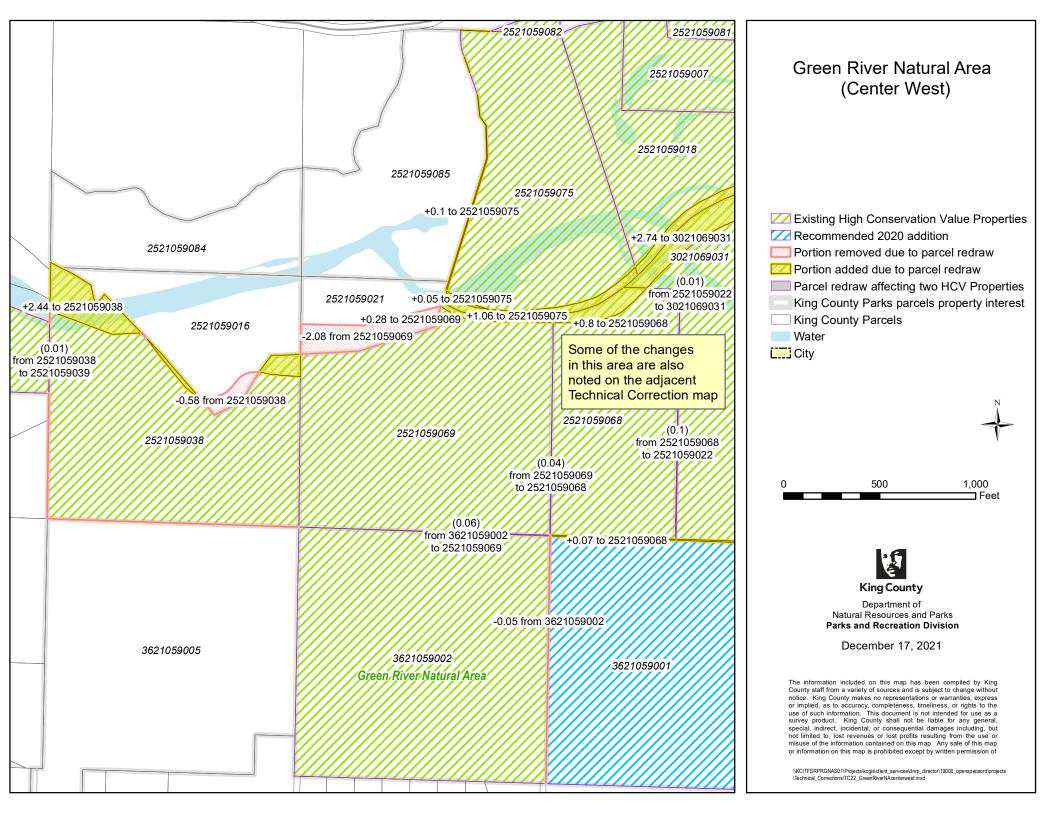


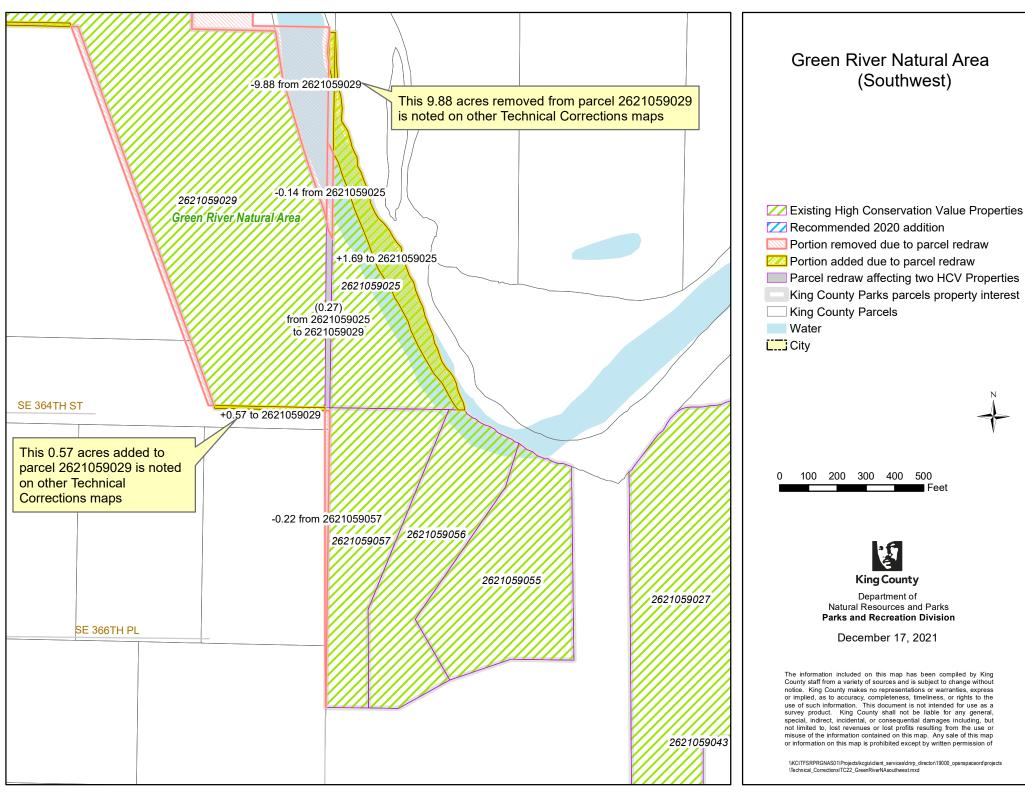
Department of Natural Resources and Parks Parks and Recreation Division

December 17, 2021

The information included on this map has been compiled by King County staff from a variety of sources and is subject to change without notice. King County makes no representations or warranties, express or implied, as to accuracy, completeness, timeliness, or rights to the use of such information. This document is not intended for use as a survey product. King County shall not be liable for any general, special, indirect, incidental, or consequential damages including, but not limited to, lost revenues or lost profits resulting from the use or misuse of the information contained on this map. Any sale of this map or information on this map is prohibited except by written permission of

 $\verb|\| KCITFSRPRGNAS01| Projects | kcgis | client_services | dnrp_director | 19000_open space ord | projects | lient_services | dnrp_director | 19000_open space ord | projects | lient_services | lient_services$ \Technical_Corrections\TC22_GreenRiverNAcentereast.mxd





Green River Natural Area (Southwest)

Recommended 2020 addition Portion removed due to parcel redraw Portion added due to parcel redraw Parcel redraw affecting two HCV Properties King County Parks parcels property interest ☐ King County Parcels



100 200 300 400 500

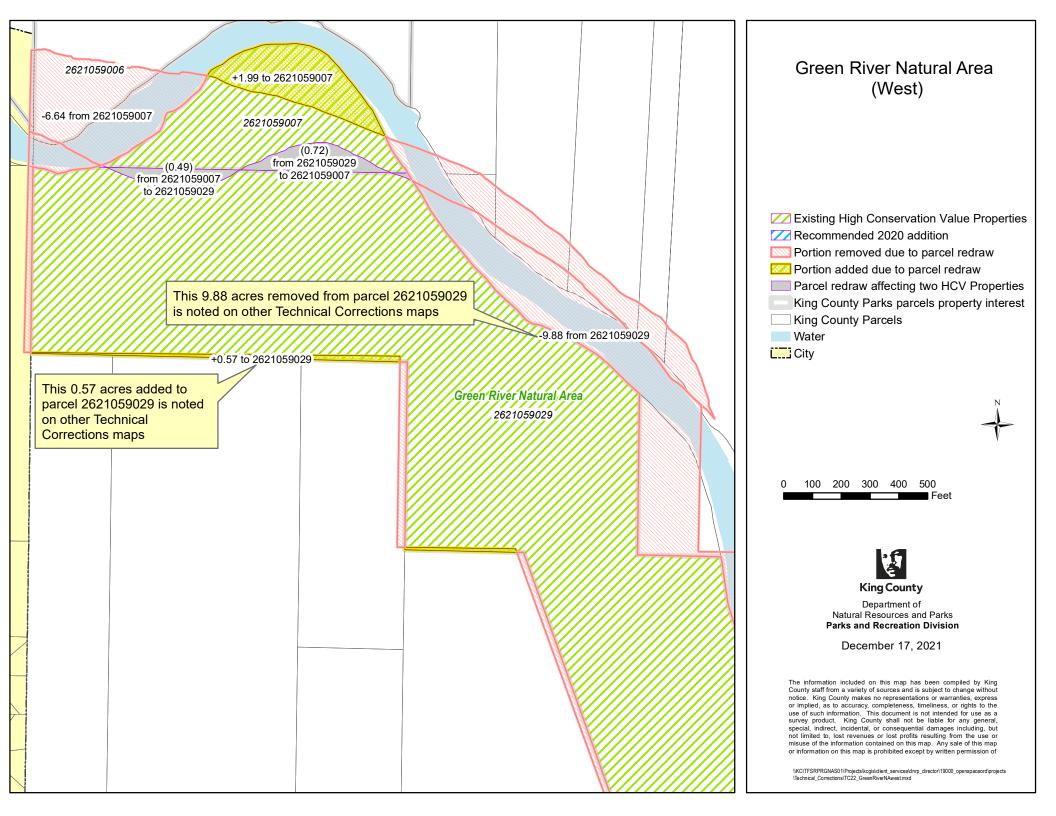


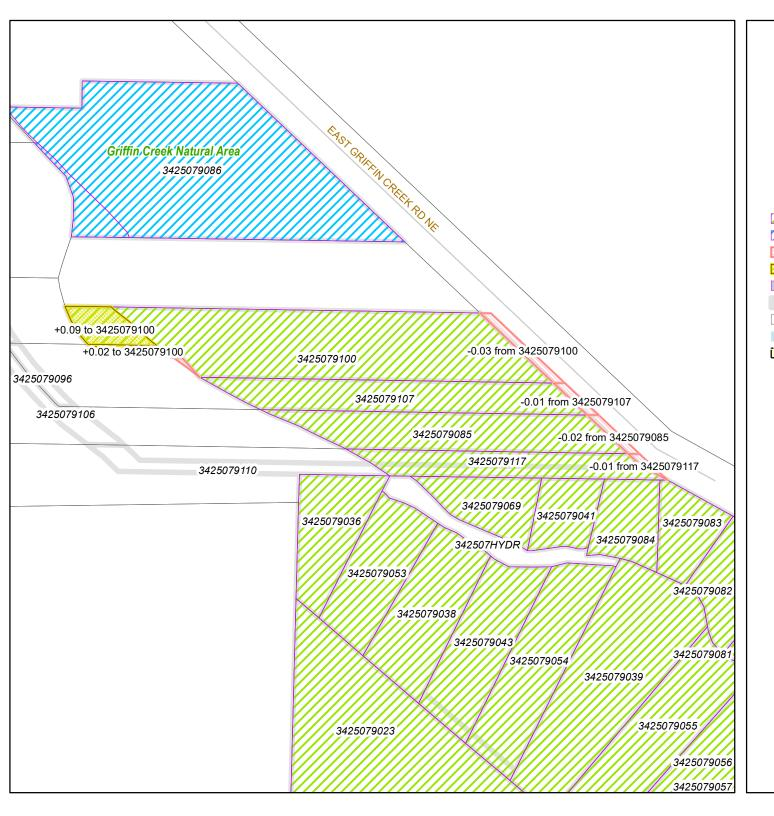
Department of Natural Resources and Parks Parks and Recreation Division

December 17, 2021

The information included on this map has been compiled by King County staff from a variety of sources and is subject to change without notice. King County makes no representations or warranties, express or implied, as to accuracy, completeness, timeliness, or rights to the use of such information. This document is not intended for use as a survey product. King County shall not be liable for any general, special, indirect, incidental, or consequential damages including, but not limited to, lost revenues or lost profits resulting from the use or misuse of the information contained on this map. Any sale of this map or information on this map is prohibited except by written permission of

 $\verb|\| KCITFSRPRGNAS01| Projects | kcgis | client_services | dnrp_director | 19000_open space ord | projects | lient_services | dnrp_director | 19000_open space ord | projects | lient_services | lient_services$ \Technical_Corrections\TC22_GreenRiverNAsouthwest.mxd





Griffin Creek Natural Area (East)

Existing High Conservation Value Properties
Recommended 2020 addition
Portion removed due to parcel redraw
Portion added due to parcel redraw
Parcel redraw affecting two HCV Properties
King County Parks parcels property interest
King County Parcels
Water
City



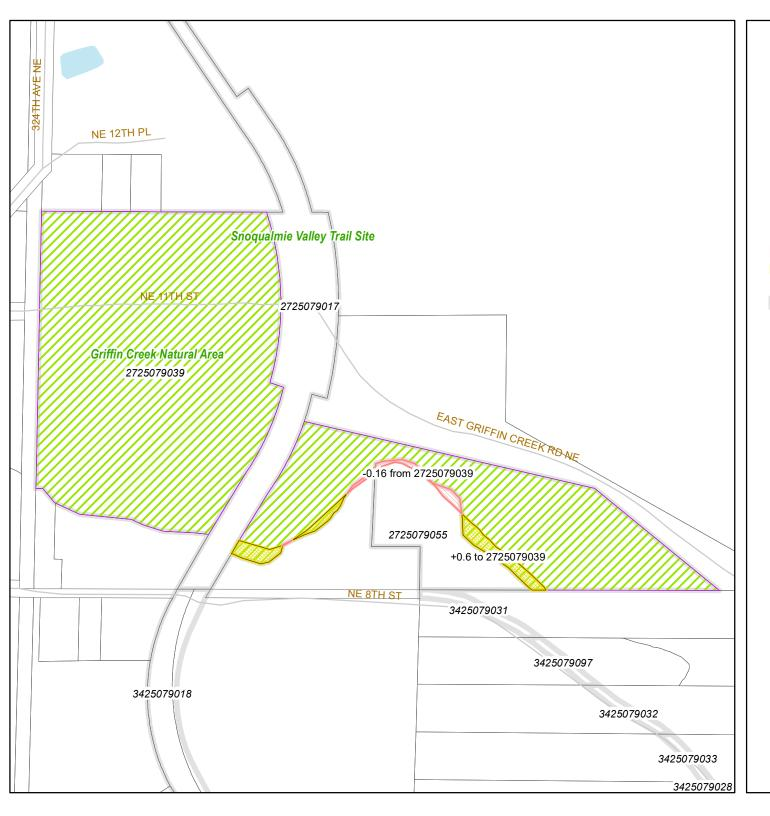
0 300 Fee



Department of Natural Resources and Parks Parks and Recreation Division

December 17, 2021

The information included on this map has been compiled by King County staff from a variety of sources and is subject to change without notice. King County makes no representations or warranties, express or implied, as to accuracy, completeness, timeliness, or rights to the use of such information. This document is not intended for use as a survey product. King County shall not be liable for any general, special, indirect, incidental, or consequential damages including, but not limited to, lost revenues or lost profits resulting from the use or misuse of the information contained on this map. Any sale of this map or information on this map is prohibited except by written permission of



Griffin Creek Natural Area (West)

- **Z** Existing High Conservation Value Properties
- Recommended 2020 addition
- Portion removed due to parcel redraw
- Portion added due to parcel redraw
 - Parcel redraw affecting two HCV Properties
- King County Parks parcels property interest
- ☐ King County Parcels
- Water
- City



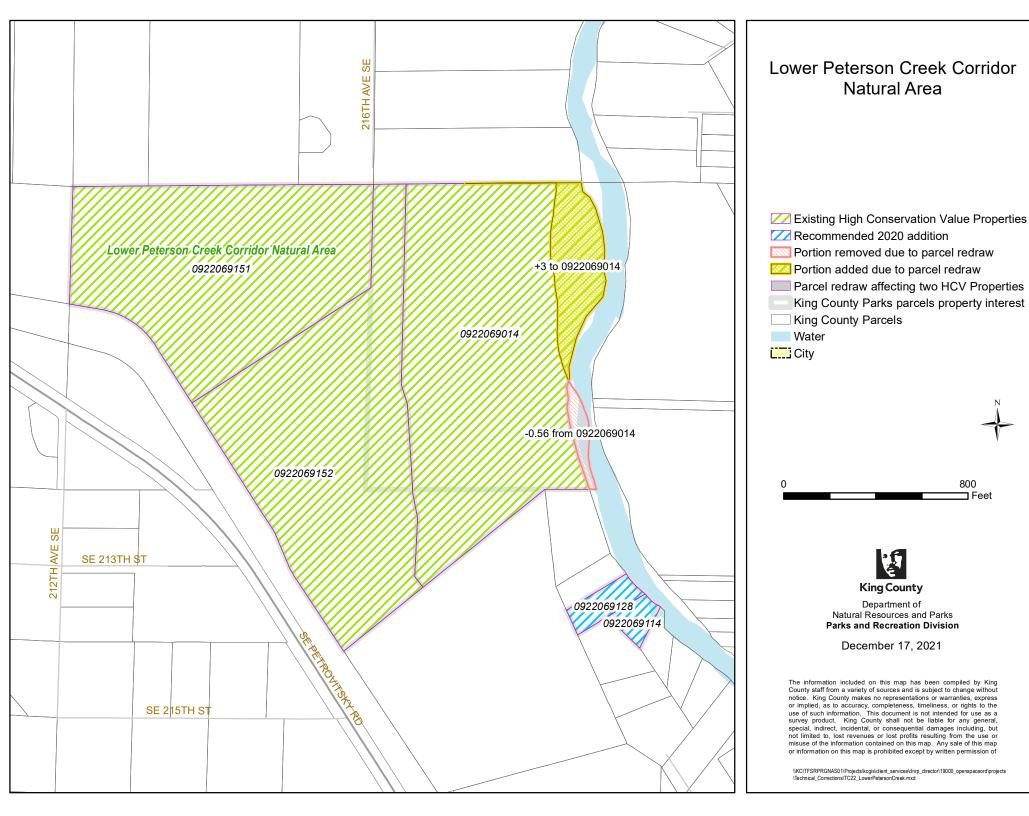


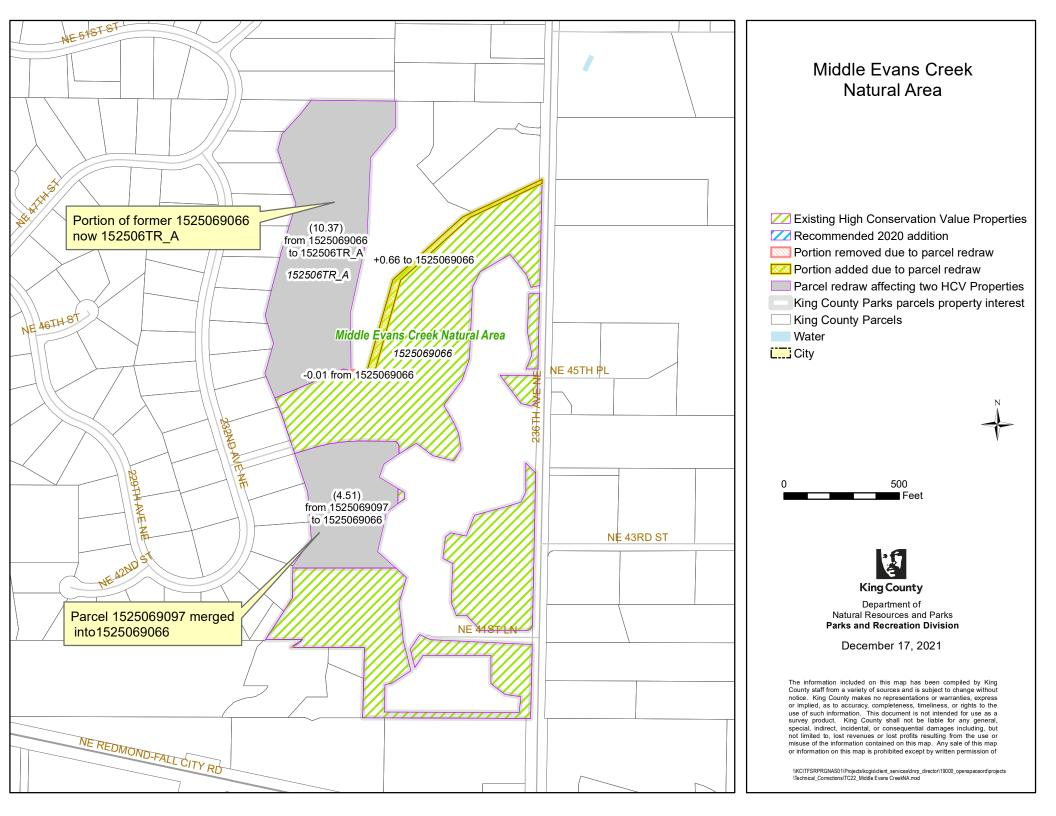


Department of Natural Resources and Parks Parks and Recreation Division

December 17, 2021

The information included on this map has been compiled by King County staff from a variety of sources and is subject to change without notice. King County makes no representations or warranties, express or implied, as to accuracy, completeness, timeliness, or rights to the use of such information. This document is not intended for use as a survey product. King County shall not be liable for any general, special, indirect, incidental, or consequential damages including, but not limited to, lost revenues or lost profits resulting from the use or misuse of the information contained on this map. Any sale of this map or information on this map is prohibited except by written permission of







Middle Fork Snoqualmie Natural Area (East)

Existing High Conservation Value Properties

Recommended 2020 addition

Portion removed due to parcel redraw

Portion added due to parcel redraw

Parcel redraw affecting two HCV Properties

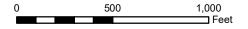
King County Parks parcels property interest

☐ King County Parcels

Water

City





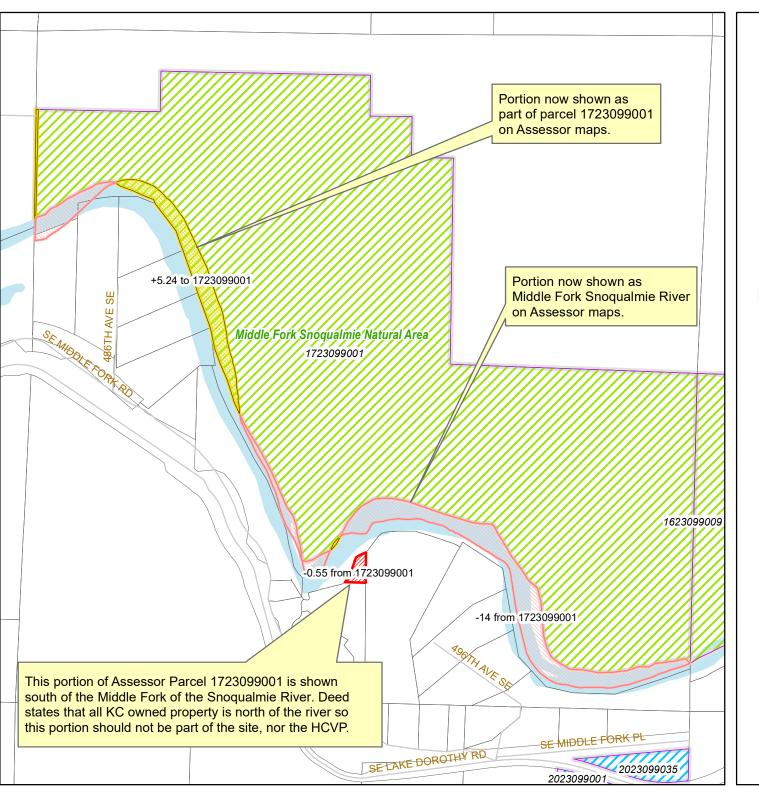


Department of Natural Resources and Parks Parks and Recreation Division

December 17, 2021

The information included on this map has been compiled by King County staff from a variety of sources and is subject to change without notice. King County makes no representations or warranties, express or implied, as to accuracy, completeness, timeliness, or rights to the use of such information. This document is not intended for use as a survey product. King County shall not be liable for any general, special, indirect, incidental, or consequential damages including, but not limited to, lost revenues or lost profits resulting from the use or misuse of the information contained on this map. Any sale of this map or information on this map is prohibited except by written permission of

\KCITFSRPRGNAS01\Projects\kcgis\client_services\drup_director\19000_openspaceord\projects \Technical_Corrections\TC22_MiddleForkSnoqualmieNAeast.mxd



Middle Fork Snoqualmie Natural Area (West)

ZZ Existing High Conservation Value Properties

Recommended 2020 addition

Portion removed due to inventory error

Portion removed due to parcel redraw

Portion added due to parcel redraw

Parcel redraw affecting two HCV Properties

King County Parks parcels property interest

☐ King County Parcels

Water

City



500 1,000 1,500 Feet

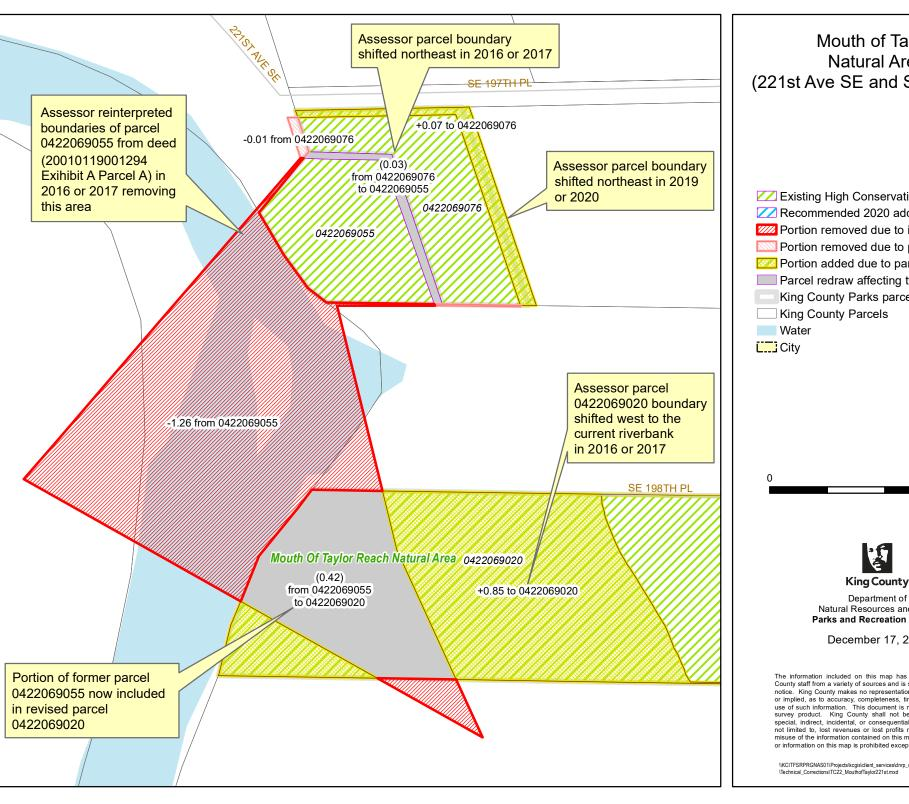


Department of Natural Resources and Parks Parks and Recreation Division

December 17, 2021

The information included on this map has been compiled by King County staff from a variety of sources and is subject to change without notice. King County makes no representations or warranties, express or implied, as to accuracy, completeness, timeliness, or rights to the use of such information. This document is not intended for use as a survey product. King County shall not be liable for any general, special, indirect, incidental, or consequential damages including, but not limited to, lost revenues or lost profits resulting from the use or misuse of the information contained on this map. Any sale of this map or information on this map is prohibited except by written permission of

\KCITFSRPRGNAS01\Projects\kcgis\client_services\drup_director\19000_openspaceord\projects \Technical_Corrections\TC22_MiddleForkSnoqualmieNAwest.mxd



Mouth of Taylor **Natural Area** (221st Ave SE and SE 197th PI)

- Existing High Conservation Value Properties
- Recommended 2020 addition
- Portion removed due to inventory error
- Portion removed due to parcel redraw
- Portion added due to parcel redraw
 - Parcel redraw affecting two HCV Properties
 - King County Parks parcels property interest





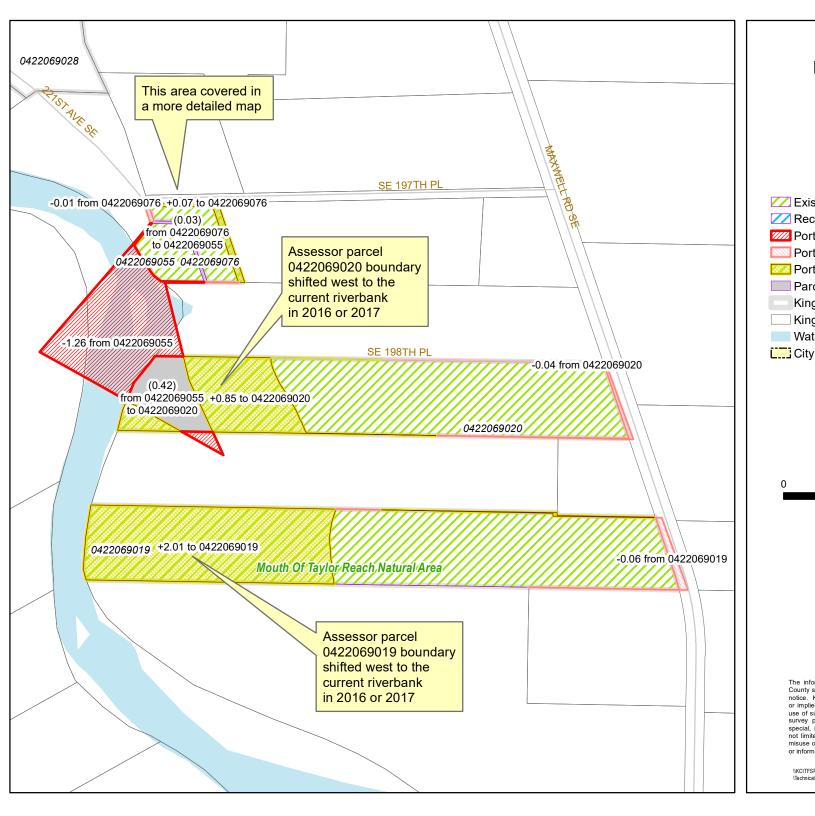


Natural Resources and Parks Parks and Recreation Division

December 17, 2021

The information included on this map has been compiled by King County staff from a variety of sources and is subject to change without notice. King County makes no representations or warranties, express or implied, as to accuracy, completeness, timeliness, or rights to the use of such information. This document is not intended for use as a survey product. King County shall not be liable for any general, special, indirect, incidental, or consequential damages including, but not limited to, lost revenues or lost profits resulting from the use or misuse of the information contained on this map. Any sale of this map or information on this map is prohibited except by written permission of

\KCITFSRPRGNAS01\Projects\kcgis\client_services\dnrp_director\19000_openspaceord\projects \Technical_Corrections\TC22_MouthofTaylor221st.mxd



Mouth of Taylor Natural Area (North)

Existing High Conservation Value Properties
 Recommended 2020 addition
 Portion removed due to inventory error
 Portion removed due to parcel redraw
 Portion added due to parcel redraw
 Parcel redraw affecting two HCV Properties
 King County Parks parcels property interest
 King County Parcels
 Water





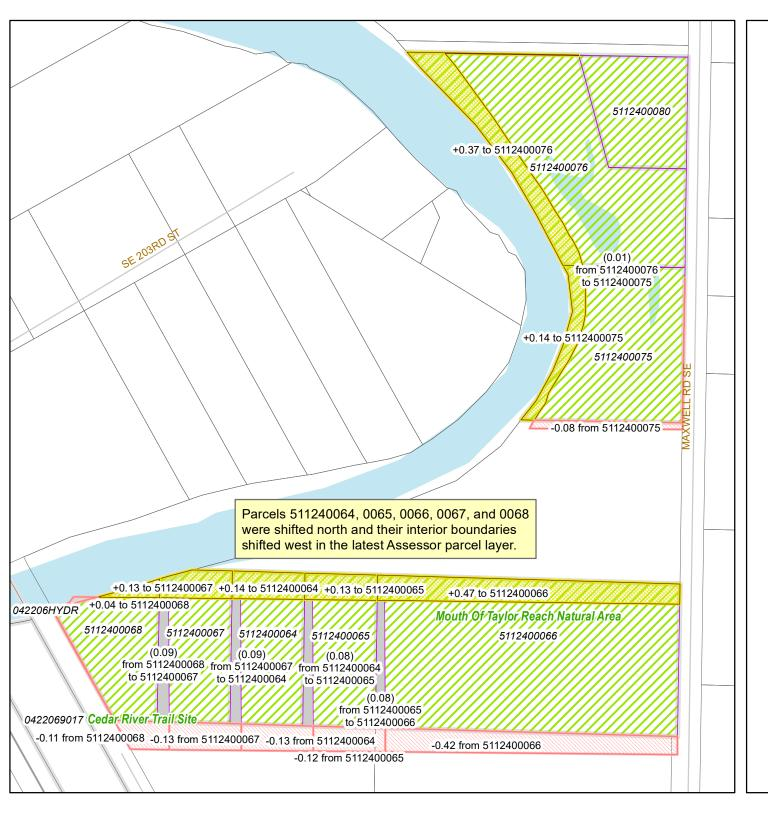


Department of Natural Resources and Parks Parks and Recreation Division

December 17, 2021

The information included on this map has been compiled by King County staff from a variety of sources and is subject to change without notice. King County makes no representations or warranties, express or implied, as to accuracy, completeness, timeliness, or rights to the use of such information. This document is not intended for use as a survey product. King County shall not be liable for any general, special, indirect, incidental, or consequential damages including, but not limited to, lost revenues or lost profits resulting from the use or misuse of the information contained on this map. Any sale of this map or information on this map is prohibited except by written permission of

\\KCITFSRPRGNAS01\Projects\\cgis\\client_services\\dnrp_director\19000_openspaceord\projects \\Technical_Corrections\\TC22_MouthofTaylorNorth.mxd



Mouth of Taylor Natural Area (South)

Existing High Conservation Value Properties
Recommended 2020 addition
Portion removed due to parcel redraw
Portion added due to parcel redraw
Parcel redraw affecting two HCV Properties
King County Parks parcels property interest
King County Parcels
Water
City



Department of Natural Resources and Parks Parks and Recreation Division

December 17, 2021

The information included on this map has been compiled by King County staff from a variety of sources and is subject to change without notice. King County makes no representations or warranties, express or implied, as to accuracy, completeness, timeliness, or rights to the use of such information. This document is not intended for use as a survey product. King County shall not be liable for any general, special, indirect, incidental, or consequential damages including, but not limited to, lost revenues or lost profits resulting from the use or misuse of the information contained on this map. Any sale of this map or information on this map is prohibited except by written permission of

\KCITFSRPRGNAS01\Projects\kcgis\client_services\dnrp_director\19000_openspaceord\projects \Technical_Corrections\TC22_MouthofTaylorSouth.mxd



Patterson Creek Natural Area

Existing High Conservation Value Properties

Recommended 2020 addition

Portion removed due to parcel redraw

Portion added due to parcel redraw

Parcel redraw affecting two HCV Properties

King County Parks parcels property interest

☐ King County Parcels

Water

City





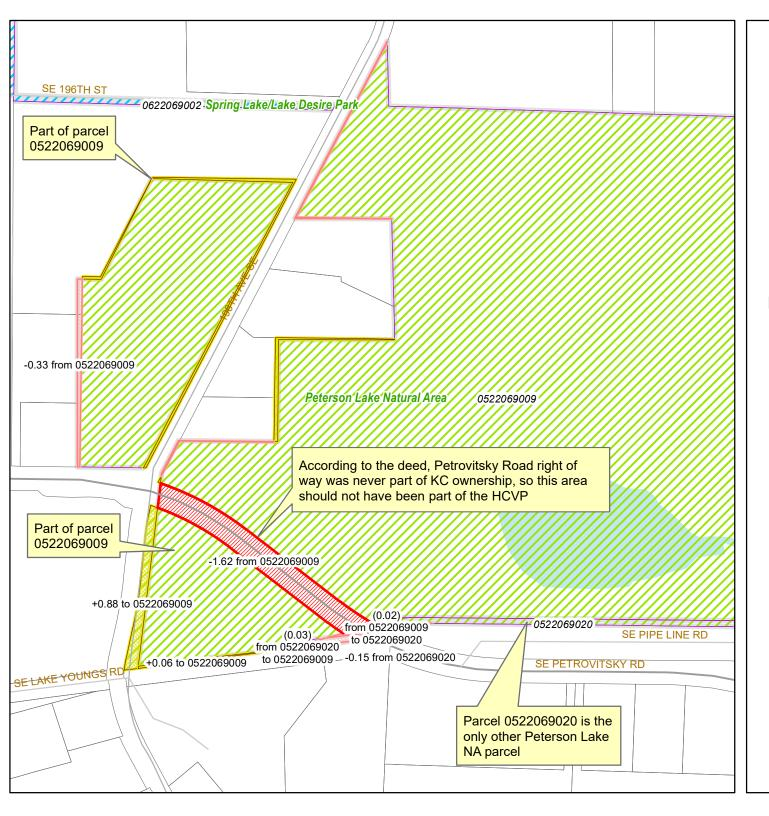


Department of Natural Resources and Parks Parks and Recreation Division

December 17, 2021

The information included on this map has been compiled by King County staff from a variety of sources and is subject to change without notice. King County makes no representations or warranties, express or implied, as to accuracy, completeness, timeliness, or rights to the use of such information. This document is not intended for use as a survey product. King County shall not be liable for any general, special, indirect, incidental, or consequential damages including, but not limited to, lost revenues or lost profits resulting from the use or misuse of the information contained on this map. Any sale of this map or information on this map is prohibited except by written permission of

\KCITFSRPRGNAS01\Projects\kcgis\dient_services\drup_director\19000_openspaceord\projects \Technical_Corrections\TC22_Patterson CreekNA.mxd



Peterson Lake Natural Area

Existing High Conservation Value Properties

Recommended 2020 addition

Portion removed due to inventory error

Portion removed due to parcel redraw

Portion added due to parcel redraw

Parcel redraw affecting two HCV Properties

King County Parks parcels property interest

☐ King County Parcels

Water

City







Department of Natural Resources and Parks Parks and Recreation Division

December 17, 2021

The information included on this map has been compiled by King County staff from a variety of sources and is subject to change without notice. King County makes no representations or warranties, express or implied, as to accuracy, completeness, timeliness, or rights to the use of such information. This document is not intended for use as a survey product. King County shall not be liable for any general, special, indirect, incidental, or consequential damages including, but not limited to, lost revenues or lost profits resulting from the use or misuse of the information contained on this map. Any sale of this map or information on this map is prohibited except by written permission of



Rock Creek Natural Area

Existing High Conservation Value Properties

Recommended 2020 addition

Portion removed due to parcel redraw

Portion added due to parcel redraw

Parcel redraw affecting two HCV Properties

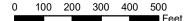
King County Parks parcels property interest

☐ King County Parcels

Water

City





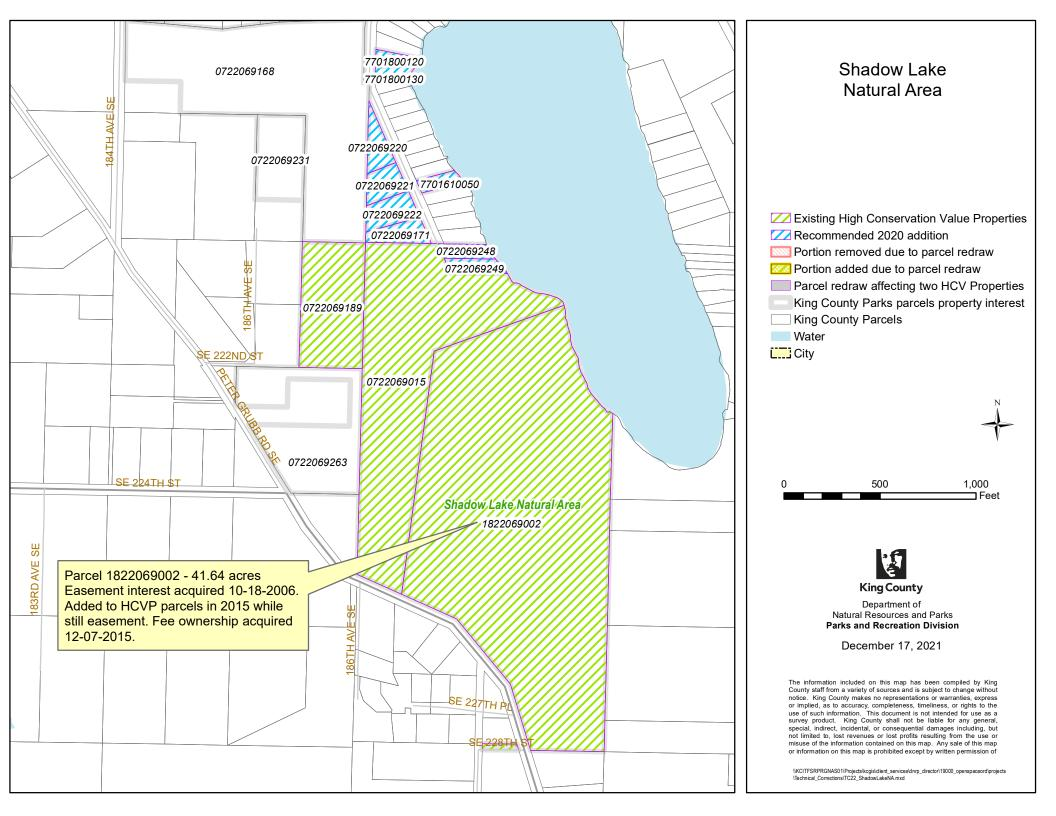


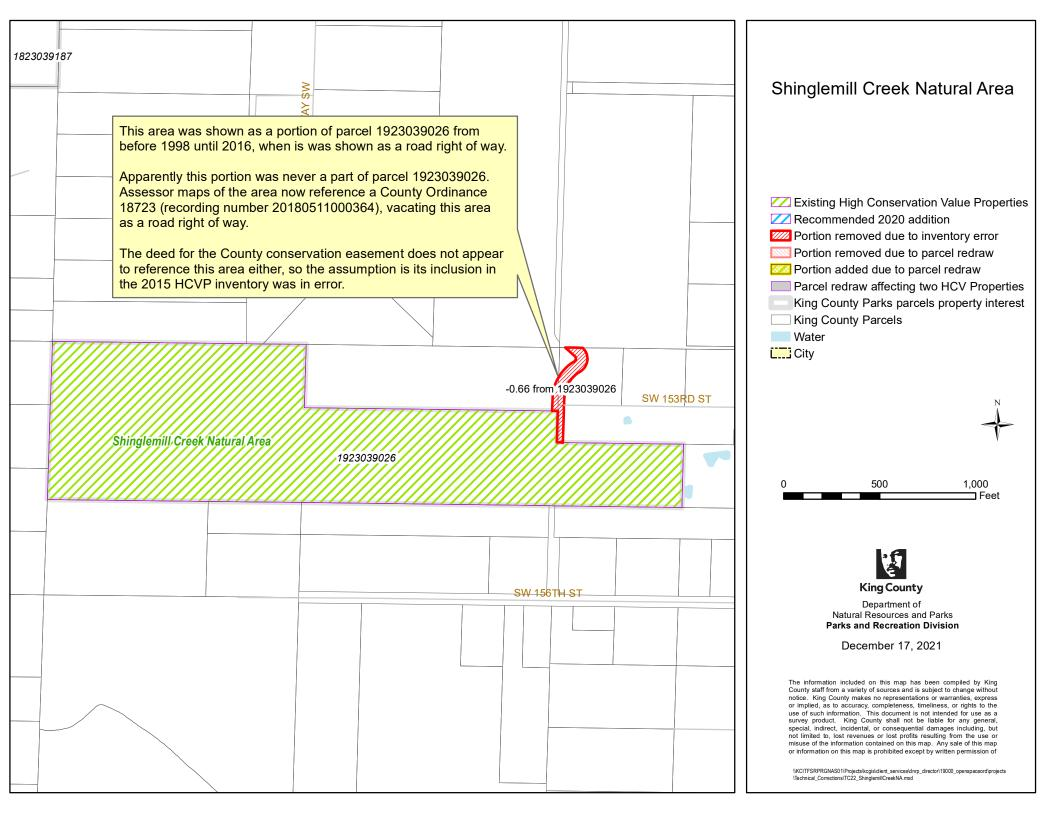
Department of Natural Resources and Parks Parks and Recreation Division

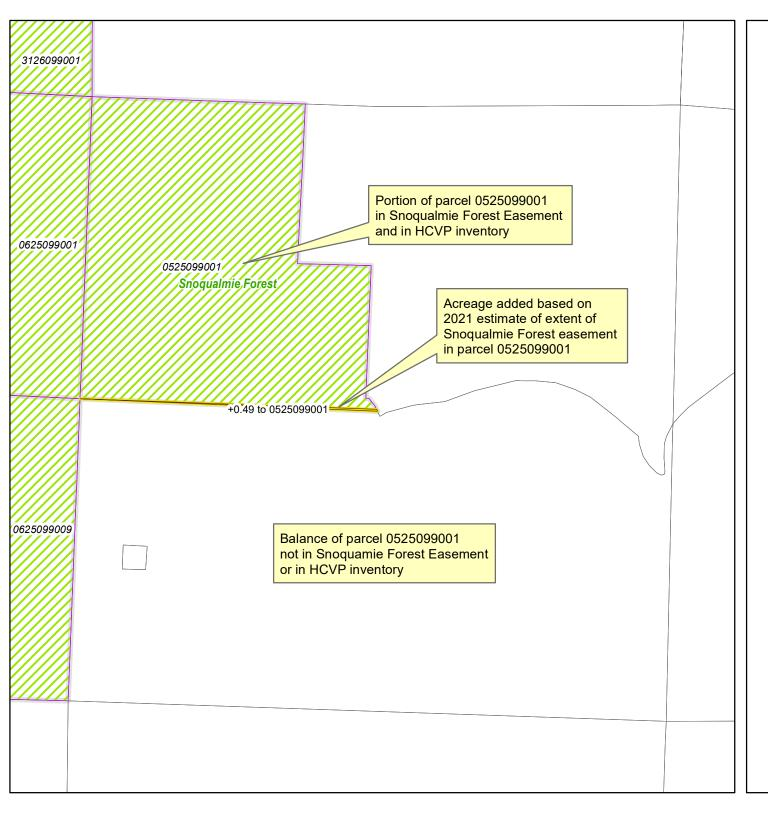
December 17, 2021

The information included on this map has been compiled by King County staff from a variety of sources and is subject to change without notice. King County makes no representations or warranties, express or implied, as to accuracy, completeness, timeliness, or rights to the use of such information. This document is not intended for use as a survey product. King County shall not be liable for any general, special, indirect, incidental, or consequential damages including, but not limited to, lost revenues or lost profits resulting from the use or misuse of the information contained on this map. Any sale of this map or information on this map is prohibited except by written permission of

\KCITFSRPRGNAS01\Projects\kcgis\client_services\dnrp_director\19000_openspaceord\projects \Technical_Corrections\TC22_RockCreekNA.mxd







Snoqualmie Forest (Section 5-25-9)

ZZ Existing High Conservation Value Properties

Recommended 2020 addition

Portion removed due to parcel redraw

Portion added due to parcel redraw

Parcel redraw affecting two HCV Properties

King County Parks parcels property interest

King County Parcels

Water

City





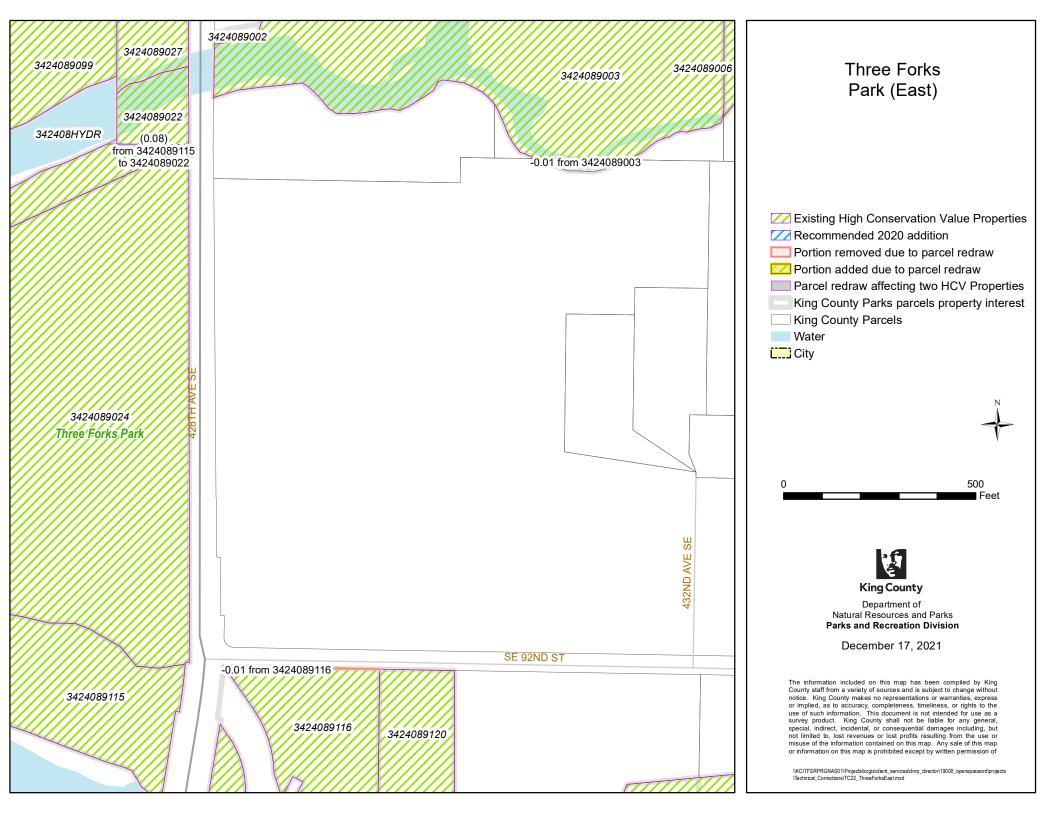


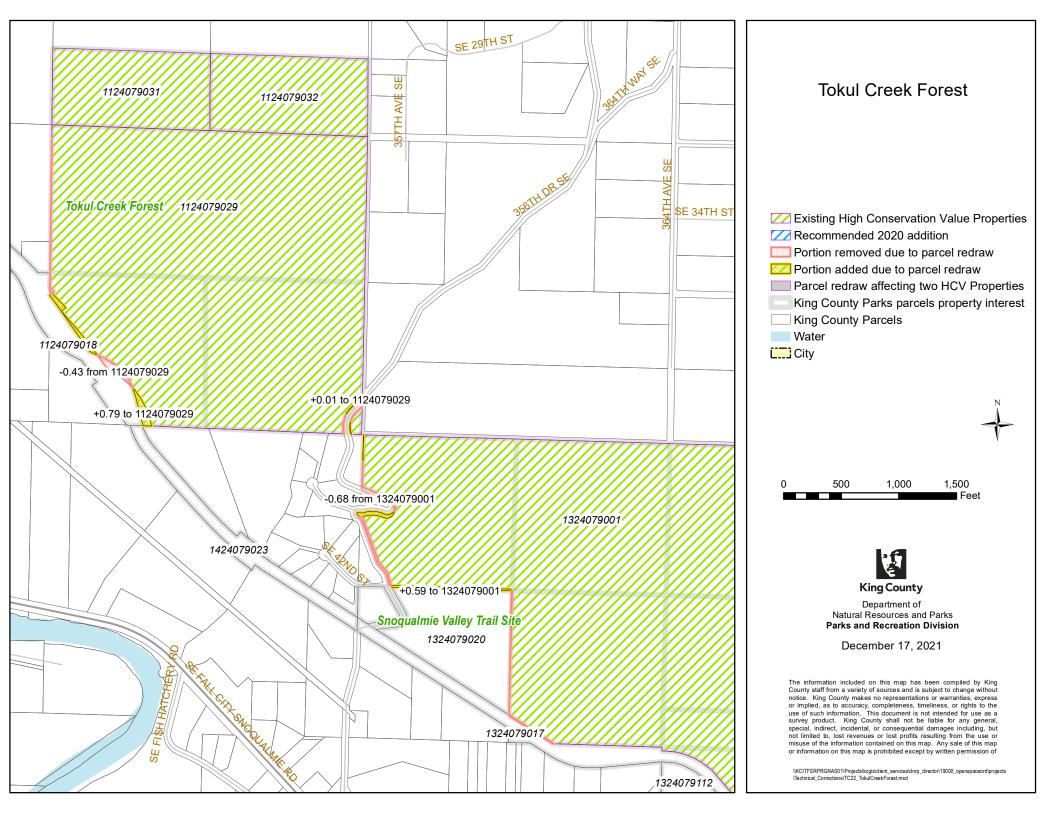
Department of Natural Resources and Parks Parks and Recreation Division

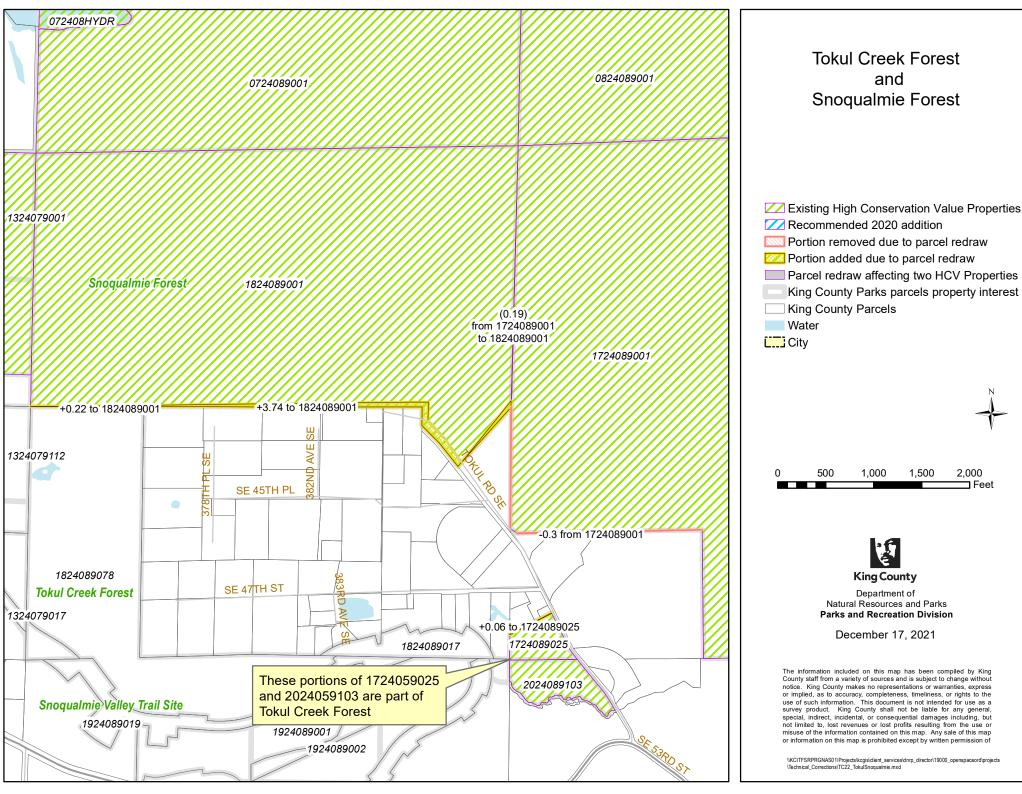
December 17, 2021

The information included on this map has been compiled by King County staff from a variety of sources and is subject to change without notice. King County makes no representations or warranties, express or implied, as to accuracy, completeness, timeliness, or rights to the use of such information. This document is not intended for use as a survey product. King County shall not be liable for any general, special, indirect, incidental, or consequential damages including, but not limited to, lost revenues or lost profits resulting from the use or misuse of the information contained on this map. Any sale of this map or information on this map is prohibited except by written permission of

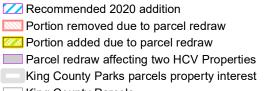
\KCITFSRPRGNAS01\Projects\kcgis\client_services\dnrp_director\19000_openspaceord\projects \Technical_Corrections\TC22_SnoqualmieForest_Section052509.mxd



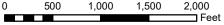




Tokul Creek Forest and **Snoqualmie Forest**









Natural Resources and Parks Parks and Recreation Division

December 17, 2021

The information included on this map has been compiled by King County staff from a variety of sources and is subject to change without notice. King County makes no representations or warranties, express or implied, as to accuracy, completeness, timeliness, or rights to the use of such information. This document is not intended for use as a survey product. King County shall not be liable for any general, special, indirect, incidental, or consequential damages including, but not limited to, lost revenues or lost profits resulting from the use or misuse of the information contained on this map. Any sale of this map or information on this map is prohibited except by written permission of

 $\verb|\| KCITFSRPRGNAS01| Projects | kcgis | client_services | dnrp_director | 19000_open space ord | projects | lient_services | dnrp_director | 19000_open space ord | projects | lient_services | lient_services$ \Technical_Corrections\TC22_TokulSnoqualmie.mxd