# 2021-2022 Flood Season Recap

King County Flood Control District Executive Committee April 20, 2022

Steve Bleifuhs, Manager

Department of Natural Resources and Parks Water and Land Resources Division River and Floodplain Management Section

Service provider to the King County Flood Control District





### 2021-2022 Flood Season

- Flood Warning Center opened for 8 floods
- 204.5 hours of total operation
- Flood Patrol operated during 7 FWC openings
- No Phase 4 (Major Flooding) occurrences during the flood season

River/Creek	Phase 2 Occurrences (Minor Flooding)	Phase 3 Occurrences (Moderate Flooding)
SF Skykomish	4	
Snoqualmie	8	5
Tolt	7	4
Issaquah	2	
Cedar	1	
Green	2	1
White	5	



Reinig Bridge, Snoqualmie River

## February 28 - March 2, 2022 Flood Event



Data requested from USGS/NWRFC: 3/1

08:25 AM

Refresh scheduled for: 3/1 07:26 AM



## **Community Engagement**

	2020-2021 Season October 1 – March 31	2021-2022 Season October 1 – March 31	% change	
FWC Openings	5	8	60%	
Calls to FWC	1,059	2,186	106%	
FloodApp Pageviews	49,755	100,910	103%	
Website Pageviews	85,649	191,797	124%	

**#1** pageviews

October 1, 2021 – March 31, 2022

44,784

Services » Environment » Water and land services » Flood services » Flood warnings and alerts

#### Snoqualmie River Flooding Information

USGS gage data, map, alert phases, and recent high flows

- List of rivers
- » Snoqualmie River Basin Weather Stations
- » King County Flood Alerts

Flood Warning Mobile App

Try our award-winning app for Android & iOS

New: Click on a gage name for graph and additional data.

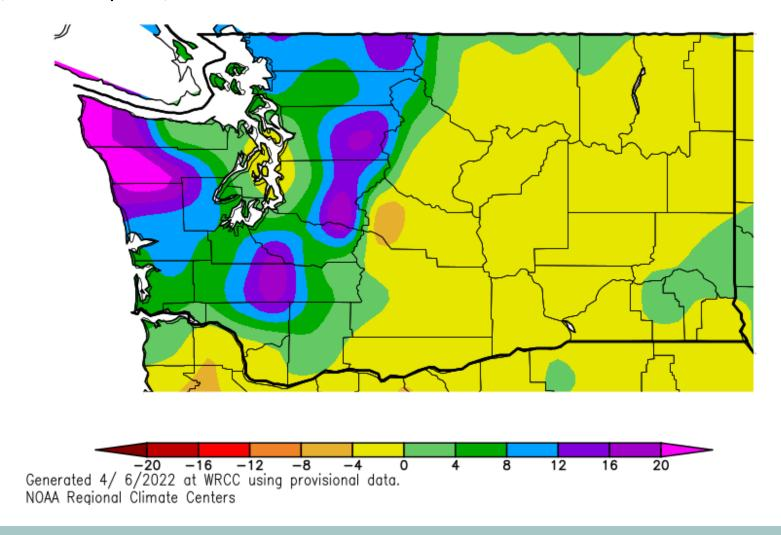
USGS Gage Name	Time, Date	Stage (feet)	Flow (cfs)	Flow Change (cfs/hr)
North Fork Snoqualmie River	11:15 AM, 4/12/2022	3.11	337	0
Middle Fork Snoqualmie River	11:15 AM, 4/12/2022	2.95	840	-16
South Fork Snoqualmie River	11:15 AM, 4/12/2022	11.21	241 1,418 2,140	0 -16 0
Sum of Snoqualmie River Forks	11:15 AM, 4/12/2022	n/a		
Snoqualmie River near Snoqualmie	11:30 AM, 4/12/2022	5.35		
Snoqualmie River near Carnation	11:15 AM, 4/12/2022	47.35	3,100	0
Snoqualmie River at Duvall	11:30 AM, 4/12/2022	23.48	n/a	-0.02 (stage, in feet)

\* Gage data currently unavailable.

\*\* Sum currently unavailable.

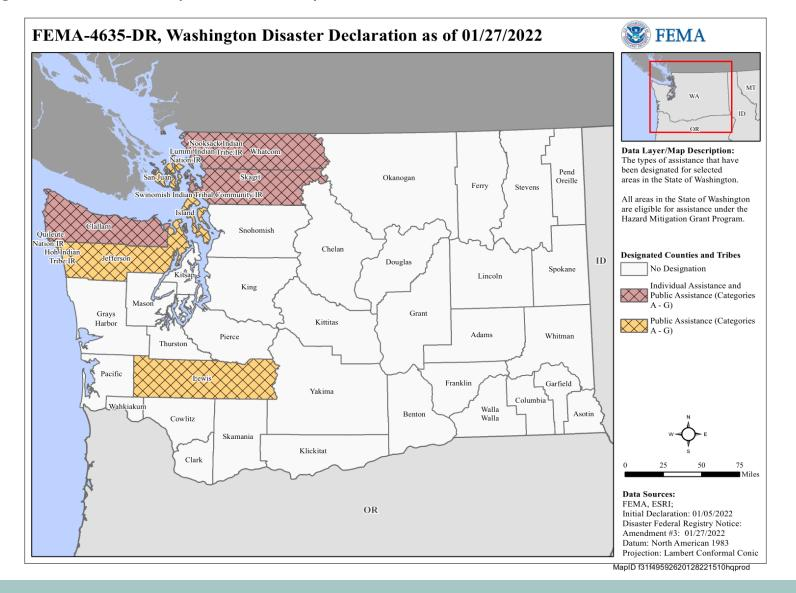
## Precipitation Departure from Average (in.)

October 6, 2021 – April 5, 2022



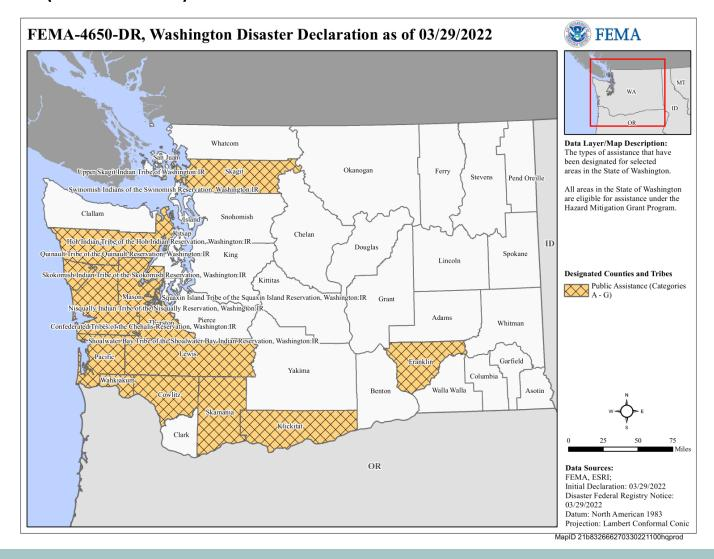
#### **Washington Flooding and Mudslides (DR-4635-WA)**

Incident Period: November 13, 2021 - November 15, 2021



# Washington Severe Winter Storms, Straight-line Winds, Flooding, Landslides, and Mudslides (DR-4650-WA)


Incident Period: January 1, 2022 - January 15, 2022



# **Annual and Post Flood Season Facility Inspections Underway**

- All facilities inspected on a minimum two-year cycle
- March 2022, 89 inspections were conducted on the Cedar, Green, Tolt, Raging, lower Snoqualmie, and the North, Middle, and South Forks of the Snoqualmie River
- 178 facilities remaining facilities to be inspected in 2022





**Steve Bleifuhs**, Manager River and Floodplain Management Section

Steve.Bleifuhs@kingcounty.gov 206-477-4726

kingcounty.gov/rivers

Be prepared!
Visit kingcounty.gov/PrepareForFlooding



